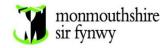
Public Document Pack



Neuadd y Cyngor Y Rhadyr Brynbuga NP15 1GA County Hall Rhadyr Usk NP15 1GA

Monday, 25 January 2016

Notice of meeting:

Planning Committee

Tuesday, 2nd February, 2016 at 2.00 pm, Council Chamber, County Hall, The Rhadyr, Usk, NP15 1GA

AGENDA

Item No	Item	Pages
1.	Apologies for Absence.	
2.	Declarations of Interest.	
3.	To confirm for accuracy the minutes of the previous meeting.	1 - 6
4.	Monmouthshire Local Development Plan Affordable Housing Supplementary Planning Grant.	7 - 146
5.	Monmouthshire Local Development Plan: Community Infrastructure Levy.	147 - 322
6.	To consider the following Planning application reports from the Chief Officer - Enterprise (copies attached):	
6.1.	DC/2013/00601 - The development of four detached dwellings on an infill site within the settlement boundary of Undy/Magor; The Elms, Church Road, Undy.	323 - 328
6.2.	DC/2015/01019 - Full planning permission for the proposed erection of a single dwelling; The Mount, Parc Road, Coed-Y-Paen, Monmouthshire, NP4 0SY.	329 - 346
6.3.	DC/2015/01174 - Construction of 12 retirement apartments (C3 use), 5 supported living apartments (C2 use) and associated works; Old Hereford Road Abergavenny.	347 - 354

7.	FOR INFORMATION - The Planning Inspectorate - Appeals Decisions Received:	
7.1.	Steel Barn, Cwmdowlais Farm, Llanbadoc.	355 - 358
7.2.	Cwm Newydd, Rockfield, Monmouth.	359 - 362
7.3.	Appeals received from 18th December 2015 to 21st January 2016.	363 - 364

Paul Matthews

Chief Executive

MONMOUTHSHIRE COUNTY COUNCIL CYNGOR SIR FYNWY

THE CONSTITUTION OF THE PLANNING COMMITTEE IS AS FOLLOWS:

County Councillors:

- R. Edwards
- P. Clarke
- D. Blakebrough
- D. Dovey
- D. Edwards
- D. Evans
- R. Harris
- B. Hayward
- J. Higginson
- P. Murphy M. Powell
- B. Strong
- F. Taylor
- P. Watts
- A. Webb
- A. Wintle

Public Information

Any person wishing to speak at Planning Committee must do so by registering with Democratic Services by no later than 12 noon the day before the meeting. Details regarding public speaking can be found within this agenda or is available here Public Speaking Protocol

Access to paper copies of agendas and reports

A copy of this agenda and relevant reports can be made available to members of the public attending a meeting by requesting a copy from Democratic Services on 01633 644219. Please note that we must receive 24 hours notice prior to the meeting in order to provide you with a hard copy of this agenda.

Watch this meeting online

This meeting can be viewed online either live or following the meeting by visiting <u>www.monmouthshire.gov.uk</u> or by visiting our Youtube page by searching MonmouthshireCC.

Welsh Language

The Council welcomes contributions from members of the public through the medium of Welsh or English. We respectfully ask that you provide us with adequate notice to accommodate your needs.

Aims and Values of Monmouthshire County Council

Sustainable and Resilient Communities

Outcomes we are working towards

Nobody Is Left Behind

- Older people are able to live their good life
- People have access to appropriate and affordable housing
- People have good access and mobility

People Are Confident, Capable and Involved

- People's lives are not affected by alcohol and drug misuse
- Families are supported
- People feel safe

Our County Thrives

- Business and enterprise
- People have access to practical and flexible learning
- People protect and enhance the environment

Our priorities

- Schools
- Protection of vulnerable people
- Supporting Business and Job Creation
- Maintaining locally accessible services

Our Values

- **Openness:** we aspire to be open and honest to develop trusting relationships.
- **Fairness:** we aspire to provide fair choice, opportunities and experiences and become an organisation built on mutual respect.
- **Flexibility:** we aspire to be flexible in our thinking and action to become an effective and efficient organisation.
- **Teamwork:** we aspire to work together to share our successes and failures by building on our strengths and supporting one another to achieve our goals.

Purpose

The purpose of the attached reports and associated officer presentation to the Committee is to allow the Planning Committee to make a decision on each application in the attached schedule, having weighed up the various material planning considerations.

The Planning Committee has delegated powers to make decisions on planning applications. The reports contained in this schedule assess the proposed development against relevant planning policy and other material planning considerations, and take into consideration all consultation responses received. Each report concludes with an officer recommendation to the Planning Committee on whether or not officers consider planning permission should be granted (with suggested planning conditions where appropriate), or refused (with suggested reasons for refusal).

Under Section 38(6) of the Planning and Compulsory Purchase Act 2004, all planning applications must be determined in accordance with the Monmouthshire Local Development Plan 2011-2021 (adopted February 2014), unless material planning considerations indicate otherwise.

The decisions made are expected to benefit the County and our communities by allowing good quality development in the right locations, and resisting development that is inappropriate, poor quality or in the wrong location. There is a direct link to the Council's objective of building sustainable, resilient communities.

Decision-making

Applications can be granted subject to planning conditions. Conditions must meet all of the following criteria:

- Necessary to make the proposed development acceptable;
- Relevant to planning legislation (i.e. a planning consideration);
- Relevant to the proposed development in question;
- Precise;
- Enforceable; and
- Reasonable in all other respects.

Applications can be granted subject to a legal agreement under Section 106 of the Town and Country Planning Act 1990 (as amended). This secures planning obligations to offset the impacts of the proposed development. However, in order for these planning obligations to be lawful, they must meet all of the following criteria:

- Necessary to make the development acceptable in planning terms;
- Directly related to the development; and
- Fairly and reasonably related in scale and kind to the development.

The applicant has a statutory right of appeal against the refusal of permission in most cases, or against the imposition of planning conditions, or against the failure of the Council to determine an application within the statutory time period. There is no third party right of appeal against a decision.

The Planning Committee may make decisions that are contrary to the officer recommendation. However, reasons must be provided for such decisions, and the decision must be based on the Local Development Plan (LDP) and/or material planning considerations. Should such a decision be challenged at appeal, Committee Members will be required to defend their decision throughout the appeal process.

Main policy context

The LDP contains over-arching policies on development and design. Rather than repeat these for each application, the full text is set out below for Members' assistance.

Policy EP1 - Amenity and Environmental Protection

Development, including proposals for new buildings, extensions to existing buildings and advertisements, should have regard to the privacy, amenity and health of occupiers of neighbouring properties. Development proposals that would cause or result in an unacceptable risk /harm to local amenity, health, the character /quality of the countryside or interests of nature conservation, landscape or built heritage importance due to the following will not be permitted, unless it can be demonstrated that measures can be taken to overcome any significant risk:

- Air pollution;
- Light or noise pollution;
- Water pollution;
- Contamination;
- Land instability;
- Or any identified risk to public health or safety.

Policy DES1 – General Design Considerations

All development should be of a high quality sustainable design and respect the local character and distinctiveness of Monmouthshire's built, historic and natural environment. Development proposals will be required to:

- a) Ensure a safe, secure, pleasant and convenient environment that is accessible to all members of the community, supports the principles of community safety and encourages walking and cycling;
- b) Contribute towards sense of place whilst ensuring that the amount of development and its intensity is compatible with existing uses;
- c) Respect the existing form, scale, siting, massing, materials and layout of its setting and any neighbouring quality buildings;
- d) Maintain reasonable levels of privacy and amenity of occupiers of neighbouring properties, where applicable;
- e) Respect built and natural views and panoramas where they include historical features and/or attractive or distinctive built environment or landscape;
- f) Use building techniques, decoration, styles and lighting to enhance the appearance of the proposal having regard to texture, colour, pattern, durability and craftsmanship in the use of materials;
- g) Incorporate and, where possible enhance existing features that are of historical, visual or nature conservation value and use the vernacular tradition where appropriate;
- h) Include landscape proposals for new buildings and land uses in order that they integrate into their surroundings, taking into account the appearance of the existing landscape and its intrinsic character, as defined through the LANDMAP process. Landscaping should take into account, and where appropriate retain, existing trees and hedgerows;
- i) Make the most efficient use of land compatible with the above criteria, including that the minimum net density of residential development should be 30 dwellings per hectare, subject to criterion I) below;
- Achieve a climate responsive and resource efficient design. Consideration should be given to location, orientation, density, layout, built form and landscaping and to energy efficiency and the use of renewable energy, including materials and technology;
- k) Foster inclusive design;
- I) Ensure that existing residential areas characterised by high standards of privacy and spaciousness are protected from overdevelopment and insensitive or inappropriate infilling.

Other key relevant LDP policies will be referred to in the officer report.

Supplementary Planning Guidance (SPG):

The following Supplementary Planning Guidance may also be of relevance to decision-making as a material planning consideration:

- Green Infrastructure (adopted April 2015)
- Conversion of Agricultural Buildings Design Guide (adopted April 2015)
- LDP Policy H4(g) Conversion/Rehabilitation of Buildings in the Open Countryside to Residential Use- Assessment of Re-use for Business Purposes (adopted April 2015)
- LDP Policies H5 & H6 Replacement Dwellings and Extension of Rural Dwellings in the Open Countryside (adopted April 2015)
- Trellech Conservation Area Appraisal (April 2012)
- Domestic Garages (adopted January 2013)
- Monmouthshire Parking Standards (adopted January 2013)
- Approach to Planning Obligations (March 2013)
- Draft Affordable Housing (July 2015)
- Draft Renewable Energy and Energy Efficiency (December 2014)
- Draft Planning Advice Note on Wind Turbine Development Landscape and Visual Impact Assessment Requirements
- Draft Primary Shopping Frontages (June 2015)

National Planning Policy

The following national planning policy may also be of relevance to decision-making as a material planning consideration:

- Planning Policy Wales (PPW) Edition 8 (January 2016)
- PPW Technical Advice Notes (TAN):
- TAN 1: Joint Housing Land Availability Studies (2014)
- TAN 2: Planning and Affordable Housing (2006)
- TAN 3: Simplified Planning Zones (1996)
- TAN 4: Retailing and Town Centres (1996)
- TAN 5: Nature Conservation and Planning (2009)
- TAN 6: Planning for Sustainable Rural Communities (2010)
- TAN 7: Outdoor Advertisement Control (1996)
- TAN 8: Renewable Energy (2005)
- TAN 9: Enforcement of Planning Control (1997)
- TAN 10: Tree Preservation Orders (1997)
- TAN 11: Noise (1997)
- TAN 12: Design (2014)
- TAN 13: Tourism (1997)
- TAN 14: Coastal Planning (1998)
- TAN 15: Development and Flood Risk (2004)
- TAN 16: Sport, Recreation and Open Space (2009)
- TAN 18: Transport (2007)
- TAN 19: Telecommunications (2002)
- TAN 20: The Welsh Language (2013)
- TAN 21: Waste (2014)
- TAN 23: Economic Development (2014)
- Minerals Technical Advice Note (MTAN) Wales 1: Aggregates (30 March 2004)
- Minerals Technical Advice Note (MTAN) Wales 2: Coal (20 January 2009)
- Welsh Government Circular 016/2014 on planning conditions

Other matters

The following other legislation may be of relevance to decision-making.

Planning (Wales) Act 2015

As of January 2016, Sections 11 and 31 of the Planning Act come into effect meaning the Welsh language is a material planning consideration. Section 11 requires the sustainability appraisal, undertaken as part of LDP preparation, to include an assessment of the likely effects of the plan on the use of Welsh language in the community. Where the authority's current single integrated plan has identified the Welsh language as a priority, the assessment should be able to demonstrate the linkage between consideration for the Welsh language and the overarching Sustainability Appraisal for the LDP, as set out in TAN 20.

Section 31 of the Planning Act clarifies that considerations relating to the use of the Welsh language can be taken into account by planning authorities when making decisions on applications for planning permission, so far as material to the application. The provisions do not apportion any additional weight to the Welsh language in comparison to other material considerations. Whether or not the Welsh language is a material consideration in any planning application remains entirely at the discretion of the local planning authority, and the decision whether or not to take Welsh language issues into account should be informed by the consideration given to the Welsh language as part of the LDP preparation process.

The adopted Monmouthshire Local Development Plan (LDP) 2014 was subject to a sustainability appraisal, taking account of the full range of social, environmental and economic considerations, including the Welsh language. Monmouthshire has a relatively low proportion of population that speak, read or write Welsh compared with other local authorities in Wales and it was not considered necessary for the LDP to contain a specific policy to address the Welsh language. The conclusion of the assessment of the likely effects of the plan on the use of the Welsh language in the community was minimal.

Environmental Impact Assessment Regulations 1999

The Town and Country Planning (Environmental Impact Assessment) (England and Wales) Regulations 1999 as amended by the Town and Country Planning (Environmental Impact Assessment) (Amendment) (Wales) Regulations 2008 are relevant to the recommendations made. The officer report will highlight when an Environmental Statement has been submitted with an application.

Conservation of Species & Habitat Regulations 2010

Where an application site has been assessed as being a breeding site or resting place for European Protected Species, it will usually be necessary for the developer to apply for 'derogation' (a development licence) from Natural Resources Wales. Examples of EPS are all bat species, dormice and great crested newts. When considering planning applications Monmouthshire County Council as Local Planning Authority is required to have regard to the Conservation of Species & Habitat Regulations 2010 (the Habitat Regulations) and to the fact that derogations are only allowed where the three tests set out in Article 16 of the Habitats Directive are met. The three tests are set out below.

- (i) The derogation is in the interests of public health and public safety, or for other imperative reasons of overriding public interest, including those of a social or economic nature and beneficial consequences of primary importance for the environment.
- (ii) There is no satisfactory alternative
- (iii) The derogation is not detrimental to the maintenance of the population of the species concerned ay a favourable conservation status in their natural range.

Well-being of Future Generations (Wales) Act 2015

This Act is about improving the social, economic, environmental and cultural well-being of Wales. The Act sets out a number of well-being goals:

- **A prosperous Wales:** efficient use of resources, skilled, educated people, generates wealth, provides jobs;
- **A resilient Wales:** maintain and enhance biodiversity and ecosystems that support resilience and can adapt to change (e.g. climate change);
- A healthier Wales: people's physical and mental wellbeing is maximised and health impacts are understood;
- **A Wales of cohesive communities:** communities are attractive, viable, safe and well connected;
- **A globally responsible Wales:** taking account of impact on global well-being when considering local social, economic and environmental wellbeing;
- **A Wales of vibrant culture and thriving Welsh language:** culture, heritage and Welsh language are promoted and protected. People are encouraged to do sport, art and recreation;
- **A more equal Wales:** people can fulfil their potential no matter what their background or circumstances.

A number of sustainable development principles are also set out:

- Long term: balancing short term need with long term and planning for the future;
- Collaboration: working together with other partners to deliver objectives;
- **Involvement:** involving those with an interest and seeking their views;
- Prevention: putting resources into preventing problems occurring or getting worse;
- **Integration:** positively impacting on people, economy and environment and trying to benefit all three.

The work undertaken by Local Planning Authority directly relates to promoting and ensuring sustainable development and seeks to strike a balance between the three areas: environment, economy and society.

Crime and Disorder Act 1998

Section 17(1) of the Crime and Disorder Act 1998 imposes a duty on the Local Authority to exercise its various functions with due regard to the likely effect of the exercise of those functions on, and the need to do all that it reasonably can to prevent, crime and disorder in its area. Crime and fear of crime can be a material planning consideration. This topic will be highlighted in the officer report where it forms a significant consideration for a proposal.

Equality Act 2010

The Equality Act 2010 contains a public sector equality duty to integrate consideration of equality and good relations into the regular business of public authorities. The Act identifies a number of 'protected characteristics': age; disability; gender reassignment; marriage and civil partnership; race; religion or belief; sex; and sexual orientation. Compliance is intended to result in better informed decision-making and policy development and services that are more effective for users. In exercising its functions, the Council must have due regard to the need to: eliminate unlawful discrimination, harassment, victimisation and other conduct that is prohibited by the Act; advance equality of opportunity between persons who share a protected characteristic and those who do not; and foster good relations between persons who share a protected characteristic and those who do not. Due regard to advancing equality involves: removing or minimising disadvantages suffered by people due to their protected characteristics; taking steps to meet the needs of people from protected groups where these differ from the needs of other people; and encouraging people from protected groups to participate in public life or in other activities where their participation is disproportionately low.

Children and Families (Wales) Measure

Consultation on planning applications is open to all of our citizens regardless of their age: no targeted consultation takes place specifically aimed at children and young people. Depending on the scale of the proposed development, applications are publicised via letters to neighbouring occupiers, site notices, press notices and/or social media. People replying to consultations are not required to provide their age or any other personal data, and therefore this data is not held or recorded in any way, and responses are not separated out by age.

Protocol on Public Speaking at Planning Committee

Public speaking at Planning Committee will be allowed strictly in accordance with this protocol. You cannot demand to speak at the Committee as of right. The invitation to speak and the conduct of the meeting is at the discretion of the Chair of the Planning Committee and subject to the points set out below.

Who Can Speak

Community and Town Councils

Community and town councils can address Planning Committee. Only elected members of community and town councils may speak. Representatives will be expected to uphold the following principles: -

(i) To observe the National Code of Local Government Conduct. (ii) Not to introduce information that is not:

- consistent with the written representations of their council, or
- part of an application, or
- contained in the planning report or file.

Members of the Public

Speaking will be limited to one member of the public opposing a development and one member of the public supporting a development. Where there is more than one person in opposition or support, the individuals or groups should work together to establish a spokesperson. The Chair of the Committee may exercise discretion to allow a second speaker, but only in exceptional cases where a major application generates divergent views within one 'side' of the argument (e.g. a superstore application where one spokesperson represents residents and another local retailers). Members of the public can appoint representatives to speak on their behalf.

Where no agreement is reached, the right to speak shall fall to the first person/organisation to register their request. When an objector has registered to speak the applicant or agent will be allowed the right of reply.

Speaking will be limited to applications where letters of objection/support or signatures on a petition have been submitted to the Council from 5 or more separate households/organisations. The Chair may exercise discretion to allow speaking by members of the public where an application may significantly affect a sparse rural area but fewer than 5 letters of objection/support have been received.

Applicants

Applicants or their appointed agents will have a right of response where members of the public or a community/town council, address Committee. Public speaking will normally only be permitted on one occasion where applications are considered by Planning Committee. When applications are deferred and particularly when re-presented following a Committee resolution to determine an application contrary to officer advice, public speaking will not normally be permitted. Regard will however be had to special circumstances on applications that may justify an exception.

Registering Requests to Speak

To register a request to speak, objectors/supporters must first have made written representations on the application. They must include in their representation their request to speak or subsequently register it with the Council.

Applicants, agents and objectors are advised to stay in contact with the case officer regarding progress on the application. It is the responsibility of those wishing to speak to check whether the application is to be considered by Planning Committee by contacting the Planning Office, who will be able to provide details of the likely date on which the application will be heard. The procedure for registering the request to speak is set out below.

Anyone wishing to speak must notify the Council's Democratic Services Officers of their request by calling 01633 644219 or by email to <u>registertospeak@monmouthshire.gov.uk</u>. Any requests to speak that are emailed through will be acknowledged prior to the deadline for registering to speak. If you do not receive an acknowledgement before the deadline please contact Democratic Services on 01633 644219 to check that your registration has been received.

Speakers must do this as soon as possible, between 12 noon on the Wednesday and 12 noon on the Monday before the Committee. Please leave a daytime telephone number.

The Council will maintain a list of persons wishing to speak at Planning Committee.

Procedure at the Planning Committee Meeting

Persons registered to speak should arrive no later than 15 minutes before the meeting starts. An officer will advise on seating arrangements and answer queries. The procedure for dealing with public speaking is set out below;

- The Chair will identify the application to be considered.
- An officer will present a summary of the application and issues with the recommendation.
- The local member if not on Planning Committee will be invited to speak for a maximum of 6 minutes by the Chair.
- The representative of the community or town council will then be invited to speak for a maximum of 4 minutes by the Chair.
- The Chairman will then invite the applicant or appointed agent (if applicable) to speak for a maximum of 4 minutes. Where more than one person or organisation speaks against an application, the applicant or appointed agent, shall, at the discretion of the Chair be entitled to speak for a maximum of 5 minutes.
- Time limits will normally be strictly adhered to, however the Chair will have discretion to amend the time having regard to the circumstances of the application or those speaking.
- Speakers may speak only once.
- Planning Committee members will then debate the application, commencing with the local member of Planning Committee.
- Response by officers if necessary to the points raised.
- Immediately before the question being put to the vote, the local member will be invited to sum up, speaking for no more than 2 minutes.
- The community or town council representative or objector/supporter or applicant/agent may not take part in the member's consideration of the application and may not ask questions unless invited by the chair.
- Where an objector/supporter, applicant/agent or community/town council has spoken on an application, no further speaking by or on behalf of that group will be permitted in the event that the application is considered again at a future meeting of the committee unless there has been a material change in the application.
- The Chair or a member of the Committee, may at the Chair's discretion, occasionally seek clarification on a point made.
- The Chair's decision is final.
- When proposing a motion whether to accept the officer recommendation or to make an amendment, the member proposing the motion shall state the motion clearly.
- When the motion has been seconded, the Chair shall identify the members who proposed and seconded the motion and repeat the motion proposed. The names of the proposer and seconder shall be recorded.
- A member shall decline to vote in relation to any planning application unless he or she has been present in the meeting of the Planning Committee throughout the full presentation and consideration of that particular application.
- Any member who abstains from voting shall consider whether to give a reason for his/her abstention.
- An officer shall count the votes and announce the decision.

Content of the Speeches

Comments by the representative of the town/community council or objector, supporter or applicant/agent should be limited to matters raised in their original representations and be relevant planning issues. These include;

- Relevant national and local planning policies
- Appearance and character of the development, layout and density
- Traffic generation, highway safety and parking/servicing;
- Overshadowing, overlooking, noise disturbance, odours or other loss of amenity

Speakers should avoid referring to matters outside the remit of the Planning Committee, such as;

- Boundary disputes, covenants and other property rights
- Personal remarks (e.g. applicant's motives or actions to date or about members or officers)
- Rights to views or devaluation of property.

This page is intentionally left blank

Public Document Pack Agenda Item 3 MONMOUTHSHIRE COUNTY COUNCIL

Minutes of the meeting of Planning Committee held at Council Chamber, County Hall, The Rhadyr, Usk, NP15 1GA on Tuesday, 5th January, 2016 at 2.00 pm

PRESENT: County Councillor R. Edwards (Chairman) County Councillor P. Clarke (Vice Chairman)

County Councillors: D. Blakebrough, D. Dovey, D. Edwards, D. Evans, R. Harris, B. Hayward, J. Higginson, P. Murphy, M. Powell, B. Strong, F. Taylor, P. Watts, A. Webb and A. Wintle

OFFICERS IN ATTENDANCE:

Philip Thomas	Development Services Manager
Robert Tranter	Head of Legal Services & Temporary Monitoring Officer
Mark Hand	Head of Planning
Edward Holland	Heritage Manager
Amy Longford	Heritage Manager

1. Declarations of Interest

County Councillors P. Clarke and B. Strong declared personal and prejudicial interests in relation to application DC/2015/00970. County Councillors Clarke and Strong left the meeting during consideration of this item.

2. To confirm for accuracy the minutes of the previous meeting

The minutes of the planning committee meeting held on the 1st December 2015 were confirmed and signed by the Chairman.

3. Planning Act

The Head of Planning informed the Committee that:

As of January 2016, Sections 11 and 31 of the Planning Act come into effect meaning the Welsh language is a material planning consideration. Section 11 requires the sustainability appraisal, undertaken as part of LDP preparation, to include an assessment of the likely effects of the plan on the use of Welsh language in the community. Where the authority's current single integrated plan has identified the Welsh language as a priority, the assessment should be able to demonstrate the linkage between consideration for the Welsh language and the overarching Sustainability Appraisal for the LDP, as set out in TAN 20.

Section 31 clarifies that, in dealing with applications for planning permission a local planning authority shall have regard to considerations relating to the use of the Welsh language so far as material to the application. The provisions do not apportion any additional weight to the Welsh language in comparison to other material considerations. Whether or not the Welsh language is a material consideration in any planning application remains entirely at the discretion of the local planning authority, and the decision whether or not to take Welsh language issues into account should be informed by the consideration given to the Welsh language as part of the LDP preparation process.

Page 1

Minutes of the meeting of Planning Committee held

at Council Chamber, County Hall, The Rhadyr, Usk, NP15 1GA on Tuesday, 5th January, 2016 at 2.00 pm

- 4. <u>To consider the following Planning Application reports from the Chief Officer -</u> <u>Enterprise (copies attached)</u>
 - 4.1. DC/2014/01065 DEMOLITION OF BUNGALOW, PARTIAL DEMOLITION OF EXISTING POULTRY UNITS, AND PROPOSED RETAIL / COMMERCIAL DEVELOPMENT TO PROVIDE 4 UNITS, ACCESS ARRANGEMENTS, CAR PARKING AND ASSOCIATED WORKS

The Committee received the Planning Officer's report on the application and heard the officer's presentation.

The local Member expressed concerns that the retail units would greatly increase the volume of traffic on Rockfield Road and the serious impact this would have on pedestrian safety. It was questioned if a pedestrian crossing could be a condition of the development. During the meeting, the Head of Planning sought advice from Highways and advised the Committee that Highway's response was that because of the physical location they would struggle to find somewhere safe to place a crossing.

It was proposed by County Councillor P. Murphy and seconded by County Councillor M. Powell that the application was deferred subject to a request for Highways to examine justification and practicality of a pedestrian crossing being provided on Rockfield Road via a s106 agreement.

Upon being put to the vote, the following votes were recorded:

To defer-16Against deferral-0

We resolved that application DC/2014/01065 be deferred subject to a request for Highways to examine justification and practicality of a pedestrian crossing being provided on Rockfield Road via a s106 agreement.

4.2. DC/2015/00931 ERECTION OF THREE DWELLINGS AND FORMATION OF NEW ACCESS LOWER HARDWICK, HARDWICK HILL, CHEPSTOW, NP16 5PT

The Committee received the Planning Officer's report on the application and heard the officer's presentation.

It was proposed by County Councillor P. Murphy and seconded by County Councillor M. Powell that application DC/2015/00931 be approved as per report.

Upon being put to the vote, the following votes were recorded:

For Approval	-	16
Against Approval	-	0
Abstentions	-	0

We resolved that application number DC/2015/00931 be approved as per report.

Minutes of the meeting of Planning Committee held

at Council Chamber, County Hall, The Rhadyr, Usk, NP15 1GA on Tuesday, 5th January, 2016 at 2.00 pm

4.3. DC/2015/00970 PROPOSED DEMOLITION OF DETACHED BUILDINGS, CONVERSION OF HOTEL BEDROOM ANNEXE INTO 7 NO RESIDENTIAL UNITS, ERECTION OF 3 LINKED DWELLINGS WITH CAR PARKING AND ALTERED SITE ACCESS

The Committee received the Planning Officer's report on the application and heard the officer's presentation.

County Councillors P. Clarke and B. Strong declared personal and prejudicial interests in relation to application DC/2015/00970. County Councillors Clarke and Strong left the meeting during consideration of this item.

It was proposed by County Councillor P. Murphy and seconded by County Councillor D. Evans that application DC/2015/00970 be approved subject to s106 agreement.

Upon being put to the vote, the following votes were recorded:

For Approval	-	14
Against Approval	-	0
Abstentions	-	0

We resolved that application number DC/2015/00970 be approved subject to s106 agreement.

4.4. DC/2015/01264 CHANGE OF USE FROM B1 USE (BUSINESS OFFICE) TO A3 USE (FOOD AND DRINK) FORMER TOURIST INFORMATION CENTRE, SWAN MEADOW, MONMOUTH ROAD ABERGAVENNY

The Committee received the Planning Officer's report on the application and heard the officer's presentation.

The Committee addressed concerns regarding the number of cafés and food related businesses in relation to proposed site.

The Head of Planning advised that competition was not a planning consideration.

Having considered the report and the views expressed, it was proposed by County Councillor F. Taylor and seconded by County Councillor J. Higginson that application number DC/2015/01264 be approved as per report.

Upon being put to the vote, the following votes were recorded:

For Approval	-	14
Against Approval	-	2
Abstentions	-	0

We resolved that application number DC/2015/01264 be approved as per report.

Minutes of the meeting of Planning Committee held

at Council Chamber, County Hall, The Rhadyr, Usk, NP15 1GA on Tuesday, 5th January, 2016 at 2.00 pm

> 4.5. DC/2015/01331 INSTALLATION OF 30.5m HIGH LATTICE TELECOMMUNICATION TOWER TO SUPPLY BROADBAND TO THE SURROUNDING AREA, AS PART OF A CONTRACT AWARDED BY THE DEPARTMENT OF CULTURE, MEDIA AND SPORT TO SUPPLY SUPERFAST BROADBAND TO A NUMBER OF RURAL AREAS IN MONMOUTHSHIRE, WHERE TRADITIONAL MEANS ARE UNAVAILABLE PEN-Y-GARN FARM, PENALLT

The Committee received the Planning Officer's report on the application and heard the officer's presentation.

We recognised the importance of the application in relation to connectivity.

It was proposed by County Councillor D. Blakebrough and seconded by County Councillor J. Higginson that application number DC/2015/01331 be approved subject to Unilateral Undertaking – add repeater.

Upon being put to the vote, the following votes were recorded:

For Approval	-	16
Against Approval	-	0
Abstentions	-	0

We resolved that application number DC/2015/01331 be approved be approved subject to Unilateral Undertaking – add repeater and an additional condition to secure village hall connection with a repeater if necessary.

4.6. DC/2015/01378 INSTALLATION OF 30.5m HIGH LATTICE TELECOMMUNICATION TOWER TO SUPPLY BROADBAND TO THE SURROUNDING AREA, AS PART OF A CONTRACT AWARDED BY THE DEPARTMENT OF CULTURE, MEDIA AND SPORT TO SUPPLY SUPERFAST BROADBAND TO A NUMBER OF RURAL AREAS IN MONMOUTHSHIRE, WHERE TRADITIONAL MEANS ARE UNAVAILABLE LITTLE SKIRRID, COLDBROOK, ABERGAVENNY

The Committee received the Planning Officer's report on the application and heard the officer's presentation.

We recognised the importance of the application in relation to connectivity and were advised of the plans to build the tower in sections.

A Member questioned if there would be a light at the top of the tower and were advised during the meeting that there would be no light.

It was proposed by County Councillor D. Edwards and seconded by County Councillor M. Powell that application number DC/2015/01378 be approved subject to Unilateral Undertaking – add repeater and an additional condition to secure village hall connection with a repeater if necessary.

Upon being put to the vote, the following votes were recorded:

For Approval - 14

Minutes of the meeting of Planning Committee held at Council Chamber, County Hall, The Rhadyr, Usk, NP15 1GA on Tuesday, 5th January, 2016 at 2.00 pm

Against Approval	-	0
Abstentions	-	0

We resolved that application number DC/2015/01378 be approved be approved subject to Unilateral Undertaking – add repeater.

5. Monmouthshire Conservation Areas Review of Designated Conservation Areas

A Member proposed that the item was deferred as further information was required i.e. maps. Officers provided clarification to the Committee that the report was being presented for consultation as the decision would be made by the Cabinet Member. The Committee agreed that a deferment was unnecessary, as consultation had been ongoing for a number of years and local Members had previously received relevant information, which included maps.

Officers recognised that the report required changes in relation to final recommendations.

It was proposed by County Councillor D. Edwards and seconded by County Councillor P. Murphy that the Monmouthshire Conservation Areas Review of Designated Conservation Areas recommendations were agreed by Committee.

Upon being put to the vote, the following votes were recorded:

For Approval	-	10
Against Approval	-	1
Abstentions	-	3

We resolved that the Monmouthshire Conservation Areas Review of Designated Conservation Areas recommendations would be approved subject to necessary changes being made by Officers. The finalised report will be reviewed by the Committee at a future Planning Committee meeting.

6. FOR INFORMATION The Planning Inspectorate - Appeal Decisions Received

6.1 DC/2014/01038 - Greenmeadow Llanellen (Officer's Decision)

We received the Planning Inspectorate report which related to appeal decision following site visit on 12/11/2015, site Greenmeadow, Llanellen, Nr Abergavenny, Monmouthshire NP7 9HG.

The appeal had been dismissed.

6.2 DC/2012/00476 - Clawdd y Parc (Officer's Decision)

We received the Planning Inspectorate report which related to appeal decision following site visit on 22/09/15, site Clawdd y Parc Farm, Llangybi, Usk, NP15 1NY.

The appeal had been dismissed.

6.3 DC/2015/00170 - Clos Croeso (Officer's Decision)

Minutes of the meeting of Planning Committee held at Council Chamber, County Hall, The Rhadyr, Usk, NP15 1GA on Tuesday, 5th January, 2016 at 2.00 pm

We received the Planning Inspectorate report which related to appeal decision following site visit 04/11/15, site 6 Clos Croeso, Usk, Monmouthshire, NP15 1AZ.

The appeal had been dismissed.

6.4 DC/2015/00064, - Mitchell Troy Common (Officer's Decision)

We received the Planning Inspectorate report which related to appeal decision following site visit 04/11/15, site Highway Barn, Mitchel Troy Common, Monmouthshire, NP25 4JB.

The appeal had been dismissed.

The meeting ended at 4.54 pm





SUBJECT:MONMOUTHSHIRE LOCAL DEVELOPMENT PLAN AFFORDABLE
HOUSING SUPPLEMENTARY PLANNING GUIDANCEMEETING:PLANNING COMMITTEEDATE:2 FEBRUARY 2016DIVISION/WARDS AFFECTED:ALL

1. PURPOSE:

The purpose of this report is:

- 1.1 To advise Planning Committee of the results of the recent consultation on Draft Supplementary Planning Guidance (SPG) on Affordable Housing to support the policies of the Monmouthshire Local Development Plan (LDP).
- 1.2 To seek Planning Committee's endorsement of the SPG, with a view to it being formally adopted as SPG in connection with the Monmouthshire LDP and to recommend to Cabinet and Council accordingly.

2. **RECOMMENDATIONS**:

2.1 To endorse the SPG with a view to it being formally adopted as SPG in connection with the Monmouthshire LDP to take effect from 1 April 2016 and to recommend to Cabinet and Council accordingly.

3. KEY ISSUES:

3.1 Background

Council endorsed Draft Affordable Housing SPG to be issued for consultation purposes on 22 January 2015. The report to Council (which was rearranged from 18 December 2014) is attached as **Appendix A**.

- 3.2 The consultation took place for a period of 6 weeks from Thursday 19th February 2015 to Thursday 2nd April 2015. A notice was placed in the Monmouthshire Free Press on 18 February 2015 and 388 individual notifications were sent out to:
 - Specific (including Town and Community Councils), General and Other consultees, as identified in the LDP Community Involvement Scheme;
 - Residents who were on the LDP consultation data base and had specifically requested to be notified of the SPGs;
 - Agents/developers who work in the Council area.
- 3.3 11 replies were received. These have been split into 41 representations that are summarised, together with the suggested Council response, in the Report of Consultation provided as **Appendix B.**
- 3.4 The main themes arising from the consultation are considered to be:
- 3.4.1 Objections to affordable housing requirement being based on the theoretical capacity of the site when a density of 30 dwellings per hectare is not achieved. <u>Response</u>: It is recognised that it would be unreasonable to require a higher percentage of affordable housing than that set out in LDP Policy S4 if there were good reasons to justify a development pot achieving 30 dwellings per hectare. Policy S4, however, does require that the capacity of a development site will be based on an

achievable density of 30 dwellings per hectare. This figure will still be used to establish whether or not a development achieves the threshold that requires affordable housing to be provided on site. It is accepted, however, that the percentage of affordable housing required should be based on the 'agreed' capacity of the site rather than the 'theoretical' capacity and the text of the SPG has been amended accordingly.

3.4.2 Objections to the Council identifying a preferred Registered Social Landlord (RSL) for developers to work with.
<u>Response:</u> It is accepted that the Council cannot insist that a developer works with a specific RSL. There are sound reasons, however, for the Council's preference for working with the RSLs that are zoned for Monmouthshire. The paragraph stating that the Council will identify a preferred RSL (paragraph 5.3.3, formerly 6.3.4), therefore,

has been amended to provide a more neutral wording that explains the position. Paragraph 5.12 (formerly 6.9) has also been amended for clarity.

- 3.4.3 Clarification is requested on when an affordable housing financial contribution on small sites will be payable because of concerns over cash flow issues. <u>Response:</u> Concerns regarding potential cash flow issues for small businesses are recognised. The Council is content to adopt a flexible approach in such circumstances. An additional paragraph has been added to clarify this, stating that commuted sums are normally required when 70% of the units on site are completed and occupied but that this is open to negotiation should viability considerations make that necessary.
- 3.4.4 Queries on how the Affordable Housing financial contribution is calculated. <u>Response:</u> A number of detailed queries on this issue are addressed in the Report of Consultation. Some additional text has been added to the SPG to try and better explain the process.
- 3.4.5 Queries over neutral tenure requirements and the relationship with Policy SAH11 sites (rural housing allocations). <u>Response</u>: It is recognised that the way in which the draft SPG was written had potential for causing confusion. Section 6 of the SPG on the options for the delivery of affordable housing has been amended to deal with SAH11 sites under a separate heading. All general affordable housing will be required to be built to Welsh Government (WG) Design Quality Requirements (DQR) and be neutral tenure. More flexibility will be offered in relation to SAH11 sites because of the more difficult viability issues. If intermediate housing products are provided on SAH11 sites the standard of construction would not necessarily be DQR but would be negotiated to a standard agreed by the Council and its RSL partners.
- 3.4.6 Objection to the lack of flexibility in the definitions of affordable housing.
 - <u>Response:</u> It is considered that the Council needs to follow the definitions in TAN2, which sets out affordable housing policies for Wales, notwithstanding that other approaches may be acceptable under English planning policy. In any event, the greatest need for affordable housing in Monmouthshire if people on the housing waiting list are to be accommodated is for housing for social rent. Provision of tenure neutral housing as set out in the SPG provides the flexibility to also achieve Low Cost Home Ownership. Other approaches are not considered to be appropriate for Monmouthshire as they will not be meeting the Council's housing need.
- 3.4.6 Objections to the viability implications of building affordable homes to DQR, commenting also that this requirement conflicts with the aim of ensuring that affordable units are indistinguishable from owner occupied homes. <u>Response:</u> It is considered essential that DQR is achieved on neutral tenure properties (which is what the Council requires to meet its housing need) to achieve appropriate design, space standards and quality of new homes. Just because an affordable home is larger than a market home does not mean that it cannot be indistinguishable in

terms of its external appearance, such as materials and elevational treatment. Should developers be able to demonstrate that the requirement for DQR would have an adverse impact on viability then the percentage affordable housing requirement can be renegotiated (as allowed for in LDP Policy S4, which states that the 35% and 25% requirements are 'subject to appropriate viability assessment').

3.4.7 Objections to the viability implications of the proposed percentage payments to developers for the transfer of affordable housing to RSLs (42% of WG Acceptable Cost Guidance (ACG)).

<u>Response:</u> The greatest need for affordable housing in Monmouthshire if people on the housing waiting list are to be accommodated is for housing for social rent. The maximum that an RSL can afford to pay based on the rental income they would receive from the properties is 42% of Welsh Government Acceptable Cost Guidance (ACG). Whilst the developer would receive a higher percentage of ACG for Intermediate Rent, for instance, this would not be meeting housing need in Monmouthshire. It is considered essential that the 42% of ACG transfer rate remains in order to meet housing need in Monmouthshire. Should developers be able to demonstrate that this would have an adverse impact on viability then the percentage affordable housing requirement can be renegotiated (as allowed for in LDP Policy S4, which states that the 35% and 25% requirements are 'subject to appropriate viability assessment). Further text has been added to paragraph 6.3.5 (new paragraph 5.3.4) to provide justification for the 42% transfer rate.

3.4.8 Concerns about the implications of 'pepper-potting'.

<u>Response</u>: It is considered that the principle of 'pepper-potting' is an important one. Nevertheless, there would be scope for flexibility in negotiating over design and layout if a developer argued a special justification. It is also recognised that the limit of 10 dwellings on a cluster of affordable homes may be overly restrictive and inflexible, particularly on a large scale development. It is recommended, therefore, that this figure be increased to 15.

- 3.4.9 The changes made in response to the objections referred to in paragraph 3.4.1 also have implications for the proposed approach to infill sites within Main Villages that are not allocations under Policy SAH11. Some revisions have been made to Section 4.4(D), therefore, to ensure consistency. There is also a need to provide clarity on how the suggested policy will be applied on larger sites in Main Villages where it is feasible to provide affordable housing on site.
- 3.4.10 A number of additional amendments have been made to the original consultation draft to update and provide greater clarity, including:
 - Section 4, Monmouthshire Planning Policies on Affordable Housing, has been rearranged and given additional paragraph numbering in an attempt to make the process for assessing affordable housing requirements clearer. This has been accompanied by the addition of Appendix 7, which provides a diagrammatic representation of the process.
 - Section 5, Rural Exceptions Policy, has been merged with Section 4 and the remainder of the document renumbered.
 - Examples of how affordable housing contributions are calculated have been moved from Section 4 to Appendix 6.
 - Appendix 4, which provided an excerpt from the Community Infrastructure Levy Regulations to illustrate how the exemption for self-builders' paying affordable housing contributions would operate, has been revised to include a standard Section 106 agreement for the provision of Affordable Housing Financial Contributions
 - An extra paragraph 5.11 has been added to clarify the position regarding service charges and ground rents. Page 9

- 3.4.11 This report on the adoption of the Affordable Housing SPG has been delayed in order that the viability implications of the policies that it introduces could be tested. The SPG sets out enhanced space standards to meet Welsh Government Design Quality Requirements, a revised housing mix and changes to percentage payments to developers for the transfer of affordable housing to Registered Social Landlords compared with what was tested in the initial viability report prepared to establish a charging schedule for a Community Infrastructure Levy (CIL). Potentially, these changed policies could have affected the amount of CIL that can be charged (and the percentage of affordable housing that can be achieved under LDP policy). In this respect, the revised viability testing has not indicated any adverse impacts on viability arising from the policies set out in the SPG.
- 3.5 An amended SPG, incorporating the changes arising from the issues identified above is attached as **Appendix C**.

3.6 <u>Next steps</u>

3.6.1 It is intended to report the revised Affordable Housing SPG, together with the results of the consultation, to Cabinet and Council with a view to seeking the formal adoption of the document as SPG to support the Monmouthshire LDP.

4. REASONS:

4.1 Under the Planning Act (2004) and associated Regulations, all local planning authorities are required to produce a LDP. The Monmouthshire LDP was adopted on 27 February 2014 and decisions on planning applications are now being taken in accordance with policies and proposals in the LDP. The Affordable Housing SPG provides further explanation and guidance on the way in which the affordable housing policies of the LDP will be implemented.

5. **RESOURCE IMPLICATIONS:**

- 5.1 Officer time and costs associated with the publication of the SPG document. These will be within the existing Planning Policy budget.
- 5.2 A new funding stream will arise from processes introduced in association with the Affordable Housing SPG. LDP Policy S4, Affordable Housing, makes provision for financial contributions to be required to assist in funding affordable housing in the County where residential developments do not meet the thresholds for providing such housing on site. In addition, a process is set out in the SPG for requiring financial contributions in the exceptional circumstances where it is not appropriate or feasible to provide affordable housing on site.

6. SUSTAINABLE DEVELOPMENT AND EQUALITY IMPLICATIONS:

- 6.1 These were considered in the report that was presented to Council on 22 January 2015 Council (rearranged from 18 December 2014) and which is attached as **Appendix A**.
- 6.2 A Future Generations Evaluation is attached.

7. CONSULTEES

- Head of Planning
- Senior Strategy & Policy Officer, Housing & Communities
- Strong Communities Select (16 July 2015)
- Cabinet Page 10

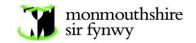
• SLT

8. BACKGROUND PAPERS:

• Monmouthshire Adopted LDP (February 2014)

AUTHOR & 9. CONTACT DETAILS: Martin Davies (Planning Policy Manager). Tel: 01633 644826. E Mail: <u>martindavies@monmouthshire.gov.uk</u>

This page is intentionally left blank



APPENDIX A

SUBJECT:MONMOUTHSHIRE LOCAL DEVELOPMENT PLAN AFFORDABLE
HOUSING SUPPLEMENTARY PLANNING GUIDANCEMEETING:FULL COUNCILDATE:18 DECEMBER 2014DIVISION/WARDS AFFECTED:ALL

1. PURPOSE:

1.1 The purpose of this report is to seek Council's endorsement of Draft Supplementary Planning Guidance (SPG) on Affordable Housing to support the policies of the Monmouthshire Local Development Plan (LDP), with a view to issuing for consultation purposes.

2. **RECOMMENDATIONS**:

2.1 Council endorse the Draft Affordable Housing SPG with a view to issuing for consultation purposes.

3. KEY ISSUES:

3.1 <u>Background</u>

The Monmouthshire County Council LDP 2011-2021 was adopted on 27 February 2014, superseding the Monmouthshire Unitary Development Plan (UDP), to become the adopted development plan for the County (excluding that part within the Brecon Beacons National Park). The LDP contains sufficient policies and proposals to provide the basis for deciding planning applications, and for determining conditions to be attached to planning permissions, but it was necessary to ensure that it avoided excessive detail. Selective use of SPG is a means of setting out more detailed thematic or site specific guidance on the way in which the policies of an LDP will be applied in particular circumstances or areas.

3.2 LDP Wales (2005) at paragraph 5.2 states that:

'SPG does not form a part of the development plan but must be consistent with it. It may take the form of site specific guidance such as master plans, design guides or area development briefs, or thematic such as shopfront guidance or detailed car parking standards. It should be clearly cross-referenced to the relevant adopted plan policy or proposal, which it supplements, and may be issued separately from the plan. It should be made publicly available and its status made clear.'

3.3 Paragraph 5.3 of LDP Wales further emphasises that SPG can be a material consideration in the determination of planning applications, provided that appropriate consultation has been undertaken and that it has been approved in accordance with the Council's decision making process:

'While only the policies in the development plan have special status under section 38(6) of the 2004 Act in deciding planning applications, SPG may be taken into account as a material consideration. SPG should be prepared in accordance with an authority's CIS [Community Involvement Scheme]; consultation should involve the general public, businesses, and other interested parties and their views should be taken into account before the SPG is finalised. It should then be approved by a Council resolution. A statement of the consultation undertaken, the representations received and the authority's response to those representations should be made

available with the approved SPG, either in an annex or in a separate document. In making decisions on matters that come before it, the Assembly Government and the Planning Inspectorate will give substantial weight to approved SPG which derives out of and is consistent with the development plan, and has been prepared consistent with the above advice.'

- 3.4 A programme for the preparation of SPG was endorsed by Planning Committee on 7 October 2014 and by Individual Cabinet Member decision on 22 October 2014
- 3.5 There is a need for Affordable Housing SPG as it has significant policy and/or financial implications for the implementation of the LDP. A number of allocated LDP sites are coming forward in the planning application process. The absence of adopted SPG does not prevent the Council achieving the required percentages of affordable housing as set out in LDP Policy S4 but it is obviously beneficial if appropriate guidance is provided to assist in the process. This is particularly advantageous in the case of rural housing allocations, which are covered by a new policy requiring them to provide 60% affordable housing, although, again, there has been a substantial amount of interest in a number of these sites, which to date are being progressed through pre-application discussions. A further new policy initiative in relation to affordable housing is that developments that fall below the threshold at which affordable housing is required on site are now required to make a financial contribution towards affordable housing provision in the locality. This is a matter that does require adopted SPG as it would be unreasonable to introduce this provision without appropriate consultation and a formal decision of the Council.
- 3.6 The Draft Affordable Housing SPG is attached to this report as an Appendix. The SPG provides background information on affordable housing issues, including national planning policy, the need for affordable housing in Monmouthshire, the planning application and negotiation process and LDP monitoring and targets. The main body of the SPG (Section 4) addresses seven types of situation where it is considered that further clarification is required:
 - A) Where the affordable housing threshold of 5 or more is applicable, i.e. in Main Towns, Rural Secondary Settlements and Severnside Settlements.
 - B) Where the affordable housing threshold is not met and financial contributions are required.
 - C) Sites allocated in Main Villages under LDP Policy SAH11 with the specific purpose of providing 60% affordable housing.
 - D) Other sites in Main Villages.
 - E) Minor Villages.
 - F) Conversions and sub-divisions in the open countryside.
 - G) Departure applications in the open countryside.

A further policy area that requires explanation is the Affordable Housing Rural Exceptions policy (LDP Policy H7). A substantial part of the SPG (Section 6) also sets out the mechanisms that will be used to deliver affordable housing.

3.7 The SPG has been written with Housing & Communities, Senior Strategy and Policy Officer, with the assistance of the Rural Housing Enabler for Monmouthshire.

3.7 <u>Next steps</u>

3.7.1 As referred to in paragraph 3.3 above, for SPG to be given weight in the consideration of planning applications, appropriate consultation needs to be undertaken and any comments received should be taken into account in the Council's decision making process. Following a resolution to consult, targeted notifications will be sent to those considered to have an interest protection to consult, although all town and community councils will be consulted and notices will be placed in the press. Individuals and

organisations currently on the LDP consultation data base have been given the opportunity to request to be notified on some or all SPGs that they are interested in. All consultation replies will be analysed and responses/amendments reported for Members' consideration when seeking a resolution for the adoption of any SPG document.

4. REASONS:

4.1 Under the Planning Act (2004) and associated Regulations, all local planning authorities are required to produce a LDP. The Monmouthshire LDP was adopted on 27 February 2014 and decisions on planning applications are now being taken in accordance with policies and proposals in the LDP. The Affordable Housing SPG provides further explanation and guidance on the way in which the affordable housing policies of the LDP will be implemented.

5. **RESOURCE IMPLICATIONS:**

- 5.1 Officer time and costs associated with the preparation of the SPG document and carrying out the required consultation exercises. These will be within the existing Development Plans budget and carried out by existing staff.
- 5.2 A new funding stream will arise from processes introduced in association with the Affordable Housing SPG. LDP Policy S4, Affordable Housing, makes provision for financial contributions to be required to assist in funding affordable housing in the County where residential developments do not meet the thresholds for providing such housing on site. In addition, a process is set out in the SPG for requiring financial contributions in the exceptional circumstances where it is not appropriate or feasible to provide affordable housing on site.

6. SUSTAINABLE DEVELOPMENT AND EQUALITY IMPLICATIONS:

6.1 <u>Sustainable Development</u>

An integrated equality and sustainability impact assessment was carried out in connection with the Deposit LDP. Under the Planning Act (2004), the LDP was required, in any event, to be subject to a Sustainability Appraisal (SA). The role of the SA was to assess the extent to which the emerging planning policies would help to achieve the wider environmental, economic and social objectives of the LDP. The LPA also produced a Strategic Environmental Assessment (SEA) in accordance with the European Strategic Environment Assessment Directive 2001/42/EC: requiring the 'environmental assessment' of certain plans and programmes prepared by local authorities, including LDP's. All stages of the LDP were subject to a SA/SEA, therefore, and the findings of the SA/SEA were used to inform the development of the LDP policies and site allocations in order to ensure that the LDP would be promoting sustainable development. This SPG is expanding and providing guidance on existing LDP affordable housing policies, which were prepared within a framework promoting sustainable development. In addition, affordable housing makes an important contribution to the sustainability of our towns and villages by providing homes that local people on low incomes can afford to live in. It also a means of providing low cost homes for first time buyers. A commuted sum also has the potential to bring forward additional units of housing to meet the specific housing needs of vulnerable groups.

6.2 <u>Equality</u>

6.2.1 The LDP was also subjected to an Equality Challenge process and due consideration given to the issues raised. As with the sustainable development implications considered above, the SPG is expanding and providing guidance on these existing LDP affordable housing policies, which were prepared within this framework. New SPG will be subject to Equality Impact Assessments to ensure that informed decisions

can be made. Where practicable and appropriate, consultation will include targeted involvement of those with the relevant protected characteristics.

6.2.2 Assessments of Equality Impact will be required throughout the Plan's implementation wherever there is likely to be significant impact. In this respect, the LDP will be subject to an Annual Monitoring Report that will include consideration of Equality Impacts.

7. CONSULTEES

- Strong Communities Select
- Planning Committee
- SLT
- Cabinet

7. BACKGROUND PAPERS:

- Monmouthshire Adopted LDP (February 2014)
- AUTHOR & 9. CONTACT DETAILS: Martin Davies (Development Plans Manager). Tel: 01633 644826.
 E Mail: <u>martindavies@monmouthshire.gov.uk</u>

Appendix B

Draft Supplementary Planning Guidance Monmouthshire County Council Local Development Plan Affordable Housing Report of Consultation - January 2016

Respondent Number	79	Representation Number	1
Respondent Name	Mr & Mrs	Roach	
Respondent Organisation	Trustees o	f the late Mrs H M Langham	
Summary of Representation	many resp their susta housing is elsewhere downsizin	section C of paragraph 4.4 noting that villagets and that generalisations should not b anability and capacity to absorb developm needed in rural areas but not necessarily a Market housing may also be needed in vi g. Maximum of 15 dwellings does not offer ts that can sustain larger developments sh llings.	e made in terms of ent. Affordable at higher rates than llages, e.g. for flexibility. Those
Requested Change	No specifi	c change requested, as above.	
LPA Response	and not the as a consecutive are relevant themselve affordable affordable affordable 60% affordable	e comments made relate to the policies set the SPG itself. The LDP Policies were adopted quence cannot be changed. The points raise nt to consideration of the SPG but question as which would be matters for any LDP revi- te housing requirement on allocated sites in a and this is set out in Policy S4 which requ the sole purpose for allocating these sites housing for local people in rural areas. With able housing there is no justification for re- ported land values should reflect this accord	d in February 2014 and sed are not issues that in the policies ew. The 60% rural villages is not ires 'at least' 60% to be s is to provide thout the provision of eleasing these sites
Recommendation	No change	e necessary.	

Respondent Number	79 Representation Number 2
Respondent Name	Mr & Mrs Roach
Respondent Organisation	Trustees of the late Mrs H M Langham
Summary of Representation	Note that whilst the claim in sub-paragraph 6 of paragraph 4.4 (c) that the 60% affordable requirement will still provide land values sufficient to bring sites forward may be theoretically true it has not been in practice in relation to the allocated Mathern site. Developers are discouraged as the site is too small and is not a commercially viable proposition as they consider the 60% ratio of affordable housing prohibitive. Suggest a larger allocation would cause no disruption to Mathern or change the character of the settlement. The 60% affordable home requirement is too prohibitive.
Requested Change	No specific change requested, as above.
LPA Response	Noted, the comments made relate to a specific site allocation within the LDP. The LDP Policies and Proposals Map were adopted in February 2014 and as a consequence cannot be changed. The points raised are not issues that are relevant to consideration of the SPG but question the policies themselves which would be matters for any LDP review. The 60% affordable housing requirement on allocated sites in rural villages is not negotiable and this is set out in Policy S4 which requires 'at least' 60% to be affordable housing for local people in rural areas. Without the provision of 60% affordable housing there is no justification for releasing these sites and anticipated land values should reflect this accordingly.
Recommendation	No change necessary.
Respondent Number	80 Representation Number 1
Respondent Name	Rachael Bust
Respondent Organisation	The Coal Authority
Summary of Representation	No specific comments to make.
Requested Change	No change requested.
LPA Response	Comment noted.
Recommendation	No change necessary.

Respondent Number	165Representation Number1
Respondent Name	Tim Gent (Savills)
Respondent Organisation	Mabey Bridge
Summary of Representation	Definitions are used in the SPG that come from a number of sources, need to move away from conventional and narrow views of what qualifies as affordable housing. Recommend the SPG retains a flexible and open mind to what can or might qualify as affordable housing in the County. Suggest the list is extended to refer to other forms of housing which may over time qualify as affordable housing including affordable rent models and simple discounted sale properties which may be particularly appropriate for Monmouthshire.
Requested Change	As noted above.
LPA Response	It is considered that the Council needs to follow the definitions in TAN2, which sets out affordable housing policies for Wales, notwithstanding that other approaches may be acceptable under English planning policy. In any event, the greatest need for affordable housing in Monmouthshire if people on the housing waiting list are to be accommodated is for housing for social rent. Provision of tenure neutral housing as set out in the SPG provides the flexibility to also achieve Low Cost Home Ownership. The approaches suggested by the representor are not considered to be appropriate for Monmouthshire as they will not be meeting the Council's housing need.
Recommendation	No change.

Respondent Number	165	Representation Number	2		
Respondent Name	Tim Gent (Savills)				
Respondent Organisation	Mabey Bridge				
Summary of Representation	The use of general site densities to calculate default housing quotas for sites needs to be treated with caution, there may be reasons why some sites deliver lower or higher numbers, a fixed flat rate/general rule is not approporiate.				
Requested Change	No specific change requested.				
LPA Response	The point made by the representor is accepted. It is recognised that it would be unreasonable to require a higher percentage of affordable housing than that set out in LDP Policy S4 if there were good reasons to justify a development not achieving 30 dwellings per hectare. Policy S4, however, does require that the capacity of a development site will be based on an achievable density of 30 dwellings per hectare. This figure will still be used to establish whether or not a development achieves the threshold that requires affordable housing to be provided on site. It is accepted, however, that the percentage of affordable housing required should be based on the 'agreed' capacity of the site rather than the 'theoretical' capacity of 30 dph.				
Recommendation	Amend the	e relevant paragraphs of the SPG as follow	vs:		
	If the capacity of the site is 5 or more dwellings then the affordable housing required to be provided on site is calculated at 35% in Main Towns and Rural Secondary Settlements and 25% in Severnside settlements.				
	Should the development not be achieving 30 dwellings per hectare and it is considered that there is not a material non-compliance with Policy DES1 i) then the affordable housing requirement should be calculated on the agreed capacity of the site.				
	developme required to	ning how many affordable houses should ent site, the figure resulting from applying o the total number of dwellings will be rou nber (where half rounds up.)	g the proportion		

Respondent Number	165Representation Number3				
Respondent Name	Tim Gent (Savills)				
Respondent Organisation	Mabey Bridge				
Summary of Representation	Welcome the bullet points relating to viability at the top of page 10. They reflect the need for sites to be treated as individual projects which will be charged with meeting multiple planning objectives. The paragraph focuses on the percentage of affordable housing that will need to be considered in this assessment of viability. The type of homes proposed and price at which they are transferred could be just as important in some cases.				
Requested Change	No specific change requested.				
LPA Response	Comment noted.				
Recommendation	No change.				
Respondent Number	165Representation Number4				
Respondent Name	Tim Gent (Savills)				
Respondent Organisation	Mabey Bridge				
Summary of Representation	The preference for pepper potting in understandable but should be tempered. Provision should be made for different approaches to distribution.				
Requested Change	No specific change requested.				
LPA Response	It is considered that the principle of 'pepper-potting' is an important one. Nevertheless, there would be scope for flexibility in negotiating over design and layout if a developer argued a special justification. It is also recognised that the limit of 10 dwellings on a cluster of affordable homes may be overly restrictive and inflexible, particularly on a large scale development. It is recommended, therefore, that this figure be increased to 15.				
Recommendation	Amend the second sentence in the paragraph on Layout and Design in Section 4.4A to read				
	Properties for affordable housing will normally be in clusters of 6-15 units, depending on the overall size of the development.				

Respondent Number	165	Representation Number	5		
Respondent Name	Tim Gent (Savills)				
Respondent Organisation	Mabey Bridge				
Summary of Representation	The definitions of affordable housing listed in Section 6 should be left a little open ended to allow other forms of housing to qualify in order to help provide people in need into new homes.				
Requested Change	As noted above.				
LPA Response	It is considered that the Council needs to follow the definitions in TAN2, which sets out affordable housing policies for Wales, notwithstanding that other approaches may be acceptable under English planning policy. In any event, the greatest need for affordable housing in Monmouthshire if people on the housing waiting list are to be accommodated is for housing for social rent. Provision of tenure neutral housing as set out in the SPG provides the flexibility to also achieve Low Cost Home Ownership. The approaches suggested by the representor are not considered to be appropriate for Monmouthshire as they will not be meeting the Council's housing need.				
Recommendation	No change.				

Respondent Number	165	Representation Number	6		
Respondent Name	Tim Gent (Tim Gent (Savills)			
Respondent Organisation	Mabey Bri	dge			
Summary of Representation	Concern with the requirement to build all affordable homes to DQR standard as this significantly increases the cost of provision and can reduce the amount of affordable housing a site can provide. Affordable homes could cover a larger area of the site and leaving less land for value generating development. Differentiation sits uneasily with a requirement for equality and similarity between affordable and market housing made elsewhere in the SPG. The DQR standard could remain as the objective/starting point but should not be enforced at all costs for all affordable housing.				
Requested Change	No specifi	c change requested.			
LPA Response	(which is w appropriat because a that it can as materia demonstra on viability renegotiat	lered essential that DQR is achieved on ne what the Council requires to meet its hous te design, space standards and quality of a affordable home is larger than a market not be indistinguishable in terms of its ext als and elevational treatment. Should deve ate that the requirement for DQR would h y then the percentage affordable housing ted (as allowed for in LDP Policy S4, which equirements are 'subject to appropriate vi	ing need) to achieve new homes. Just home does not mean ernal appearance, such elopers be able to ave an adverse impact requirement can be states that the 35%		
Recommendation	No change	2.			

Respondent Number	165Representation Number7
Respondent Name	Tim Gent (Savills)
Respondent Organisation	Mabey Bridge
Summary of Representation	The 42% level of ACG proposed has the potential to cancel out substantial value with the price secured for the property failing to cover basic costs resulting in a double deduction - with one coming from less income generated from the whole development to pay for opening up and the second being an actual loss on the build of affordable accommodation. Recent examples from within the County indicate that a more flexible approach to %ACG is necessary and acceptable, starting at a relativley low level for social rented but then increasing for Low Cost Home Ownership and increase again for intermediate properties. Cannot see the justification for a figure of 42% and suggest the SPG should not identify a single figure. Flexibility is vital if sites are to deliver affordable housing. Sites such as Fairfield Mabey require a flexible approach. Suggest the maximum/minimum ACG % figures are removed or a more explicit reference is provided to these rates in the two bullet points at the top of page 10.
Requested Change	As noted above.
LPA Response	The greatest need for affordable housing in Monmouthshire if people on the housing waiting list are to be accommodated is for housing for social rent. The maximum that an RSL can afford to pay based on the rental income they would receive from the properties is 42% of Welsh Government Acceptable Cost Guidance (ACG). Whilst the developer would receive a higher percentage of ACG for Intermediate Rent, this would not be meeting housing need in Monmouthshire. It is considered essential that the 42% of ACG transfer rate remains in order to meet housing need in Monmouthshire. Should developers be able to demonstrate that this would have an adverse impact on viability then the percentage affordable housing requirement can be renegotiated (as allowed for in LDP Policy S4, which states that the 35% and 25% requirements are 'subject to appropriate viability assessment). Further text will be added to paragraph 6.3.5 (new paragraph 5.3.4) to provide justification for the 42% transfer rate.
Recommendation	Amend paragraph 6.3.5 (new number 5.3.4) to read: 5.3.4 The financial arrangements for the transfer of completed affordable housing units from the developer to the RSL are to be calculated using the current Acceptable Cost Guidance rates published by the Welsh Government's Housing Directorate. The percentage that the RSL can afford to pay, based on the rental income they would receive for the properties, is 42% of ACG. This leaves the landowner/developer to fund the 58% which in the past would have been covered by Social Housing Grant. The developer will then be expected to sell the properties to the RSL at this percentage rate. (This percentage rate does not apply to units delivered under Policy SAH11).

Respondent Number	165	Representation Number	8		
Respondent Name	Tim Gent (Savills)				
Respondent Organisation	Mabey Bri	Mabey Bridge			
Summary of Representation		Recommend the list of RSLs is removed or extended and is not imposed by the Council as suggested. This is at odds with national planning policy guidance.			
Requested Change	As noted a	As noted above.			
LPA Response	It is accepted that the Council cannot insist that a developer works with a specific RSL. There are sound reasons, however, for the Council's preference for working with the RSLs that are zoned for Monmouthshire. It is recommended therefore that paragraph 6.3.4 is deleted but that it is replaced by a more neutral wording. Paragraph 6.9 should also be amended for clarity.				
Recommendation	Replace pa	aragraph 6.3.4 (new number 5.6.3) with	the following:		
	The Council has a long term commissioning partnership with RSLs to secure the strategic provision of all types of housing accommodation. This covers minimum standards of service in management terms, allocation of Social Housing Grant, specialisms of the Housing Associations and the long-term allocation of housing sites. The Council's preference is for developers to work with RSLs zoned by the Welsh Government for developing in Monmouthshire and it will normally allocate each site to its preferred RSL on the basis of the RSL's development capacity, other properties in the area, rental levels and other relevant issues. Should there be a need for specialist/purpose built disabled housing, for example, and an element of social housing grant was required the Council would only be able to allocate grant to a zoned RSL.				
	Amend pa	ragraph 6.9 (new paragraph 5.12) to re	ad:		
	There are currently three Registered Social Landlords zoned by the Welsh Government to operate within Monmouthshire. These are:				
	Mo	in Homes nmouthshire Housing Association Seren Group			
	It should be noted that whilst these are the current zoned RSL partners in Monmouthshire, changing circumstances might result in the Council fostering different partnership links in the future and seeking approval from Welsh Government.				

Respondent Number	165	Representation Number	9		
Respondent Name	Tim Gent	Tim Gent (Savills)			
Respondent Organisation	Mabey Bri	Mabey Bridge			
Summary of Representation		Recommend implications of neutral tenure are explained, it is difficult to predict or see what financial impact this could have.			
Requested Change	As noted	above.			
LPA Response	requireme will be dea	Amendments are suggested to add some additional explanation to the requirements for neutral tenure. Any viability implications arising from this will be dealt with on a site by site basis. A definition of neutral tenure is provided in paragraph 6.2 Types of Affordable Housing.			
Recommendation	Amend pa	ragraph 6.3.5 (new number 5.3.4) t	o read:		
	5.3.4 The financial arrangements for the transfer of completed affordable housing units from the developer to the RSL are to be calculated using the current Acceptable Cost Guidance rates published by the Welsh Government's Housing Directorate. The percentage that the RSL can afford to pay, based on the rental income they would receive for the properties, is 42% of ACG. This leaves the landowner/developer to fund the 58% which in the past would have been covered by Social Housing Grant. The developer will then be expected to sell the properties to the RSL at this percentage rate. (This percentage rate does not apply to units delivered under Policy SAH11).				
Respondent Number	165	Representation Number	10		
Respondent Name	Tim Gent	(Savills)			
Respondent Organisation	Mabey Bri	Mabey Bridge			
Summary of Representation	Recommend provision is made for decisions on affordable housing in full context of what each site is expected to deliver and the other dividends that development will deliver.				
Requested Change	As noted above.				
LPA Response	Comment noted. Each development will be assessed on its merits on a site by site basis. LDP Policy S7 does state that affordable housing will be given priority over other planning obligation requirements, once the infrastructure necessary to bring the site forward has been taken into account.				
Recommendation	No change	2.			

Respondent Number	184Representation Number1			
Respondent Name	Christopher Knock (Agent)			
Respondent Organisation	Llangibby Estate			
Summary of Representation	In main villages set out in Policy S1 for 3 or more dwellings, 60% affordable housing is too high and will restrict development.			
Requested Change	No specific change requested.			
LPA Response	Noted, the LDP Policies were adopted in February 2014 and as a consequence cannot be changed. The draft SPG does however contain a specific section (4.4 D) relating to other sites in Main Villages, particularly small infill plots. The 60% affordable housing requirement on allocated sites in rural villages is not negotiable and this is set out in Policy S4 which requires 'at least' 60% to be affordable. The sole purpose for allocating these sites is to provide affordable housing for local people in rural areas. Without the provision of 60% affordable housing there is no justification for releasing these sites and anticipated land values should reflect this accordingly.			
Recommendation	No change necessary.			
Respondent Number	1380Representation Number1			
Respondent Name	Mrs Lynne Morgan			
Respondent Organisation				
Summary of Representation	Concerned by emphasis given to affordable housing by the Council. Suggests priority should be placed on infrastructure, schools, hospitals and roads to which problems will be exacerbated with increased housing. Notes funds should be directed to these areas in preference to social housing. Refers to traffic problems in Chepstow.			
Requested Change	No specific change requested.			
LPA Response	Comment noted. The provision of affordable housing is a major priority of the Council and as such it is important for documents such as the SPG to provide clear guidance on how LDP policies and the planning system can improve the supply of affordable housing for local people.			
Recommendation	No change necessary.			

Respondent Number	2030 Representation Number 1			
Respondent Name	Mr G Howells			
Respondent Organisation				
Summary of Representation	Desperate Need for Social Housing, particularly 1 bed flats. Should be high priority particularly for under 35s.			
Requested Change	No change requested			
LPA Response	Comment noted.			
Recommendation	No change necessary.			
Respondent Number	2862Representation Number1			
Respondent Name	Simon Tofts			
Respondent Organisation	Blue Cedar Homes			
Summary of Representation	Support the need to seek affordable housing from new developments but suggest off site contributions could be used as an alternative to on site provision in relation to developments that address needs such as retirement housing. State C3 Sheltered/Retirement Housing should be exempt from providing on site affordable housing as higher building costs and a longer selling period make retirement housing less viable than new homes in general. Purchasers are often 'downsizing' from large family homes. This frees up fammily housing needed by younger families.			
Requested Change	C3 sheltered/retirement housing should be explicitly exempt from providing on-site affordable housing.			
LPA Response	Paragraph 6.6 recognises that on-site provision of affordable homes can be difficult in sheltered retirement housing schemes because of management issues and puts forward the option of making off-site financial contributions for affordable housing. It is recognised that there are viability issues with sheltered housing schemes and it is suggested that an additional paragraph be added to acknowledge this.			
Recommendation	Add new paragraph 5.7:			
	It is recognised that some specialist housing schemes such as Sheltered Housing may be challenging to deliver and any affordable housing contribution would be subject to viability. Should it be necessary the Council will commission an independent viability assessment.			

Respondent Number	2883 Representation Number	1		
Respondent Name	Mark Harris			
Respondent Organisation	Home Builders Federation			
Summary of Representation	 In relation to small sites financial contribution further clarification is required on: (1.1) Residual Value calculation, has any account been taken on the different values achieved across the borough? (1.2) Details of when the financial contribution is to be paid is required. Suggest that if it is required upfront/prior to sale/occupation the contribution would have to be borrowed. Question whether a small scale builder could borrow at this stage of the development. (1.3) Details of how and on what the money will be spent is required to provide confidence and justification of its requirement. 			
Requested Change	Details required on when the contribution will be rebeat be spent.	equired and how it will		
LPA Response	 (1.1)The commuted sum calculator can be used for Monmouthshire. It also allows the user to input sch these are available. (1.2)Concerns regarding potential cash flow issues for recognised. The Council is content to adopt a flexib circumstances. It is recommended that an additionant to clarify this. (1.3) The money raised through affordable housing spent in the housing market area in which the dever recommended that an additional paragraph be add 	eme specific values if for small businesses are le approach in such al paragraph be added contributions will be lopment is located. It is		
Recommendation	Add the following paragraphs: Commuted sums will be liable to be paid on complete a percentage of units on site. This is normally 70% negotiation should viability considerations make the Commuted sums gathered by the Council will be use housing in the Housing Market Area (HMA) from with The map below shows the three HMAs in Monmour	but will be open to at necessary. ed to deliver affordable hich they are collected.		

Respondent Number	2883	Representation Number	2		
Respondent Name	Mark Harris				
Respondent Organisation	Home Build	Home Builders Federation			
Summary of Representation	provision c particularly this would	With reference to paragraph 6.3.4, flexibility should be allowed for provision on site for a developer to choose their preferred RSL partner particularly where no grant is involved. The LPA should not impose a RSL as this would be contrary to national guidance set out in TAN2. There should be flexibility to agree use of a non-zoned RSL with regard to specialist provision.			
Requested Change	No specific	change required.			
LPA Response	It is accepted that the Council cannot insist that a developer works with a specific RSL. There are sound reasons, however, for the Council's preference for working with the RSLs that are zoned for Monmouthshire. It is recommended therefore that paragraph 6.3.4 is deleted but that it is replaced by a more neutral wording. Paragraph 6.9 should also be amended for clarity.				
Recommendation	Replace pa	ragraph 6.3.4 (new number 5.3.3) with th	ne following:		
	the strateg minimum s Housing Gr allocation o work with Monmouth on the basi area, renta specialist/p social hous	il has a long term commissioning partner tic provision of all types of housing accom- standards of service in management term rant, specialisms of the Housing Associati of housing sites. The Council's preference RSLs zoned by the Welsh Government for ashire and it will normally allocate each s is of the RSLs development capacity, othe il levels and other relevant issues. Should burpose built disabled housing, for examp- sing grant was required the Council would ant to a zoned RSL.	nmodation. This covers as, allocation of Social ons and the long-term e is for developers to r developing in ite to its preferred RSL er properties in the d there be a need for ole, and an element of		
	Amend par	ragraph 6.9 (new number 5.12) to read:			
	There are currently three Registered Social Landlords zoned by the Welsh Government to operate within Monmouthshire. These are:				
	Mor	in Homes nmouthshire Housing Association Seren Group			
	Monmouth fostering d	be noted that whilst these are the current nshire, changing circumstances might res ifferent partnership links in the future an h Government.	ult in the Council		

Respondent Number	2883Representation Number3			
Respondent Name	Mark Harris			
Respondent Organisation	Home Builders Federation			
Summary of Representation	Paragraph 4.4 (A) sub paragraph 2 stating 'check the site area and estimate the capacity of the site based on an assumed achievable density of 30 dwellings per hectare' should be changed. The site area should be based on net hectares and not gross hectares. Some flexibility should be considered around the 30dpha figure for example on heavily constrained or higher density brown field sites. Object to statement that 30dpha will be used for calculating affordable housing requirement where a development does not achieve this density, needs more flexibility.			
Requested Change	Suggest the wording be changed to 'Establish the net site area and calculate the capacity of the site based on an assumed achievable density of 30 dwellings per hectare'			
LPA Response	Subsequent paragraphs explain that the calculation will be based on net density, but it is agreed that that the amendment suggested by the representor would be helpful in providing further clarity.			
	With regard to point regarding flexibility in determining affordable housing requiremetns rather than relying on the flat rate of 30 dph, it is recognised that it would be unreasonable to require a higher percentage of affordable housing than that set out in LDP Policy S4 if there were good reasons to justify a development not achieving 30 dwellings per hectare. Policy S4, however, does require that the capacity of a development site will be based on an acheivable density of 30 dwellings per hectare. This figure will still be used to establish whether or not a development achieves the threshold that requires affordable housing to be provided on site. It is accepted, however, that the percentage of affordable housing required should be based on the 'agreed' capacity of the site rather than the 'theoretical' capacity.			
Recommendation	Amend the second paragraph of 4.4(A) to read:			
	Establish the net site area and calculate the capacity of the site based on an assumed achievable density of 30 dwellings per hectare.			
	Amend further paragraphs of Section 4.4(A) as follows:			
	If the capacity of the site is 5 or more dwellings then the affordable housing required to be provided on site is calculated at 35% in Main Towns and Rural Secondary Settlements and 25% in Severnside settlements.			
	Should the development not be achieving 30 dwellings per hectare and it is considered that there is not a material non-compliance with Policy DES1 i) then the affordable housing requirement should be calculated on the agreed capacity of the site.			
	In determining how many affordable houses should be provided on a development site, the figure resulting from applying the proportion			

required to the total number of dwellings will be rounded to the nearest whole number (where half rounds up.)

Respondent Number	2883 Representation Number	4	
Respondent Name	Mark Harris		
Respondent Organisation	Home Builders Federation		
Summary of Representation	The section on viability testing needs to include advice independent disupute resolution process would work cannot be reached, suggest wording that allows for a both sides.	k where agreement	
Requested Change	As noted above.		
LPA Response	If the Council has concerns regarding viability eviden developers it will appoint its own consultants to verif that any disagreements could be resolved through ne discussion. If the Council cannot accept the develope could result in a refusal of a planning application and be determined by a Planning Inspector on appeal. It is approprite to introduce a third party dispute resoluti	fy. It would be hoped egotiation and er's figures then this the matter could then is not considered	
Recommendation	No change.		

Respondent Number	2883Representation Number5			
Respondent Name	Mark Harris			
Respondent Organisation	Home Builders Federation			
Summary of Representation	 (1)Need clarity on what the financial contributions relate to in the model examples of calculations in 4.4 section B. It is not clear if the final calculation is per dwelling or per scheme. Taking the first example on page 11 the scheme without the affordable contribution would now make a profit of £82,000 of which £53,625 would now be the affordable contribution leaving a profit of £29,175 or £14,587 per property. (2)Seek clarification that the figures used are taken from information gathered from small house builders rather than national developers as it is the small house builders of below 5 units that will be affected by the calculation. 			
Requested Change	Further clarification sought as noted above.			
LPA Response	 (1)The contribution set out in the example is per scheme not per dwelling. The figures used by the representor are incorrect and based on a misunderstanding. The commuted sum calculator includes a developer return of 20% in its calculations. In the example this is 20% of the market value or £36,000 per maket dwelling. It is accepted, however, that the wording of the examples in not clear and they will be re-written to try and avoid such misunderstanding. (The examples also reduce the amounts paid to the developer by 'on costs of 9%' This is an error and would not be applied in practice. In addition the Welsh Government Acceptable Cost Guidance figures have been updated. The examples, therefore, will be amended accordingly). (2)The developer return and marketing costs used are those agreed for the viability testing used to inform the affordable housing policy in the LDP. However, the calculator allows for variation in developer return and marketing costs if this can be justified by evidence. 			
Recommendation	The model examples to be amended to provide greater clarity, remove the reference to 'on-costs of 9%' and update the ACG figures.			

Respondent Number	2883	Representation Number	6
Respondent Name	Mark Harı	ris	
Respondent Organisation	Home Bui	Iders Federation	
Summary of Representation	'pepper po be to prov	n to layout and design on page 10, question otting' would work in a flatted scheme, w vide all in one block, or an area of a block ture management and transfer to a RSL.	here preference would
Requested Change	No specifi	c change requested.	
LPA Response	provision keeping w that the p there wou a develop of 10 dwe and inflex	is not considered to be applicable to Mo of large blocks of flats would not be appr with the rural nature of the County's rural rinciple of 'pepper-potting' is an importa ald be scope for flexibility in negotiating of er argued a special justification. It is also llings on a cluster of affordable homes m ible, particularly on a large scale develop nded, therefore, that this figure be increas	opriate as not in towns. It is considered nt one. Nevertheless, over design and layout if recognised that the limit ay be overly restrictive ment. It is
Recommendation		e second sentence in the paragraph on L 4A to read	ayout and Design in
		s for affordable housing will normally be g on the overall size of the development.	in clusters of 6-15 units,

Respondent Number	2883Representation Number7
Respondent Name	Mark Harris
Respondent Organisation	Home Builders Federation
Summary of Representation	 (1)Suggest paragraph 6.3.1 contradicts 6.3 in relation to being built to DQR standard yet indistinguishable from private properties. Due to size differences and external layout requirements these will always look different to other private properties. It is understood that DQR compliance is only required if WG social housing grant is used in the scheme, suggest wording is amended to take account of this. (2)Para 6.3.2 says the same as 6.3.1 but states DQR only applies to social rented, need to clarify which paragraph is correct.
Requested Change	As noted above.
LPA Response	 (1)It accepted that it is not a WG requirement to achieve its Design Quality Standard (DQR) if social housing grant is not being used. It is considered essential, however, that DQR is achieved on neutral tenure properties to achieve appropriate design, space standards and quality of new homes. Just because an affordable home is larger than a market home this does not mean that it cannot be indistinguishable in terms of its external appearance, such as materials and elevational treatment. (2) It is recognised that the way in which the draft SPG is written has potential for causing confusion, which appears to be the case in relation to this part of the representation. Paragraph 6.3.2 only deals with rural housing sites allocated under Policy SAH11. It is proposed, therefore, to rewrite this section of the SPG to deal with SAH11 affordable housing under a separate heading. All general affordable housing will be required to be built to DQR standards and be neutral tenure. More flexibility will be offered in relation to SAH11 sites because of the more difficult viabililty issues. If intermediate housing products are provided on SAH11 sites the standard of construction would not necessarily be DQR but would be negotiated to a standard agreed by the Council and its RSL partners.
Recommendation	Rearrange section 6 (new section 5) and add a new paragraph 5.10:
	5.10 Affordable housing delivered under Policy SAH11
	5.10.1 Affordable housing delivered under Policy SAH11 will be a mix of social rented units and intermediate housing depending on the local need identified by the Council. All units for social rent will be constructed to Welsh Government Design Quality Requirements, which includes Lifetime Homes. Intermediate housing will be constructed to a standard agreed by the Council and their RSL partners.
	5.10.2 Affordable housing delivered under Policy SAH11 will be transferred to the Council's preferred RSL at 38% of Welsh Government ACG for social rented units, 50% of ACG for low cost home ownership units and 60% of ACG for intermediate rent units.

Respondent Number	2883Representation Number8				
Respondent Name	Mark Harris				
Respondent Organisation	Home Builders Federation				
Summary of Representation	Paragraphs 6.3.5 and 6.3.6 specify different values at which different types of properties will be transferred to RSL, 42% is commonly used but other % figures are also used. There is no cost assigned to tenure neutral properties although paragraph 6.5 states this is the preferred choice. Question how this enables developers to take account of the cost of delivering affordable. Is it possible for the document to provide a cost for the tenure neutral option?				
Requested Change	As noted above.				
LPA Response	General affordable housing and Policy SAH11 affordable housing (rural village sites where the viability issues are more pressing because of the 60% requirement) are treated differently in terms of the qualilty standards required and the amounts paid to the developer. It is recognised that the way in which the draft SPG is written has potential for causing confusion, which appears to be the case in relation to this representation. It is proposed, therefore, to re-write this section of the SPG to deal with SAH11 affordable housing under a separate heading. All general affordable housing will be required to be built to DQR standards and be neutral tenure. Developers will then transfer the affordable housing to RSLs at 42% of Acceptable Cost Guidance. More flexibility will be offered in relation to SAH11 sites because of the more difficult viabilility issues.				
Recommendation	 Rearrange section 6 (new section 5) and add a new paragraph 5.10: 5.10 Affordable housing delivered under Policy SAH11 5.10.1 Affordable housing delivered under Policy SAH11 will be a mix of social rented units and intermediate housing depending on the local need identified by the Council. All units for social rent will be constructed to Welsh Government Design Quality Requirements, which includes Lifetime Homes. Intermediate housing will be constructed to a standard agreed by the Council and their RSL partners. 5.10.2 Affordable housing delivered under Policy SAH11 will be transferred to the Council's preferred RSL at 38% of Welsh Government ACG for social rented units, 50% of ACG for low cost home ownership units and 60% of ACG for intermediate rent units. 				

Respondent Number	2883	Representation Number	9		
Respondent Name	Mark Harri	Mark Harris			
Respondent Organisation	Home Build	ders Federation			
Summary of Representation		Paragraph 7.3 should refer to the fact that a unilateral undertaking may also be an option if only a monetary contribution is required.			
Requested Change	As noted al	bove.			
LPA Response	Agreed				
Recommendation	Add an adc paragraph	litional sentence to the last paragraph of 6.3)	paragraph 7.3 (new		
	contributio agreement is entered i	ral undertaking may also be an option if o on is required. This is a simplified version , which is relatively quick and straightfor into by the landowner and any other part clopment site.	of a planning ward to complete, and		
Respondent Number	2883	Representation Number	10		
Respondent Name	Mark Harri	S			
Respondent Organisation	Home Build	ders Federation			
Summary of Representation	Agree with paragraph 7.2.2 and actually encourage the Council to declare this mix earlier in the process in order for the purchaser to agree a land value which accounts for the exact Councils affordable requirement prior to sale. This would reduce negotiations that often occur during s.106 stage. Some flexibility is still needed to take account of changes in the layout and mix of houses which may occur through the detailed planning stage.				
Requested Change	No specific	change requested.			
LPA Response	Comment noted. The viability implications of the required mix are recognised.				
Recommendation	No change.				

Respondent Number	2884	Representation Number	1			
Respondent Name	Emyr Davi	Emyr Davies				
Respondent Organisation	Redrow Ho	omes (South Wales) Ltd				
Summary of Representation	Section 4.4A, fourth paragraph on page 9 states 'Should the development not be achieving 30 dwellings per hectare The affordable housing requirement should be based on the theoretical capacity of the site rather than the actual number of dwellings applied for'. Suggest this is not appropriate and is unnecessary as while 30dpha may be an average for new build in Monmouthshire every application has to be assessed on its merits and taking into account of the character and existing built form of an area for example. There appears to be no justification for deviating from agreeing a fixed percentage for affordable housing products on site. Applications cannot be assessed on what could theoretically be delivered on a site but only on what is actually proposed and on its merits.					
Requested Change	No specifc	change requested.				
LPA Response	would be u housing th justify a de however, o based on a still be use threshold accepted, should be	made by the representor is accepted. It is unreasonable to require a higher percenta an that set out in LDP Policy S4 if there we evelopment not achieving 30 dwellings pe does require that the capacity of a develop an achievable density of 30 dwellings per h do establish whether or not a development that requires affordable housing to be pro- however, that the percentage of affordab based on the 'agreed' capacity of the site al' capacity.	age of affordable ere good reasons to r hectare. Policy S4, pment site will be hectare. This figure will ent achieves the ovided on site. It is le housing required			
Recommendation	Amend the	e relevant paragraphs of the SPG as follow	/S:			
	housing re	city of the site is 5 or more dwellings ther quired to be provided on site is calculated Secondary Settlements and 25% in Severn	d at 35% in Main Towns			
	Should the development not be achieving 30 dwellings per hectare considered that there is not a material non-compliance with Policy then the affordable housing requirement should be calculated on th agreed capacity of the site.					
	developme required to	ning how many affordable houses should ent site, the figure resulting from applying o the total number of dwellings will be rou nber (where half rounds up.)	the proportion			

Respondent Number	2884	Representation Number	2		
Respondent Name	Emyr Davi	es			
Respondent Organisation	Redrow H	Redrow Homes (South Wales) Ltd			
Summary of Representation	in partner and that if	Refer to paragraph 6.3.4 'The Council will identify a preferred RSL to work in partnership with the developer' noting this is not considered reasonable and that if an RSL and a developer choose to work together to deliver what is required by a planning permission then this has to be acceptable.			
Requested Change		is paragraph is removed as it is cl 6.9 of the Councils preferences t			
LPA Response	specific RS preference is recomm replaced b	ted that the Council cannot insist SL. There are sound reasons, howe e for working with the RSLs that a pended therefore that paragraph by a more neutral wording. Paragr for clarity.	ever, for the Council's re zoned for Monmouthshire. It 5.3.4 is deleted but that it is		
Recommendation	Replace pa	aragraph 6.3.4 (new number 5.3.3	3) with the following:		
	the strates minimum Housing G allocation work with Monmout on the bas area, rents specialist/ social hou	cil has a long term commissioning gic provision of all types of housin standards of service in manageme rant, specialisms of the Housing A of housing sites. The Council's pr RSLs zoned by the Welsh Govern hshire and it will normally allocat sis of the RSL's development capa al levels and other relevant issues purpose built disabled housing, fo sing grant was required the Coun rant to a zoned RSL.	g accommodation. This covers ent terms, allocation of Social Associations and the long-term reference is for developers to ment for developing in e each site to its preferred RSL city, other properties in the . Should there be a need for or example, and an element of		
	Amend pa	ragraph 6.9 (new number 5.12) to	o read:		
		currently three Registered Social ent to operate within Monmouths			
	Мо	lin Homes nmouthshire Housing Association Seren Group			
	Monmout fostering o	be noted that whilst these are the hshire, changing circumstances m different partnership links in the f h Government.	ight result in the Council		

Respondent Number	2884	Representation Number	3
Respondent Name	Emyr Davie	25	
Respondent Organisation	Redrow Ho	omes (South Wales) Ltd	
Summary of Representation	application disciplinary would also pre applica	chart (page 21) it would be useful to clari discussions with the LPA that these will b r nature. Representatives from other relev be present and developers will not be exp tion meetings solely to discuss affordable ther meetings to meet with other department	e of a multi- vant departments vected just to set up housing requirements
Requested Change		rding to provide clarity that pre applicatio be solely related to affordable housing.	n discussions will not
LPA Response	-	e pre-application process can include othe biodiversity, depending on the level of ser	
Recommendation	Amend firs process.	t box in the flow chart on page 21 to clarif	y the pre-application

Respondent Number	2885	Representation Number	1
Respondent Name	Simon Coc	pp (Nathanial Lichfield & Partners)	
Respondent Organisation	Bovis Hom	es	
Summary of Representation	30dpha on in that the above the reasoning possible to content it density sho provision. developme density can would be h	of paragraph 4.4 relates to the minin the basis of the theoretical capacity of actual affordable housing requirement 25% or 35% figures contained in Poicy behind the assumed density of 30dph or achieve this level of development on does not conflict with the requirement ould not be 30dpha for its assessment The SPG does not provide any indication ent density of 30dpha will be applied in the be achieved on site, rather it would based upon the 'total number of dwell ach is inconsistent that could have sign	of the site has implications int might be substantially y S4. Understand the a though it might not be all sites. If the Council is its of DES1 the theoretical of affordable housing ion that the assumed in the event that a higher be expected that the yield lings on the site'. Suggest
Requested Change	the afforda dwellings t Underline	nd the 4th paragraph of page 9 of the able housing requirement be based or to be provided on site in every case w the importance of ensuring that the re re subject to an assessment of viabilit	n the actual number of here this is known. equirements set out in
LPA Response	would be a housing th justify a de however, a based on a still be use threshold accepted, should be	made by the representor is accepted. unreasonable to require a higher perce an that set out in LDP Policy S4 if ther evelopment not achieving 30 dwellings does require that the capacity of a dev an achievable density of 30 dwellings p of to establish whether or not a develo that requires affordable housing to be however, that the percentage of affor based on the 'agreed' capacity of the al' capacity.	entage of affordable e were good reasons to s per hectare. Policy S4, velopment site will be per hectare. This figure will opment achieves the e provided on site. It is rdable housing required
	necessity t	ered, however, that no change is requ to be aware of viability issues as this is he two bullet points at the top of page	sufficiently covered in the
Recommendation	Amend the	e relevant paragraphs of the SPG as fo	llows:
	housing re	city of the site is 5 or more dwellings quired to be provided on site is calcul Secondary Settlements and 25% in Se	ated at 35% in Main Towns
	considered then the a	e development not be achieving 30 dw d that there is not a material non-com ffordable housing requirement should pacity of the site.	pliance with Policy DES1 i)
	In determi	ning how many affordable houses sho	ould be provided on a

development site, the figure resulting from applying the proportion required to the total number of dwellings will be rounded to the nearest whole number (where half rounds up.)

Respondent Number	2885 Representation Number	2
Respondent Name	Simon Coop (Nathanial Lichfield & Partners)	
Respondent Organisation	Bovis Homes	
Summary of Representation	Section (B) of paragraph 4.4 provides guidance for affordable housing on small sites. This raise issues that do not appear to have been fully ad indication is provided of when the financial cor required, it is assumed this would be prior to th the open market properties which would create of the Council's viability assessment should be be fully understood. Concerned the implication potential for small sites to come forward and for work in Monmouthshire, increasing the burder meet the identified need for affordable housing evidence that the viability position would be ar builders.	is a number of viability dressed in the SPG. No ntribution would be ne completion and sale of e cashflow issues. Evidence provided so the impact can as of this may reduce the or small scale developers to n on larger developments to g in the County. There is no
Requested Change	No change requested, evidence should howeve Council's viability assessment.	er be provided of the
LPA Response	Concerns regarding potential cash flow issues f recognised. The Council is content to adopt a fl circumstances. It is recommened that an additi clarify this.	exible approach in such
Recommendation	Add new paragraph:	
	Commuted sums will be liable to be paid on co a percentage of units on site. This is normally negotiation should viability considerations mak	70% but will be open to

Respondent Number	2885	Representation Number	3				
Respondent Name	Simon Coo	Simon Coop (Nathanial Lichfield & Partners)					
Respondent Organisation	Bovis Horr	nes					
Summary of Representation	Bovis Homes consider the minimum of 60% affordable housing in Main Villages an appropriate mechanism for rural parts of the County, this should however be subject to viability and a reduced level should be permitted where the delivery of a scheme would otherwise be compromised. Abnormal costs are recognised in the SPG although it states there is no intention to use financial subsidy to support such sites, albeit stating that this is to be reviewed. There is concern that the Council has failed to appreciate that the key challenge can often relate to an inability of the Gross Development Value (GDV) to sustain the high land values that are being sought, particularly when viewed in context of other development costs. Additional costs should not be taken off land value as the owner may no longer be prepared to sell.						
Requested Change	that the u	til's minimum land value must be set at a se of subsidy or relaxation of targets sho livery where costs are not supported by (uld be considered to				
LPA Response	is not neg 60% to be provide af provision these sites question of by case ba a site com financial s Social Hou reviewed provided of then intro	ffordable housing requirement on alloca otiable and this is set out in Policy S4 whi affordable. The sole purpose for allocati fordable housing for local people in rural of 60% affordable housing there is no jus and anticipated land values should reflect of potential 'abnormal' costs will be taken usis in considering specific viablity issues ing forward. Initially, however, there is no ubsidy to support 60% affordable housin using Grant available is extremely limited after the first sites have been developed of the values at which land is changing had duce an expected minimum land value, w t in financial subsidy being made available ard.	ich requires 'at least' ng these sites is to I areas. Without the stification for releasing ect this accordingly. The into account on a case that may be preventing to intention to use g sites as the amount of . The situation will be and an indication ands. The Council may which, if not achieved,				
Recommendation	No change	2.					

Respondent Number	2885 Representation Number 4
Respondent Name	Simon Coop (Nathanial Lichfield & Partners)
Respondent Organisation	Bovis Homes
Summary of Representation	The issue of land prices is only raised in the SPG in relation to allocated sites in main villages. Reasonable assumptions in relation to all costs including land should be taken into account throughout in assessing the level of affordable housing that can be sustained as part of a particularl development.
Requested Change	No specific change is requested.
LPA Response	It is considered that no change is required in relation to the necessity to be aware of viability issues as this is sufficiently covered in the SPG (e.g. the two bullet points at the top of page 10)
Recommendation	No change.
Respondent Number	2885Representation Number5
Respondent Name	Simon Coop (Nathanial Lichfield & Partners)
Respondent Organisation	Bovis Homes
Summary of Representation	An open book approach on testing of viability is welcomed although this must be appraised in a reasonable manner. Concern regarding the 4th para on Page 11 relating to how the calculator works, noting it does not reflect that affordable houses are subject to more stringent policy requirements impacting on the relative build costs for both market and affordable houses.
Requested Change	No specific change requested.
LPA Response	The assumption that the calculator works on the basis that the cost of building a market home is similar to the cost of an affordable home actually works in the developer's favour as it is the higher cost that is taken into account in the model. In the light of the consultation responses, however, the Council is reviewing the space standards and use of DQR for non-grant-funded housing. This may have implications for the calculator and if so will be reported.
Recommendation	No change, depending on the results of further viability work.

Respondent Number	2885	Representation Number	6
Respondent Name	Simon Coo	op (Nathanial Lichfield & Partners)	
Respondent Organisation	Bovis Horr	nes	
Summary of Representation	identifies of costs for substantia	ty implications of neutral tenure are unc different transfer values for different ter or neutral tenure. The variation between al and the implications should be set out is more acceptable, although further just	ures with no indication 38% and 60% of ACG is much more clearly. 42%
Requested Change	No specifi	c change requested.	
LPA Response	village site 60% requi required a way in wh which app proposed, affordable housing w tenure. De of Accepta	fordable housing and Policy SAH11 affor es where the viability issues are more pre- rement) are treated differently in terms and the amounts paid to the developer. If ich the draft SPG is written has potential bears to be the case in relation to this rep- therefore, to re-write this section of the e housing under a separate heading. All g ill be required to be built to DQR standar evelopers will then transfer the affordable able Cost Guidance. More flexibility will k es because of the more difficult viabililty	essing because of the of the quality standards t is recognised that the for causing confusion, presentation. It is SPG to deal with SAH11 eneral affordable rds and be neutral le housing to RSLs at 42% pe offered in relation to
Recommendation	Rearrange	e section 6 (new section 5) and add a new	v paragraph 5.10:
	5.10 Aff	ordable housing delivered under Policy S	SAH11
	social rent identified Welsh Gov Homes. Ir	Fordable housing delivered under Policy S and units and intermediate housing depe by the Council. All units for social rent w vernment Design Quality Requirements, intermediate housing will be constructed il and their RSL partners.	nding on the local need /ill be constructed to which includes Lifetime
	to the Cou rented uni	ordable housing delivered under Policy S Incil's preferred RSL at 38% of Welsh Gov its, 50% of ACG for low cost home owner termediate rent units.	vernment ACG for social

Respondent Number	2885	Representation Number	7				
Respondent Name	Simon Coo	Simon Coop (Nathanial Lichfield & Partners)					
Respondent Organisation	Bovis Hom	es					
Summary of Representation	remove fle level and n can partne	Refer to paragraph 6.3.4 noting the Council's identification of a RSL will remove flexibility from developers. As long as developers conform to the level and mix of affordable housing specified in the s.106 agreement they can partner with the RSL of their choice. Suggest this requirement conflicts with paragraph 12.4 of TAN2.					
Requested Change	No specific	change requested.					
LPA Response	specific RS preference is recomm	ed that the Council cannot insist that a of L. There are sound reasons, however, for for working with the RSLs that are zone ended therefore that paragraph 6.3.4 is y a more neutral wording. Paragraph 6.5 for clarity.	or the Council's ed for Monmouthshire. It deleted but that it is				
Recommendation	Replace pa	aragraph 6.3.4 (new number 6.3.3) with	the following:				
	the strateg minimum s Housing G allocation work with Monmouth on the bas area, renta specialist/ social hous	il has a long term commissioning partne gic provision of all types of housing accor- standards of service in management terr rant, specialisms of the Housing Associat of housing sites. The Council's preferen RSLs zoned by the Welsh Government for hshire and it will normally allocate each is of the RSLs development capacity, oth al levels and other relevant issues. Shou purpose built disabled housing, for exam- sing grant was required the Council wou ant to a zoned RSL.	mmodation. This covers ms, allocation of Social tions and the long-term ce is for developers to or developing in site to its preferred RSL her properties in the ld there be a need for nple, and an element of				
	Amend par	ragraph 6.9 (new number 6.12) to read:					
		currently three Registered Social Landlor nt to operate within Monmouthshire. T					
	Melin Homes Monmouthshire Housing Association The Seren Group						
	Monmoutl fostering d	be noted that whilst these are the currer hshire, changing circumstances might re lifferent partnership links in the future a h Government.	sult in the Council				

Respondent Number	2885	Representation Number	8
Respondent Name	Simon Coc	op (Nathanial Lichfield & Partners)	
Respondent Organisation	Bovis Hom	ies	
Summary of Representation	mix of affo neverthele	paragraph 6.3.3 relating to liaision with th ordable units prior to submission of an app ess be recognised that the mix can have a ent viability, this should be considered wh red mix.	lication. It should direct impact upon
Requested Change	No specific	c change requested.	
LPA Response	Comment recognised	noted. The viability implications of the rec d.	quired mix are
Recommendation	No change	2.	

Respondent Number	2886	Representation Number	1	
Respondent Name	Jason Price			
Respondent Organisation	Persimmon Homes			
Summary of Representation	Suggest the ACG value of 42% is substantially lower than the percentage utilised in neighbouring authorities (typically 50%) where benchmark rental values are significantly lower than could be achieved in Monmouthshire. Question the justification of the inclusion of 42% without worked examples/calculations justifying the use of this percentage, and its conformity with the guidance contained within PPW.			
Requested Change	No specific	change requested.		
LPA Response	the housin rent. The n income the Governme receive a h be meeting responden is a large c of ACG train Monmouth would have housing re which state appropriat	st need for affordable housing in Monmo g waiting list are to be accommodated is f naximum that an RSL can afford to pay ba ey would receive from the properties is 42 nt Acceptable Cost Guidance (ACG). Whils igher percentage of ACG for Intermediate g housing need in Monmouthshire. (With t's comment about adjoining authorities, ity with a range of needs). It is considered nsfer rate remains in order to meet housin shire. Should developers be able to demo e an adverse impact on viability then the quirement can be renegotiated (as allowe es that the 35% and 25% requirements ar e viability assessment). Further text will b paragraph 5.3.4) to provide justification f	for housing for social sed on the rental 2% of Welsh st the developer would e Rent, this would not regard to the Newport, for instance, l essential that the 42% ng need in onstrate that this percentage affordable ed for in LDP Policy S4, e 'subject to be added to paragraph	
Recommendation	Amend pai	ragraph 6.3.5 (new number 5.3.4) to read	:	
	housing un current Act Governme afford to p properties the 58% w Grant. The RSL at this	inancial arrangements for the transfer of o hits from the developer to the RSL are to b ceptable Cost Guidance rates published b nt's Housing Directorate. The percentage ay, based on the rental income that they , is 42% of ACG. This leaves the landowne hich in the past would have been covered e developer will then be expected to sell t percentage rate. (This percentage rate do under Policy SAH11).	e calculated using the y the Welsh that the RSL can would receive for the r/developer to fund by Social Housing he properties to the	

Respondent Number	2886Representation Number2			
Respondent Name	Jason Price			
Respondent Organisation	Persimmon Homes			
Summary of Representation	There is a danger the implications of the SPG could be viewed in isolation of the emerging Community Infrastructure Levy (CIL) Preliminary Draft Charging Schedule (PDCS), compounding the impact of affordable housing in Monmouthshire by placing significant additional costs of developers.			
Requested Change	No specific change requested.			
LPA Response	It is acknowledged that currently there is inconsistency between the requirements of the Affordable Housing SPG and the viability testing carried out in connection with CIL. Further viability testing is being carried out for CIL in order that the implications of the SPG can be fully considered.			
Recommendation	No change.			
Respondent Number	2886Representation Number3			
Respondent Name	Jason Price			
Respondent Organisation	Persimmon Homes			
Summary of Representation	Whilst affordable housing targets are subject to appropriate viability assessments, the methodology employed to assess viability utilises benchmark land values that do not accurately reflect the reality of housing development. The outcomes cannot be expected to provide developers with the comfort of knowing that it can be utilised as an effective tool for justifying a reduction in affordable housing provision where viability is an issue.			
Requested Change	No specific change requested.			
LPA Response	The benchmark land values were found sound at the LDP Examination, have been reviewed as part of the recent CIL viability study and will subsequenlty be tested in any CIL Examination. This is not a matter for consideration in relation to the SPG.			
Recommendation	No change.			

This page is intentionally left blank

Appendix C

Monmouthshire County Council Local Development Plan

Draft Affordable Housing Supplementary Planning Guidance

February 2016

Planning Policy Monmouthshire County Council County Hall, Rhadyr, Usk, Monmouthshire NP15 1GA Tel. 01633 644429

E-mail: planningpolicy@monmouthshire.gov.uk

CONTENTS

		Page
1.	Introduction	1
2.	The Affordable Housing Issue	1
3.	Affordable Housing Need in Monmouthshire	3
4.	Monmouthshire's Planning Policies on Affordable Housing	4
5.	Options for the Delivery of Affordable Housing	
6.	The Planning Application and Negotiation Process	
7.	Monitoring and Targets	

Contacts

Appendices

- 1. ACG Floor Areas
- 2. Build Your Own Affordable Home
- 3. Rural Housing Allocations Policy
- 4. Draft Standard Section 106 Agreement for Affordable Housing Financial Contributions
- 5. Extract from LDP Monitoring Framework
- 6. Examples of Affordable Housing Financial Contribution Calculations
- 7. Checklist for Assessing Affordable Housing Requirements

1. INTRODUCTION

- 1.1 This note is one of a series of Supplementary Planning Guidance (SPG) Notes that have been prepared to provide supporting information and advice on the implementation of the Council's development plan policies. The Notes are intended to offer clear guidance on the main considerations that will be taken into account by the Council when reaching decisions on planning applications and in this case how planning policy on affordable housing will be delivered in practice.
- 1.2 <u>Status</u>
- 1.2.1 This SPG is prepared in the context of the Monmouthshire County Council Adopted Local Development Plan (LDP), February 2014.
- 1.2.2 SPG supplements the Council's development plan, with only the policies contained in the development plan having the special status that Section 38 (6) of the Planning and Compulsory Purchase Act 2004 provides in the determination of planning applications. However, the Welsh Government (WG) advises that SPG may be taken into account as a material consideration in the determination of planning applications and appeals. Substantial weight will be afforded to SPG which derives out of and is consistent with the development plan (*Planning Policy Wales Edition 8, January 2016, para. 2.4*).

2. THE AFFORDABLE HOUSING ISSUE

- 2.1 A significant issue for Monmouthshire is the fact that house prices are high in relation to earnings so that there is a need for additional affordable housing in the County in both urban and rural areas, particularly for those that live and work here.
- 2.2 Affordability of housing is a concern throughout Wales. In October 2014 the average house price for Wales was £170,900 and the house price to earnings ratio was 6.2:1. For comparison, in Monmouthshire the average house price in October 2014 was £269,700 and the house price to earnings ratio was 7.2:1 (Source: Hometrack 30/10/2014).
- 2.3 These figures illustrate how difficult it is for local people to purchase their first homes or move into larger homes in the County when their family circumstances change. For those people who live and work in the County it is even more difficult, as local earnings are much lower than the average for Wales. In 2014, the median earnings for Monmouthshire residents were £578.00 per week, compared to the Wales median of £479.00 per week. However, the median earnings by workplace presents a different picture with people working in the County earning only £466.00 per week, much lower than the £473.00 per week figure for Wales as a whole (NOMIS 23/01/15).
- 2.4 Monmouthshire is a county which is subject to inward migration so there will continue to be strong demand for housing with subsequent pressure on

house prices. With local earnings unlikely to catch up with the Wales average for the foreseeable future, housing will remain at a level way above what local people can afford.

- 2.5 The planning system is seen as an increasingly important means of improving the supply of affordable housing for local people. Monmouthshire County Council recognises this and is keen to ensure that developers and local people have clear guidance on how its development plan policies and decisions on planning applications will operate and thereby contribute to one of the desired outcomes of the Council's Single Integrated Plan, namely 'We want people to live in homes that are affordable, appropriate and where people want to live'. The importance of providing affordable housing was also recognised by the Council's Strong Communities Select Committee, which produced the report 'A Place to call Home' in June 2011. The recommendations of this report provided the context in which the LDP affordable housing policies were prepared.
- 2.6 This SPG has been prepared in the context of the most recent WG planning policy on affordable housing contained in *Planning Policy Wales Edition 8*, January 2016 and Technical Advice Note 2 *Planning and Affordable Housing*, June 2006.

2.7 *Planning Policy Wales (PPW) Edition 8, January 2016*

- 2.7.1 *PPW* provides the overarching national strategic guidance with regards to land use planning matters in Wales. Paragraph 4.4.3 states that Local Planning Authorities should: 'Ensure that all local communities both urban and rural have sufficient good quality housing for their needs, including affordable housing for local needs and for special needs where appropriate, in safe neighbourhoods.'
- 2.7.2 The housing section of *PPW* (paragraph 9.1.2) seeks the promotion of sustainable mixed tenure communities. It states: 'Local Planning Authorities should promote sustainable residential environments, avoid large housing areas of monotonous character and make appropriate provision for affordable housing.'
- 2.7.3 With regard to need, paragraph 9.2.14 states: 'A community's need for affordable housing is a material planning consideration which must be taken into account in formulating development plan policies.'

2.8 Definitions of Affordable Housing

2.8.1 Affordable housing is defined in paragraph 9.2.14 of *PPW*:

⁶Affordable housing for the purposes of the land use planning system is housing where there are secure mechanisms in place to ensure that it is accessible to those who cannot afford market housing, both on first occupation and for subsequent occupiers. ... Affordable housing includes social rented housing owned by local authorities and registered social landlords and intermediate housing where prices or rents are above those of social rent but below market housing prices or rents.'

2.8.2 These definitions of affordable housing contrast with general market housing:

'All other types of housing are referred to as 'market housing', that is private housing for sale or rent where the price is set in the open market and occupation is not subject to control by the local planning authority.

2.9 <u>Affordability</u>

2.9.1 There is a need also to define 'affordability'. WG guidance defines this as:

'the ability of households or potential households to purchase or rent property that satisfies the needs of the household without subsidy' (WG TAN2, para 4.1).

The subsidy referred to in the quotation above is a subsidy on the property itself, which helps make it more affordable. There are different levels of subsidy depending on the different types of tenure, therefore creating a wide range of affordable options.

2.9.2 This should be determined in each local housing market area in an authority's area and would be based on such factors as ratio of household income to the price of property.

3. AFFORDABLE HOUSING NEED IN MONMOUTHSHIRE

- 3.1 Local Housing Market Assessment (LHMA) The Council's Housing Services section, with Torfaen and Blaenau Gwent County Borough Councils and Newport City Council, commissioned a LHMA across the four County areas in 2006. This suggested that there was a need for 659 affordable homes in Monmouthshire in the five year period from 2006. This was based on a requirement of 2,720 affordable homes in the study area as a whole and represented 37% of the total planned housing requirement.
- 3.2 Subsequently, an Update to the 2006 LHMA was carried out to provide evidence to support the LDP, using 2010 as its base year. This predicted a 5-year affordable housing need of 2,205 dwellings for the study area from 2010. This represented 32% of the then total planned delivery total for the three authorities of 6,950.
- 3.3 The Update report also disaggregated the study findings for each authority, in accordance with the requirements of TAN2. This projected a five year affordable housing need in the County of 478 dwellings, 29% of the then overall dwelling requirement of 1,636. This gave an annual requirement for affordable housing of 96 dwellings per year, a ten year requirement of 960 dwellings, which is the affordable housing need for 2011-21 that has to be addressed through the LDP.

4. MONMOUTHSHIRE'S PLANNING POLICIES ON AFFORDABLE HOUSING

4.1 Policy S4 of the Adopted Monmouthshire LDP is the primary means of achieving the affordable housing target referred to in the above paragraph. Policy S4 sets out the thresholds at which affordable housing has to be provided and the percentage of affordable housing that will be required in each case, depending on the location of the development site.

Policy S4 – Affordable Housing Provision

Provision will be made for around 960 affordable homes in the Local Development Plan Period 2011-2021. To meet this target it will be expected that:

- In Main Towns and Rural Secondary Settlements as identified in Policy S1 development sites with a capacity for 5 or more dwellings will make provision (subject to appropriate viability assessment) for 35% of the total number of dwellings on the site to be affordable.
- In the Severnside settlements identified in Policy S1 development sites with a capacity for 5 or more dwellings will make provision (subject to appropriate viability assessment) for 25% of the total number of dwellings on the site to be affordable.
- In the Main Villages identified in Policy S1:
 - Development sites with a capacity for 3 or more dwellings will make provision for at least 60% of the total number of dwellings on the site to be affordable.
- In the Minor Villages identified in Policy S1 where there is compliance with Policy H3:
 - Development sites with a capacity for 4 dwellings will make provision for 3 dwellings to be affordable.
 - Development sites with a capacity for 3 dwellings will make provision for 2 dwellings to be affordable.
- In the open countryside developments involving the conversion of existing buildings or sub-division of existing dwellings to provide 3 or more additional dwellings will make provision (subject to appropriate viability assessment) for 35% of the total number of dwellings to be affordable.
- Development sites with a capacity below the thresholds set out above will make a financial contribution towards the provision of affordable housing in the local planning authority area.

Other than in Main Villages, in determining how many affordable houses should be provided on a development site, the figure resulting from applying the proportion required to the total number of dwellings will be rounded to the nearest whole number (where half rounds up).

The capacity of a development site will be based on an assumed achievable density of 30 dwellings per hectare.

- 4.2 The settlement hierarchy referred to in Policy S4 is set out in LDP Policy S1, namely:
 - Main Towns: Abergavenny, Chepstow and Monmouth
 - Severnside Settlements: Caerwent, Caldicot, Magor, Portskewett, Rogiet, Sudbrook and Undy
 - Rural Secondary Settlements: Usk, Raglan, Penperlleni and Llanfoist
 - **Main Villages:** Cross Ash, Devauden, Dingestow, Grosmont, Little Mill, Llandewi Rhydderch, Llandogo, Llanellen, Llangybi, Llanishen, Llanvair Kilgeddin, Mathern, Penallt, Pwllmeyric, Shirenewton/Mynyddbach, St Arvans, Trellech, Werngifford/Pandy
 - **Minor Villages:** Bettws Newydd, Broadstone/Catbrook, Brynygwenin, Coed-y-Paen, Crick, Cuckoo's Row, Great Oak, Gwehelog, Llanarth, Llandegveth, Llandenny, Llangwm, Llanover, Llansoy, Llantilio Crossenny, Llantrisant, Llanvair Discoed, Llanvapley, Mitchel Troy, Penpergwm, The Narth, The Bryn, Tintern, Tredunnock
 - Open Countryside
- 4.3 There are five types of situation that could arise in providing affordable housing under Policy S4 which need further consideration:
 - A) Where the affordable housing threshold of 5 or more is applicable, i.e. in Main Towns, Rural Secondary Settlements and Severnside Settlements.
 - B) Where the affordable housing threshold is not met and financial contributions are required.
 - C) Developments in Main Villages
 - D) Developments in Minor Villages.
 - E) Developments in the open countryside.
- 4.4 Specific guidance in these matters is provided on the following information sheets and the checklists in Appendix 6:

A. WHERE THE AFFORDABLE HOUSING THRESHOLD OF 5 OR MORE IS APPLICABLE, I.E. IN MAIN TOWNS, RURAL SECONDARY SETTLEMENTS AND SEVERNSIDE SETTLEMENTS.

When an application for residential development is received in these settlements the first step in its assessment will be to:

A.1 Establish the net site area and calculate the capacity of the site based on an assumed achievable density of 30 dwellings per hectare.

- i. It is a requirement of LDP Policy DES1 criterion i) that in order to make the most efficient use of land the minimum net density of residential development should be 30 dwellings per hectare. The net developable area is defined as excluding areas taken out for other uses such as employment or which are undevelopable for one reason or another and as including internal access roads and incidental open space between houses, play areas etc. Similar considerations should be taken into account when calculating the site capacity in relation to Policy S4.
- ii. The capacity of a site is calculated as a 'net' figure. The number of any existing dwellings on a site that are to be demolished, therefore, would be taken away from an overall capacity based on an area calculation to give a final capacity figure for the purposes of Policy S4. Similarly, where a subdivision of an existing dwelling(s) is proposed, the net gain is the final number of dwellings proposed minus the number of original dwellings on the site.

A.2 If the capacity of the site is 5 or more dwellings then the affordable housing requirement to be provided on site is calculated at 35% in Main Towns and Rural Secondary Settlements and 25% in Severnside settlements, subject to a) and b) below.

- A.2.a) Should the development not be achieving 30 dwellings per hectare and it is considered that there is not a material non-compliance with Policy DES1 i) then the affordable housing requirement should be calculated on the **agreed** capacity of the site (rather than the 'theoretical' capacity of 30 dwellings per hectare).
- A.2.b) In determining how many affordable houses should be provided on a development site, the figure resulting from applying the proportion required to the total number of dwellings will be rounded to the nearest whole number (where half rounds up.)

A.3 If the capacity of the development site is below the threshold of 5 dwellings then a financial contribution towards affordable housing in the local planning authority area will be required (see B)

A.4 When the threshold for affordable housing is met the following considerations will be taken into account in the implementation of Policy S4:

- i. The mix of house types, sizes and tenure should reflect local needs. (This must be established from the Council's Housing Services section on a site-by-site basis in accordance with the particular needs of the community in which the site is located).
- ii. Provision for affordable housing will be secured through Section 106 Agreements.
- iii. Affordable housing should generally be provided on-site (unless there are exceptional circumstances that justify off-site provision, as considered in paragraph 5.6 of this SPG) and should reflect the characteristics of the locality or the rest of the site.
- iv. Householder permitted development rights may be withdrawn so that control may be exercised over the enlargement or alteration of dwellings in ways that would change their affordability for future occupiers.
- v. In seeking to negotiate an element of affordable housing on a site the Council will take into account: site size, suitability, and the economics of provision; whether there will be particular costs associated with development of the site; and whether the provision of affordable housing would prejudice the realisation of other planning objectives that need to be given priority in the development of the site. (The percentage of affordable housing required is, under the terms of Policy S4, subject to appropriate viability assessment).
- vi. Where necessary, as part of such negotiations, the Council will undertake viability analysis of residential development sites using the Development Appraisal Toolkit developed by Three Dragons on behalf of South and West Wales local authorities. The Toolkit is a means of assisting all parties in their understanding of the economics of a particular development. The model enables the testing of claims that affordable housing requirements (along with other costs, such as those from additional infrastructure works, for example) would make a site uneconomic. This approach can employ the default data available for general analysis. For more accurate assessments of costs, revenues and constraints, however, an 'open book' approach, where the developer provides information on development costs and selling prices, is advocated.

A.6 Layout and Design

The Council's preference is for 'pepper-potting' of affordable housing, rather than provision in enclaves. Properties for affordable housing will normally be in clusters of no more than 6 - 15 units, depending on the overall size of the development. The design and materials of dwellings built to comply with affordable housing policies should be similar to that of adjoining market housing, including the provision of garages where appropriate. Similarly, it will be expected that affordable housing layouts will comply with the Council's general design guidance and standards for new residential development.

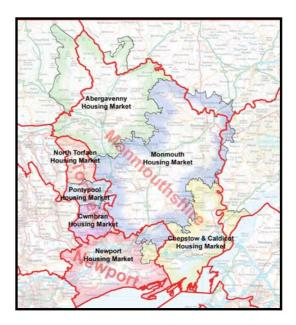
B. WHERE THE AFFORDABLE HOUSING THRESHOLD IS NOT MET AND FINANCIAL CONTRIBUTIONS ARE REQUIRED.

It is a basic principle of Policy S4 that all residential developments (including at the scale of a single dwelling) should make a contribution to the provision of affordable housing in the local planning authority area, irrespective of whether or not the size of the development falls below the threshold for on-site provision.

B.1 If the capacity of the site falls below the threshold at which affordable housing is required, prior to obtaining planning permission the applicant will need to enter into a S106 agreement to pay a financial contribution towards affordable housing in the housing market in which the site is located. A standard Section 106 agreement that will be used for this purpose is set out in Appendix 4. An affordable housing contribution will be liable to be paid on completion and prior to occupation of each dwelling to which the payment relates.

- i. The required contribution will be established by using the Affordable Housing Contribution Calculator and can be obtained from the Council's Housing Strategy Officer. Example affordable housing financial contribution sum calculations are given in Appendix 6.
- ii. The contribution is calculated so that the developer and landowner of a scheme is no worse or better off financially, whether they provide the affordable housing on-site or as a contribution. As it is important that there is a consistent and transparent mechanism for calculating the contributions to be collected, the Council commissioned Three Dragons to design an Affordable Housing Contribution Calculator for this purpose.
- iii. The calculator is designed for the specific purpose of calculating a financial contribution and does **not** assess whether or not the scheme can afford the policy compliant amount of affordable housing. Should there be issues of viability a full Viability Assessment would need to be undertaken (see A.5.vi) above).
- The contribution made by a developer towards affordable housing is the iv. assessed difference in residual value of a 100% market housing scheme and a scheme with the policy requirement for affordable housing (or a percentage where this iustified lesser is by viability considerations). Residual value is the difference between the total scheme revenue (for the market and affordable housing) and the cost of the scheme. The calculator works on the basis that the cost of building the same type of market home (e.g. 3 bedroom terrace) is similar to the cost of the same type of affordable home. However, there are some costs that a developer of a market home has to meet which are additional to that for a typical affordable home. These are marketing costs and the level of return (profit) expected. These differences are taken into account in the calculations. The mix and tenure of units used for the affordable housing contribution calculation will be the equivalent of what would be required if the affordable housing was provided on- site.

Monmouthshire Local Development Plan Draft Affordable Housing Supplementary Planning Guidance Page 60 v. Financial contributions gathered by the Council will be used to deliver affordable housing in the Housing Market Area (HMA) from which they are collected. The map below shows the three HMAs in Monmouthshire.



- **B.2** The Council does not wish to hinder the supply of dwellings from self-builders who could be building to meet their own needs. Therefore, **self-builders** whose developments fall below the thresholds will not be required to make a financial contribution. A similar approach is taken in the application of the Community Infrastructure Levy and it is intended, for the purposes of this SPG, to adopt the same definition of 'self-build' as set out in the CIL Regulations 54A, 54B, 54C and 54D as inserted by the 2014 Regulations (see the standard Section 106 agreement in Appendix 4).
 - i. If a developer wishes to make a claim for an exemption under the self-build provision then a form should be submitted prior to completion of each dwelling to which the payment relates confirming that the dwelling is intended to be occupied by the owner of the land.
 - ii. Within 6 months of occupation a further form will need to be submitted evidencing occupation by the owner. The Council will at this point agree to defer the payment for the duration of two-and-a-half years from that notification.
 - iii. Any such exemption will be subject to a 'claw-back' mechanism so that if the criteria for self-build status are not complied with within a period of three years from the occupation of the dwelling then the requirement for an affordable housing contribution will be reinstated. Should there be compliance with the three year period, the Council will, through a variation of the Section 106 Agreement, confirm that no payment will be required on that specific dwelling.

C. **DEVELOPMENT IN MAIN VILLAGES.**

C.1 Sites allocated in main villages under LDP Policy SAH11 with the specific purpose of providing 60% affordable housing.

There is a specific issue in the County relating to the provision of affordable housing in rural areas due to the limited ability of existing residents in the countryside, particularly young people, to afford housing, which restricts their ability to remain within their existing communities if they are in housing need.

Given the relative unsustainability of the County's rural areas in comparison to its towns it was the Council's view that most villages were not appropriate locations for unrestrained market housing, even with the application of the Council's general requirements that new housing developments should make provision for a proportion of affordable housing. It was considered that the proportion of affordable housing provided in rural communities would need to be higher than elsewhere and that the main justification for new housing development in rural villages should be the need to provide affordable housing to meet local needs.

A number of housing sites have been allocated in Main Villages under LDP Policy SAH11 with the specific aim of providing affordable housing for local people.

These sites are required under Policy S4 to provide a minimum of 60% affordable housing:

- The mix and tenure of the 60% affordable housing will be based on i. local housing need and this information can be established from the Council's Housing Strategy Officer on a site-by-site basis in accordance with the particular needs of the community in which the site is located.
- ii. Unlike general housing sites, therefore, when the figure resulting from applying the proportion of affordable housing required to the total number of dwellings is not a whole number, there is no rounding down, only rounding up.
- Policy SAH11 sets a maximum size of development at 15 dwellings in iii. order to ensure that any development is of a 'village scale', in keeping with character of the settlements. This amount may be smaller in certain villages, as set out in Policy SAH11, which indicates the scale of development that is considered to be acceptable having regard to the characteristics of the village and the particular site. It is unlikely to be acceptable for these lower site capacities to be exceeded unless it can be clearly demonstrated that there is no adverse impact on village form and character and surrounding landscape.
- iv. The LDP Affordable Housing Viability Study confirmed that a requirement for 60% affordable housing on rural sites will enable developer contributions towards the cost of providing affordable Monmouthshire Local Development Plan Draft Affordable Housing Supplementary Planning Guidance

Page 62

housing as the high market values for housing in rural areas would still provide residual land values far in excess of existing agricultural land values that should be sufficient incentive to bring land forward for development. It needs to be recognised that the sole purpose for allocating these sites is to provide affordable housing for local people in rural areas. Without the provision of 60% affordable housing there is no justification for releasing these sites and anticipated land values should reflect this accordingly.

- v. It is intended that this affordable housing will be brought forward using the mechanisms set out in section 5 below. The Council recognises that there may sometimes be abnormal costs that restrict the ability of a development to provide the financial subsidy to achieve affordable housing requirement. Initially, however, there is no intention to use financial subsidy to support 60% affordable housing sites.
- vi. Given the particular circumstances of these 60% affordable housing sites, the Council will not apply its normal policy of requiring 'pepperpotting' of affordable housing throughout a development. It is recognised that the best way of developing these sites and enabling the market housing to achieve its full potential for achieving financial subsidy for the affordable housing element is to allow the market dwellings to be grouped together.
- vii. All affordable housing achieved on LDP sites in Main Villages will give priority to local residents through the Council's Rural Allocations Policy. This is set out in Appendix 3, although it may be subject to revision in the future.

C.2 Other Sites in Main Villages

Development boundaries for Main Villages were set at the same limits as in the previous Unitary Development Plan (UDP). These Village Development Boundaries (VDBs) were only extended where necessary to incorporate the 60% affordable housing sites allocated under LDP Policy SAH11. There is still scope, therefore, for infill development to take place within the VDB, as would have been the case under the previous UDP. LDP Policy S4 requires, however, that all sites in Main Villages provide 60 per cent affordable housing.

C.2.a) The first step in such cases should be to establish the net site area and calculate the capacity of the site based on an assumed achievable density of 30 dwellings per hectare.

If the capacity of the site meets the threshold of 3 or more dwellings then affordable housing should be provided on site at a rate of 60%, but this will be subject to b) and c) below.

If the capacity of the site is less than 3 dwellings a financial contribution will be required towards affordable housing in the local planning

authority area. This will normally be set at the equivalent of 35% of the agreed capacity of the site.

C.2.b) The Council recognises that in most cases applying this percentage, together with the density requirements of Policy DES1 i), to small infill sites within the fabric of existing villages could result in a density of development that is out of keeping with its surroundings. In such cases, criterion I) of LDP policy DES 1 would need to be considered. This states that development proposals will be required to ensure that existing residential areas characterised by high standards of privacy and spaciousness are protected from over-development and insensitive or inappropriate infilling. In such circumstances, it is considered likely that the requirements of Policy S4 and Policy DES1 i) could be relaxed on infill plots in Main Villages to allow a smaller percentage of affordable homes and a lower density of development than 30 dwellings per hectare.

On larger sites in Main Villages where it should be feasible to provide affordable housing on site then this would be the preferred option and the number of affordable homes required will normally be set at 35% of the theoretical capacity of the site (at 30 dwellings per hectare), subject to viability considerations and the effect of the development on the character and appearance of the area.

- C.2.c) Where the site is too small or restricted to achieve an acceptable standard of design and layout if the affordable housing was provided on site, a financial contribution towards affordable housing in the housing market area in which the site is located would be required to compensate for allowing a non-compliance with Policy S4. This will be set at the equivalent of 35% of the agreed capacity of the site. The required financial contribution will be established using the Affordable Housing Financial Contribution Calculator described in Section B.
- C.2.d) A strict application of Policy S4 would also require conversion of existing buildings or sub-division of existing dwellings to make provision for 60% of the total number of resulting dwellings to be affordable. This would be inequitable, however, when it is considered that if such development was taking place in the open countryside only 35% affordable would be required. It is also recognised that the provision of affordable housing is not always practicable in conversion schemes. The Council, therefore, will adopt a more flexible approach in such situations, although generally a financial contribution towards affordable housing in the local planning authority area will still be required. This will be set at the equivalent of 35% of the agreed capacity of the site and utilise the Affordable Housing Financial Contribution Calculator, but careful consideration will be given to the viability and practical implications of conversion and sub-division applications in assessing the level of financial contribution required.

D. DEVELOPMENT IN MINOR VILLAGES

D.1 Policy S1 identifies Minor Villages where small scale development will be allowed in the circumstances set out in LDP Policy H3. Minor Villages are settlements that (subject to detail) are suitable for minor infill of no more than 1 or 2 dwellings resulting from the filling in of a small gap between existing dwellings.

Infill developments in Minor Villages, consisting of 1 or 2 dwellings, will make a financial contribution towards affordable housing in the local planning authority area. This will be set at the equivalent of 35% of the number of dwellings proposed in the development.

- **D.2** Policy H3 does contain an exception that allows for planning permission to be granted for up to 4 dwellings on an infill site that demonstrably fits in with village form (including not resulting in the loss of an open space that forms an important gap or open area) and is not prominent in the landscape. As such proposals are 'exceptional' in that they go beyond the normal definition of 'minor infill', it was considered appropriate to seek a higher proportion of affordable housing than would normally be required. Policy S4, therefore, requires that in the Minor Villages identified in Policy S1 where there is compliance with Policy H3:
- D.2.a) Development sites with a capacity for 4 dwellings will make provision for 3 dwellings to be affordable.

D.2.b) Development sites with a capacity for 3 dwellings will make provision for 2 dwellings to be affordable.

i. In such cases, it would be expected that the single open market dwelling will provide cross-subsidy towards the on-site provision of the affordable housing. Each site will be subject to a viability assessment which will determine the amount of cross-subsidy required.

E. DEVELOPMENT IN THE OPEN COUNTRYSIDE

E.1 Conversion and sub-divisions

Policy S4 requires that in the open countryside developments involving the conversion of existing buildings or sub-division of existing dwellings to provide 3 or more additional dwellings will make provision for 35% of the total number of dwellings to be affordable. It is considered that this should always be the aim in dealing with applications of this type. Nevertheless, it is recognised that provision of affordable housing on site is not always practicable in such situations. It is also more difficult to estimate the capacity of a development proposal involving existing buildings in comparison with a simple area calculation.

The Council, therefore, will adopt a more flexible approach in such situations, although generally a financial contribution towards affordable housing in the local planning authority area will still be required. This will be set at the equivalent of 35% of the agreed capacity of the site and utilise the Affordable Housing Financial Contribution Calculator but careful consideration will be given to the viability and practical implications of conversion and sub-division applications in assessing the level of financial contribution required.

E.2 Departure applications in the open countryside

Policy S4 contains no requirement for affordable housing on proposals that do not comply with the LDP's spatial strategy, as set out in Policy S1. It would not have been appropriate to have written policy that anticipated an application being allowed that was totally contrary to other LDP policies regarding new build residential development in the open countryside. Nevertheless, it is normal practice in appeal situations to set out planning conditions and/or planning obligations that might be required should an Inspector decide to allow an appeal against the Council's refusal of any such application. It is necessary, therefore, to set out what the Council's position would be in such an appeal situation. In this respect it would be entirely appropriate to require a residential development to provide a proportion of affordable housing, notwithstanding that there is no direct policy justification for this in the LDP. Increasing the supply of affordable housing is a significant objective of national and local planning policies. For instance, paragraph 9.3.5 of Planning Policy Wales states: 'Where development plan policies make clear that an element of affordable housing, or other developer contributions, are required on specific sites, this will be a material consideration in determining relevant applications.'

It is considered, therefore, that it should be a requirement that departure applications in the open countryside should make provision for 35% of the total number of dwellings in the development to be affordable or a financial contribution will be required towards affordable housing in the housing market area in which the site is located, to be set at the equivalent of 35% of the agreed capacity of the site, in order to be compatible with Policy S4 in relation to general housing development in high value areas in the County.

E.3 Rural Exceptions Policy

Policy H7 of the Adopted UDP provides a further planning policy mechanism for the provision of affordable housing in rural areas of Monmouthshire. It makes provision for the siting of small affordable housing sites in or adjoining villages on land that would otherwise not be released for residential development. In such circumstances affordable housing should be provided on site at a rate of 100%. Policy H7 is set out below:

Policy H7 – Affordable Housing Rural Exceptions

Favourable consideration will be given to the siting of small affordable housing sites in rural areas adjoining the Rural Secondary Settlements, Main Villages and Minor Villages identified in Policy S1 that would not otherwise be released for residential development provided that all the following criteria are met:

- a) The scheme would meet a genuine local need (evidenced by a properly conducted survey or by reference to alternative housing need data) which could not otherwise be met in the locality (housing needs sub-area);
- b) Where a registered social landlord is not involved, there are clear and adequate arrangements to ensure that the benefits of affordable housing will be secured for initial and subsequent occupiers;
- c) The proposal would have no significant adverse impact on village form and character and surrounding landscape or create additional traffic or access problems.
- i. In seeking to identify such sites it needs to be recognised that isolated sites in the open countryside or those within small, sporadic groups of dwellings are unlikely to be acceptable. Policy H7 specifically refers to sites adjoining Rural Secondary Settlements, Main Villages and Minor Villages. Any proposals for locations other than these would be treated as 'Departure' applications and will need special justification. Another important consideration is the balance of the pattern of settlements in the community.
- ii. It will also be necessary to demonstrate that the scheme would meet a genuine local need. This local need would normally relate to the rural parts of the community council area in which the site is located. Evidence of local need can be established by a number of different means, including local surveys, local consultation events, other forms of primary evidence and housing register data. As with the affordable housing sites in Main Villages, the Council's Rural Allocations Policy will apply.
- iii. Monmouthshire County Council positively encourages local people to build their own affordable home to meet their own housing needs through the rural exceptions policy. Single plot exception sites are only permitted with restrictions and the 'Build Your Own Affordable Home' scheme is explained in Appendix 2.

5. OPTIONS FOR THE DELIVERY OF AFFORDABLE HOUSING

5.1 The Council requires that affordable housing is managed by a Registered Social Landlord (RSL) zoned for development in Monmouthshire by the Welsh Government, as procedures are already in place to ensure that dwellings remain affordable in perpetuity.

5.2 <u>Types of affordable housing.</u>

The Council will use the following definitions of affordable housing:

- **Social rented housing** is let by RSLs to households taken from the Council's Housing Register who are eligible for social rented housing. Rents will be set at Welsh Government benchmark levels.
- Intermediate housing is homes for sale and rent provided at a cost above social rent but below market levels. These can include shared equity, and intermediate rent. All of these will be provided through a Registered Social Landlord (RSL).
- **Neutral Tenure** is where tenure of housing is not predetermined but can vary according to needs, means and preferences of households to whom it is offered. This incorporates the tenures described above. This arrangement gives flexibility in that it allows the tenure type of a property to change between occupiers, or even with the same occupier. So, for example, on first occupation a house might be social rented, but when that occupier vacates the property the next occupier may choose the Homebuy option. In another instance, a property might initially be rented, but if the economic circumstances of the occupier improve, they may choose to convert to Homebuy. Neutral tenure is the delivery option preferred by Monmouthshire County Council.
- **Specialist affordable housing** may be sought for people with specific accommodation requirements that may not otherwise be met and where a need has been identified. These can include sheltered retirement housing, adapted housing for households with a physical disability and supported housing, for example for young homeless people or people with learning difficulties.
- 5.3 The Council's preferred method of achieving affordable housing through Section 106 Agreements is for developers to build houses for transfer to a Registered Social Landlord (RSL). This method will ensure mixed communities where the required pepper-potting of the affordable housing units will achieve a scheme where the affordable units are otherwise indistinguishable from the owner occupied homes.
- 5.3.1 Prior to submission of a planning application developers will be expected to liaise with the Council to agree the mix of units required to meet housing need.
- 5.3.2 All affordable housing units, except for those delivered under Policy SAH11, that are built by the developer for transfer to a RSL must be constructed to the Welsh Government's Design Quality Requirements (DQR), which includes Lifetime Homes, or successor Welsh Government scheme. Developers' DQR
 Monmouthshire Local Development Plan Draft Affordable Housing Supplementary Planning Guidance Page 68

Compliant house types will be checked to ensure that they meet the required standards. (See Appendix 1 for guidance)

- 5.3.3 The Council has a long term commissioning partnership with RSLs to secure the strategic provision of all types of housing accommodation. This covers minimum standards of service in management terms, allocation of Social Housing Grant, specialisms of the Housing Associations and the long-term allocation of housing sites. The Council's preference is for developers to work with RSLs zoned by the Welsh Government for developing in Monmouthshire and it will normally allocate each site to its preferred RSL on the basis of the RSL's development capacity, other properties in the area, rental levels and other relevant issues. Should there be a need for specialist/purpose built disabled housing, for example, and an element of social housing grant was required the Council would only be able to allocate grant to a zoned RSL.
- 5.3.4 The financial arrangements for the transfer of completed affordable housing units from the developer to the RSL are to be calculated using the current Acceptable Cost Guidance rates published by the Welsh Government's Housing Directorate. The percentage that the RSL can afford to pay, based on the rental income they would receive for the properties, is 42% of ACG. This leaves the landowner/developer to fund the 58% which in the past would have been covered by Social Housing Grant. The developer will then be expected to sell the properties to the RSL at this percentage rate. (This percentage rate does not apply to units delivered under Policy SAH11).
- 5.4 When negotiating option agreements to acquire land for residential development, developers should take account of affordable housing requirements. The amount of Social Housing Grant (SHG) that is available to the Council is very limited and is not normally made available for the delivery of Section 106 sites. The Council's preferred financial arrangements for the provision of affordable housing, as outlined in paragraph 5.3.4, have been agreed following consultation with the RSLs to ensure a consistent and equitable approach that also provides certainty for developers when they are preparing their proposals.
- 5.5 Affordable housing land or dwellings that are transferred to a RSL will be used to provide affordable housing on a neutral tenure basis to qualifying persons from the Council's Housing Register.
- 5.6 To achieve the aim of developing mixed and balanced communities the Council seeks to provide affordable housing on-site. Only in exceptional circumstances will off-site provision be considered. This might occur, for instance, in situations where the management of the affordable housing cannot be effectively secured (as in sheltered retirement housing schemes). In such cases it may be possible for off-site new build housing or refurbishment/conversion of existing properties to provide a satisfactory alternative that meets the needs of the local community. Such schemes would be subject to the financial arrangements outlined in paragraph 6.3.5 above. In the exceptional circumstances where on-site provision is not considered appropriate and off-site units cannot be delivered as an alternative site is not

available, the Council will consider accepting an affordable housing contribution payment in lieu of on-site affordable housing provision, utilising the Affordable Housing Financial Contribution Calculator referred to in 4.4.B) above.

- 5.7 It is recognised that some specialist housing schemes such as Sheltered Housing may be challenging to deliver and any affordable housing contribution would be subject to viability. Should it be necessary the Council will commission and independent viability assessment.
- 5.8 There are a number of people living in the County Council area that have specific housing requirements as a result of learning/physical disabilities and/or medical conditions. In certain circumstances, where particular housing needs cannot be met through use of existing affordable housing stock, new purpose built special needs units may be required. Where there is evidence of need, and it is considered appropriate by the Council, special needs housing may be provided as part of the affordable housing contribution through the involvement of a RSL to ensure that these units remain affordable in perpetuity.
- 5.9 It is recognised that the development costs of providing specific needs affordable housing may be higher than general needs affordable housing and therefore it may be acceptable for a lower proportion of affordable units to be provided, subject to an assessment of viability.

5.10 Affordable housing delivered under Policy SAH11

- 5.10.1 Affordable housing delivered under Policy SAH11 will be a mix of social rented units and intermediate housing depending on the local need identified by the Council. All units for social rent will be constructed to Welsh Government Design Quality Requirements, which includes Lifetime Homes. Intermediate housing will be constructed to a standard agreed by the Council and their RSL partners.
- 5.10.2 Affordable housing delivered under Policy SAH11 will be transferred to the Council's preferred RSL at 38% of Welsh Government ACG for social rented units, 50% of ACG for low cost home ownership units and 60% of ACG for intermediate rent units.

5.11 Service Charge and Ground Rents

5.11.1 Rents or purchase price are usually seen as the main measures of affordability, but the whole cost of occupation could be significantly higher where service charges and/or ground rents are also payable, for example in a block of apartments. Where there are to be service charges and/or ground rent then these should also be set at an affordable level if properties are to be classed as affordable. If at the time of determining a planning application the level of service charge or ground rent is not known, an appropriate condition or section 106 agreement clause will be applied.

- 5.11.2 Where a developer intends to appoint a management company who will be responsible for the maintenance of open spaces, landscaping and unadopted highways, which will be paid for through a charge collected from residents, this charge will not be payable in relation to any of the affordable housing units (irrespective of affordable tenure), either by the nominated RSL or the subsequent occupants of the affordable homes.
- 5.12 There are currently three Registered Social Landlords zoned by the Welsh Government to operate within Monmouthshire. These are:

Melin Homes Monmouthshire Housing Association The Seren Group

It should be noted that whilst these are the current zoned RSL partners in Monmouthshire, changing circumstances might result in the Council fostering different partnership links in the future and seeking approval from Welsh Government.

6. THE PLANNING APPLICATION AND SECTION 106 PROCESS

- 6.1 <u>Type of Planning Application</u>
- 6.1.1 Where new or additional housing is to be provided as part of a planning application on sites where the policy threshold has been exceeded affordable housing will be sought in accord with Adopted LDP Policy S4. This would apply to the following types of planning applications:
 - All outline, full or change of use applications
 - All renewal applications, including where there has been no previous affordable housing obligation
- 6.1.2 Affordable housing will be required on sites falling below the threshold if the Council considers that there has been a deliberate attempt to subdivide the site or phase the total development in an attempt to avoid the threshold.
- 6.2 <u>Negotiation and Application Process</u>
- 6.2.1 The provision of affordable housing is just one of a number of issues that need to be taken into account in applications for residential development. Discussion and detailed negotiations will also need to cover such matters as design, layout, density, landscape, open space and recreation provision, education, access and other financial contributions that may be needed. Developers should refer to other LDP policies and SPG in this respect.
- 6.2.2 In implementing the affordable housing policies of the adopted development plan, the Council will seek to ensure that there is close consultation between planning, housing and legal officers concerned with the operation of these policies, as well as other external agencies, including developers and RSLs. In order to ensure that negotiations on affordable housing provision are

conducted as effectively as possible, the Council will expect all parties involved to follow the procedures outlined:

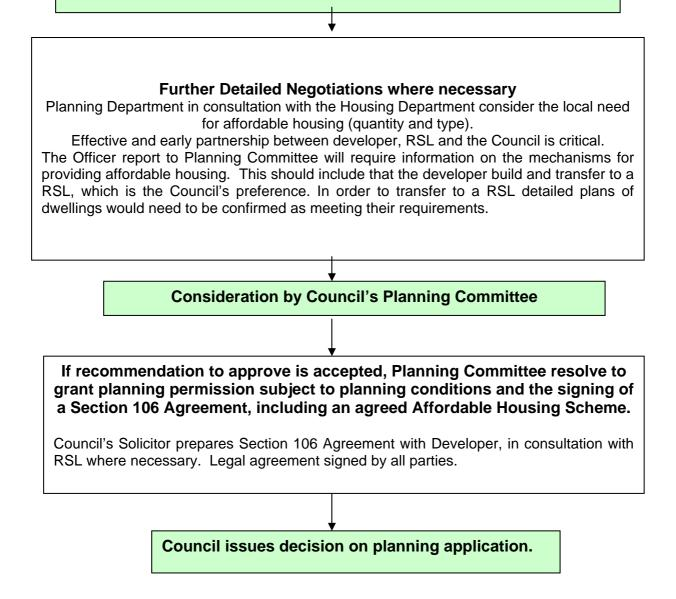
Pre Application Discussions

With Planning and Housing Officers to establish the element of affordable housing required. There is a formal pre-application service which is available at a cost and which can include other Council officers from sections such as Highways and Biodiversity, dependent on the level of service required.

Submission of Planning Application

The proposal should contain an element of affordable housing which meets the housing needs identified by Housing Officers, clearly identifying how the affordable housing requirements are proposed to be met, including the appropriate mix, number, type and locations of dwellings.

(It is recognised that this information might not be readily available if the application is in outline.)



6.3 <u>Section 106 Agreements</u>

The precise form of Section 106 Agreement will depend on the circumstances of individual cases including the ownership of the site and the terms of any obligation or agreement between the owner and a RSL. However, Section 106 legal agreements will normally include clauses setting out requirements with regard to the following issues:

- The mix of affordable housing types, sizes sought as part of the development
- The location and distribution of affordable housing within the development site
- The minimum design standards required for the affordable housing units
- The timing of the construction and occupation of the affordable housing in relation to the development of the whole site, including appropriate restrictions on general market housing occupation
- The price, timing and conditions for the transfer of the land or affordable housing to a RSL
- The arrangements regarding the future affordability, management and ownership of the affordable housing
- With outline applications (where the proposed number of dwellings is not known, but where there is a likelihood that the site threshold will be exceeded) the Agreement will ensure that the appropriate proportion of new housing will be affordable.

It will be necessary for the Section 106 Agreement to include appropriate longterm occupancy arrangements. The Council will require full nomination rights, which will be exercised according to the Council's allocations policy as current at the time. The key requirement is that any housing that is provided as affordable should remain in the affordable housing stock each time there is a change of occupant.

The flowchart set out above is unlikely to be applicable to small scale developments that fall below the affordable housing thresholds set out in Policy S4 and that, therefore, require a financial contribution. A standard Section 106 agreement has been prepared for such circumstances to ensure that there is no undue delay in the determination of the application (Appendix 4). An unilateral undertaking may also be an option if only a monetary contribution is required. This is a simplified version of a planning agreement, which is relatively quick and straightforward to complete, and is entered into by the landowner and any other party with a legal interest in the development site.

7. MONITORING AND TARGETS

7.1 As referred to in Section 3 above, the affordable target for the Monmouthshire LDP is 960 affordable dwellings over the plan period 2011-2021. This is based on the findings of a 2010 Update to the LHMA carried out in 2006.

7.2 The LDP estimated that the potential affordable housing provision if all sites achieve their maximum requirement is as follows:

٠	35% on new sites in Main Towns and Rural Secondary	446
	Settlements	
٠	25% on new sites in Severnside settlements	242
٠	60% on rural housing allocations in Main Villages	120
٠	20% on large site windfalls	68
•	20% on current commitments	108
٠	Completions 2011 – 2013	127
•	Small site windfalls	74
Total		1,185

- 7.3 The period for this estimate had a base date of 1 April 2013. In the period 2013 to 2014 there were 36 affordable housing completions out of an overall total completions of 230 dwellings. In the period 2014 to 2015 there were 17 affordable housing completions out of an overall total completions of 205 dwellings.
- 7.4 The Council is required to produce an Annual Monitoring Report (AMR) that has to be published in the October following the preceding financial year. The first LDP AMR, therefore, was published in October 2015. The LDP monitoring framework includes a number of indicators relating to affordable housing. This is reproduced as Appendix 5 to this document.

Contacts

Monmouthshire County Council:

For affordable housing planning policy general enquiries please contact:

Planning Policy Section

Planning Policy Manager, County Hall, Rhadyr, Usk, Monmouthshire, NP15 1GA Tel: 01633 644826. Email: planningpolicy@monmouthshire.gov.uk

Housing & Communities

Senior Strategy & Policy Officer, Housing & Communities, Ty'r Efail, Lower Mill Field, Pontypool NP4 0XJ Tel: 01633 644474 E Mail: shirleywiggam@monmouthshire.gov.uk

Potential developers should contact the Development Management Section:

Development Management Section

Planning Applications Manager, County Hall, Rhadyr, Usk, Monmouthshire, NP15 1GA Tel: 01633 644800. Email: planning@monmouthshire.gov.uk

Registered Social Landlords:

Melin Homes

Ty'r Efail, Lower Mill Field, Pontypool, Torfaen. NP4 0XJ Tel: 08453 101102. Email: peter.davies@melinhomes.co.uk

Monmouthshire Housing Association

Nant-Y-Pia House, Mamhilad Technology Park, Mamhilad, Monmouthshire, NP4 0JJ Telephone: 01495 761112 Email: <u>karen.tarbox@monmouthshirehousing.co.uk</u>

The Seren Group

Exchange House, The Old Post Office, High Street, Newport, NP20 1AA Tel: 01633 679911 Email: neil.barber@seren-group.co.uk

David James

Rural Housing Enabler Monmouthshire

C/o Monmouthshire Housing Association, Nant-Y-Pia House, Mamhilad Technology Park, Mamhilad, Monmouthshire, NP4 0JJ Tel: 07736 098103 Email: david.james@rhe-monandpowys.co.uk

APPENDIX 1

ACG Floor Areas

APPENDIX 1

ACG Notional Floor Areas

Unit Type	Floor Area (Square Metres)
7 person 4 bed house	114
6 person 4 bed house	110
5 person 3 bed house	94
4 person 3 bed house	88
4 person 2 bed house	83
3 person 2 bed bungalow	58
3 person 2 bed flat (walk up)	65
3 person 3 bed flat (common access)	59
2 person 1 bed flat (walk up)	51
2 person 1 bed flat (common access	46
5 person 3 bed bungalow (wheelchair)	115
4 person 2 bed bungalow (wheelchair	98
3 person 2 bed bungalow (wheelchair	80

- 1. Notional Floor Areas are provided as guidance on the expected floor areas that would be achieved if Development Quality Requirements (DQR) were implemented in full for each house or flat type listed.
- 2. NFAs are not a minimum size as the main criterion should be all designs comply with DQR and not merely achieve a notional floor area. House or flat designs with full DQR compliance can be achieved with floor areas below the notional figures and the degree of reduction will depend on the efficiency of the shape. It is not considered that anything less than 3/4 square metres smaller could possibly comply with DQR.

Calculation of Notational Floor Area (NFA)

- 1. Notional (or Net) Floor Area is measured to the internal finished surfaces of main containing walls on each floor, including private staircases, internal partitions, flues and ducts; it excludes external dustbin enclosures or stores, any porch open to the air or enclosed.
- 2. The measurement of floor area of common access flats excludes the area of the communal stairs and circulation space.
- 3. The measurement of floor areas of individual ground floor external access flats includes the area occupied by the staircase and entrance hall necessary to gain access to the first floor flat. The areas of the ground floor and upper floor flats (walk-up) shall be averaged in order to make comparisons against the notional floor areas shown above.
- 4. The floor area in rooms where the ceiling height is less than 1.50m is excluded.

APPENDIX 2

Build Your Own Affordable Home



BUILD YOUR OWN AFFORDABLE HOME

Single plot rural exception sites explained

What are single plot rural exceptions sites?

Monmouthshire County Council positively encourages local people to build their own affordable home to meet their own housing needs – so long as the site is in a recognisable rural settlement and its future value is controlled so that it remains affordable to other local people in the future. Sites may be permitted in rural areas outside existing settlement limits as an exception to the normal planning policies that restrict housing development in such areas.

Is it only affordable housing which is allowed?

Yes. We make an exception to normal planning policies only because there is a pressing need in Monmouthshire to help provide local people with affordable housing in rural areas. Open Market housing development continues to be strictly controlled outside existing settlement limits, as set out in the adopted Local Development Plan.

So what is the catch?

Single plot rural exception sites are only permitted with restrictions. These are:

- The value of the property is based on a standard cost of construction plus a nominal plot value. This typically works out at around 60% of open market value. A legal agreement is used to ensure that future sale of the property is capped at this percentage of market value forever. The value of the affordable property will then rise (or fall) directly in proportion to the housing market.
- The property cannot be larger than 100 square metre gross internal floor area. This includes any integral or attached garage. Normal permitted development rights will be removed so that express permission has to be sought for any future extensions.
- The house must be built to exacting quality and design standards, meeting the Lifetime Homes standards and satisfying the sustainable construction, energy and water efficiency aspects of level 3 of the Code for Sustainable Homes. It

must be sympathetically designed in relation to its setting, particularly as it is being granted permission as an exception to normal planning policies.

Can anyone apply?

To obtain planning permission, the applicant must satisfy Monmouthshire County Council that:

• The site is in a suitable location.

And

• The initial occupier of the affordable home is in housing need and has a strong local connection.

How do I apply for planning permission?

The application should be made by the prospective occupier of the proposed affordable dwelling. You need to do some groundwork before you make the planning application, contacting the following in this order:

- First, you should contact the Senior Strategy and Policy Officer in Housing & Communities. This officer will liaise with the planning department on your behalf to establish whether your site is considered to be in a suitable location. Sites must be in locations that demonstrably form part of a recognisable named settlement. Please note that development in the open countryside, isolated from any recognisable settlement, will <u>not</u> be permitted.
- 2. If the site appears to have potential, the Senior Strategy and Policy Officer in Housing Services will arrange to interview you to establish whether or not you are in housing need and have a strong local connection. Existing homeowners with particular issues can still be eligible where it can be shown that their existing property is not suitable for their ongoing needs, and they have a strong local connection.
- 3. You will then be asked to approach your Community Council for confirmation of your local connection. At this stage, the Community Council should limit itself to confirming facts about the applicant's personal connection to the local area. When a planning application is made, the Community Council will be consulted in the normal manner for its comments on the proposed site and design.
- 4. Once you have obtained a preliminary "green light" from the above and you are confident that you can fund the project, you have some assurance that it is worthwhile employing an architect or builder to draw up your building plans. It is sensible to discuss the emerging design with the Planning Officer

before making your planning application, to establish whether it is likely to be found acceptable.

Finally, you are ready to make a planning application.

The Application Process

Who can apply?

Because planning permission is granted as an exception to normal policies, the Council must ensure that the affordable homes will genuinely meet local housing need. To do so, the Council will assess the housing need and the local connection of the prospective occupier. Consequently, applicants must normally be the prospective occupiers of the proposed dwelling. This does not prevent the applicant from using an agent to help them to submit the planning application.

Speculative applications from landowners and developers will not be successful, because they cannot identify with certainty the prospective occupants. The eligibility of the occupants is critical to the decision to allow development as an exception to normal planning policies.

Step 1: contact the Senior Strategy & Policy Officer at Monmouthshire County Council, Housing & Communities

Mrs Shirley Wiggam Housing and Communities Monmouthshire County Council Ty'r Efail Lower Mill Field Pontypool NP4 0XJ

Tel:01633 644474/07769 616662Email:shirleywiggam@monmouthshire.gov.uk

Step 2: contact your Community Council

Build Your Own Affordable Home:

Single Plot Rural Exception Sites

It is recognised that in Monmouthshire the price of housing has risen to a level beyond that which many local people can afford. Therefore, the need for affordable housing is one of the Council's more pressing concerns, both in urban and rural areas.

The single plot rural exceptions scheme is a self-help solution that enables families to use their own resources to provide affordable housing that meets their needs within their community. The construction of such affordable housing is funded from householders' own resources, which can include the sale of existing property as well as through a commercial mortgage. Utilising the resources of those families who are able to provide new affordable housing to meet their own needs means that the local community benefits over the long term from an increased stock of local affordable homes.

Monmouthshire County Council is able to allow the development of affordable housing through the use of single plot rural exception sites under policy H7(Affordable Housing Rural Exceptions) of the existing adopted Local Development Plan.

Extracts from Monmouthshire County Council's Local Development Plan

Policy S1 – The Spatial Distribution of New Housing Provision

The villages that are considered most likely to be suitable for single plot rural exception sites are those identified as Main and Minor Villages in Policy S1of the Local Development Plan. Proposals in villages and hamlets not identified in Policy S1 of the Local Development Plan will not comply with Policy H7. These are minor settlements where new residential development will not normally be allowed because of their small size and sporadic nature and often because of the potential harm that development would cause to their open, rural character and/or sensitive landscape setting. Each proposal will be treated on its merits, however, and you are encouraged to discuss your site with the Senior Strategy and Policy Officer in Housing Services.

Policy H7 – Affordable Housing Rural Exceptions

H7 Favourable consideration will be given to the siting of small affordable housing sites in rural areas adjoining the Rural Secondary Settlements, Main Villages and Minor Villages identified in Policy S1 that would not otherwise be released for residential development provided that all the following conditions are met:

- (a) The scheme would meet a genuine local need (evidenced by a properly conducted survey or by reference to alternative housing need data) which could not otherwise be met in the locality (housing needs sub-area);
- (b) Where a registered social landlord is not involved, there are clear and adequate arrangements to ensure that the benefits of affordable housing will be secured for initial and subsequent occupiers; and
- (c) The proposal would have no significant adverse impact on village form and character and surrounding landscape or create additional traffic or access problems.

With regard to criterion (a) the local need for single plot rural exceptions sites will be established through the tests set out in this information pack.

Suitability of Location

Whilst wishing to address affordable housing needs in the rural areas, the Council must balance this with the need to promote sustainable patterns of development and to protect the open countryside from widespread development. In this respect, the Council considers that there will be cases where these wider environmental and sustainability interests will take precedence over the economic and social sustainability issues surrounding affordable housing.

Design

Proposals for single plot rural exception sites will need to comply with the current adopted Local Development Plan policies. As these potential sites will usually be outside the areas normally considered suitable for residential development, it is especially important to achieve an appropriate design. In this respect, full applications will be required for single plot rural exception sites and an early dialogue with Planning Officers is therefore essential.

Policy DES 1 – General Design Considerations

- **DES1** All development should be of a high quality sustainable design and respect the local character and distinctiveness of Monmouthshire's built, historic and natural environment. Development proposals will be required to:
 - (a) Ensure a safe, secure, pleasant, and convenient environment that is accessible to all members of the community, supports the principles of community safety and encourages walking and cycling;
 - (b) Contribute towards sense of place whilst ensuring that the amount of development and its intensity is compatible with existing uses.
 - (c) Respect the existing form, scale, siting, massing, materials and layout of its setting and any neighbouring quality buildings.

- (d) Maintain reasonable levels of privacy and amenity of occupiers of neighbouring properties where applicable.
- (e) Respect built and natural views and panoramas where they include historical features and/or attractive or distinctive built environment or landscape.
- (f) Use building techniques, decoration, styles and lighting to enhance the appearance of the proposal having regard to texture, colour, pattern, durability and craftsmanship in the use of materials.
- (g) Incorporate existing features that are of historical, visual or nature conservation value, and use the vernacular tradition where appropriate.
- (h) Include landscape proposals for new buildings and land uses in order that they integrate into their surroundings, taking into account the appearance of the existing landscape and its intrinsic character, as defined through the LANDMAP process. Landscaping should take into account, and where appropriate retain, existing trees and hedgerows;
- (i) Make the most efficient use of land compatible with the above criteria, including that the minimum net density of residential development should be 30 dwellings per hectare, subject to criterion (I) below;
- (j) Achieve a climate responsive and resource efficient design. Consideration should be given to location, orientation, density, layout, built form and landscaping and to energy efficiency and the use of renewable energy, including materials and technology;
- (k) Foster inclusive design;
- (I) Ensure that existing residential areas characterised by high standards of privacy and spaciousness are protected from overdevelopment and insensitive or inappropriate infilling.

Where an applicant owns land which could provide a number of possible sites, the Council will seek to utilise the most environmentally sustainable and appropriate site as advised by the Council. Applicants are therefore strongly advised to discuss the alternatives at an early stage, and follow the advice given by the case Planning Officer.

Layout

The dwelling size should not exceed 100 square metre gross internal floor space (i.e. a simple measurement of floor space between internal walls) and overall plot size

must be appropriate in terms of the general pattern of development in the surrounding area, but not normally exceeding 0.1 ha.

Sites which form part of the curtilage of an existing property must provide an appropriately sized plot for the new dwelling. In this respect, it will be important to achieve a ratio of dwelling size to overall plot size which is in keeping with surrounding properties. Such sites must also respect the existing character and setting of the original property, so as not to adversely alter the character or create a cramped form of development.

Materials of construction should be sympathetic to those in use locally.

Attached garages will count against the 100 square metres. It is appreciated, however, that there will generally be a need for garaging and for ancillary buildings to store gardening equipment, garden furniture etc. The size of such outbuildings will be strictly controlled. Detached garages of appropriate dimensions and height may be permitted if they are not intrusive upon the wider locality, reflect the local rural vernacular in both style and materials and remain subordinate to, and do not detract from, the character and appearance of the main dwelling. They should be sited as unobtrusively as possible, to the side or rear of the dwelling. Outbuildings should be modest in size and sensitively located.

Applications for single plot rural exception sites should include details of any proposed garages and outbuildings in order that the overall impact of a scheme can be fully assessed. The Council will need to be satisfied at the time of the original application that adequate ancillary garages and storage space can be achieved for the dwelling in order to avoid pressure for further, possibly harmful, development at some future date. If overlarge outbuildings are required then this could result in a reduction in the size of dwelling that might be allowable if this is necessary to limit the overall impact of the development in the landscape.

Housing Need and Strong Local Connection

Applicants will need to demonstrate that they are unable to afford a suitable home currently available in the locality.

Housing need is demonstrated if the household unit has no home of its own, or is renting from a housing association but would like to become an owner-occupier, or is in unsuitable accommodation. For example:

- the current housing may be too large or too small for the household
- be in a poor state of repair
- be too costly for the household to maintain or sustain.

• be in a location that is a long way from existing employment, schools or support networks and that the cost or availability of transport is prohibitive to the particular household

Strong local connections with the settlement in question will need to be demonstrated by the household (Appendix A). These include working locally, residing locally, or having family members who need support in the local area.

Assessments of whether a household is in housing need or not, has strong local connections and is unable to afford a suitable home in the locality will be made by the Council's Housing Services following completion of a standard form and submission of supporting documentation. Applicants will be expected to be proactive in obtaining confirmation of their local connection from the Community Council.

Purchasers of the property in the future must also meet the local needs criteria in Appendix A. As a requirement of the section 106 legal agreement, the property cannot change hands without the written consent of Monmouthshire County Council. This will only be forthcoming if the Council is satisfied that the new purchaser has a strong local connection as defined in the section 106 legal agreement.

Affordable in Perpetuity

Rural exception sites are permitted in order to benefit the long term sustainability of the community, and as such it is important that the property remains affordable for successive occupiers for the lifetime of the building. To achieve this, the model section 106 legal agreement in Appendix C puts a Restriction on the Title of the property, to the effect that the property cannot change hands without the written consent of Monmouthshire County Council. The Land Registry will effectively enforce this provision, as it will not be possible for a solicitor to register a new ownership with the Land Registry without the appropriate letter from Monmouthshire County Council.

A draft section 106 legal agreement should be submitted with the planning application, with agreed heads of terms in accordance with those attached at Appendix C. The section 106 agreement must be ready for all parties to sign by the time the application is ready for decision by the Council.

The "formula price" of the affordable property will be determined by the cost of construction as set out on page 10 of this pack, plus a nominal plot value of £10,000, expressed as a percentage of open market value. Extraordinary construction costs will only be taken into account at the discretion of the local planning authority, where such costs can be robustly justified as unavoidable.

The future sale of the property will be subject to the fixed percentage of open market value as detailed in the section 106 agreement. There is no scope for it to enter into the open housing market without recycling of proceeds.

In order to ensure that dwellings remain affordable, a dwelling size restriction will be imposed. The size of dwellings will normally be restricted to no more than 100 square metre gross internal floor space, with a curtilage not exceeding 0.1 ha.

Furthermore, permitted development rights to extend properties in the future will be removed by planning condition, in order to ensure that the Council retains control over the future affordability of the property. Future values will, in any event, be based on original floor space and exclude later additions.

Standard Conditions for Rural Exception Sites

In order to provide a consistent and manageable approach to rural exception sites. Monmouthshire County Council proposes to use standard conditions on all rural exception sites that ensure:

- sustainable construction, energy and water efficiency aspects equivalent to level 3 of the Code for Sustainable Homes will apply to **all** schemes
- meeting Lifetime Homes Standards will apply to **all** schemes

Standard Conditions for Single Plot Rural Exception Sites

In addition, standard conditions for single plot rural exception sites will include:

- restrictions on size of the property (to not exceed 100 square metres)
- removal of permitted development rights so that express permission has to be sought for any future extension, including garage and carport extensions

In the majority of cases, 100 square metres is adequate for a family of five persons. Larger properties are, by definition, more expensive and run counter to the primary aim of ensuring affordability.

Permitted development rights of the affordable dwellings will normally be removed to ensure that properties are not extended or altered in any way as to increase values beyond an affordable level. Exceptions will only be made where clearly justified. The normal permitted development rights will not prevent consideration of adaptations or extensions in certain circumstances, for instance, where required by an occupant with disabilities or to accommodate appropriate extensions for family growth.

The Council recognises that some households will need more space, for example to cater for very large families. Where an application is received to amend or remove a

standard condition, the applicant will be expected to demonstrate that the household's needs are genuine. The national definition of overcrowding (Appendix C) will be a factor in assessing what size of property is justified. The needs of disabled residents for physical space (for wheelchairs, etc.) will also be taken into account.

Site Suitability Guidelines

The Local Development Plan (LDP) enables Monmouthshire County Council to allow affordable housing on sites that would not obtain planning permission for open market housing, as an exception to normal planning policies.

The site, however, must be in a location that demonstrably forms part of a recognisable named settlement. Sites that would constitute isolated or sporadic development, or which would adversely affect the landscape or rural character, are not considered acceptable and will be refused planning permission in line with existing LDP policies.

Calculating the Formula Price

Affordable housing that is granted as an exception to normal planning policies must remain affordable for ever. This is achieved through a section 106 legal agreement, which defines what the "formula price" is for the affordable property.

The price for affordable housing that is built on single plot rural exception sites is calculated from standard construction costs and a nominal plot value. This is expressed as a percentage of market value to create the "formula price".

The nominal plot (land) value applied is £10,000 per building plot.

The standard Cost of Construction that applies is £1,300 per square metre.

These figures apply regardless of the actual build or land cost. The combined total of these figures is the initial affordable value.

The initial affordable value is then converted into a percentage of the property's potential Open Market Value (i.e. the property's value if it were not subject to the affordability restrictions in the section 106 legal agreement). This percentage is the **"formula price".**

The formula price determines how much the property could be sold for in the future. As it is a percentage of open market value, it will go up or down in line with market prices.

Worked Example

In this example, the affordable property is a 2 bed house of 70 square metres in size. The value is based on the gross internal floor space (i.e. a simple measurement of the floor space between the internal walls. Each floor of the property is included – in our example, the ground floor is 35 square metres and the first floor is 35 square metres.

One builder has quoted £81,000, another builder has quoted £85,000 and a third builder has quoted £97,000. The actual construction price is irrelevant, because the property's affordable value is based on a formula price. Instead the affordable value will be calculated as follows. The formula for the initial affordable value is: standard cost of construction x floor space + nominal plot value:

- = (£1,300 x 70 sqm) + £10,000
- = £91,000 + £10,000
- = £101,000

Let us assume that the market value for a 2 bed property in this location is £165,000 (actual value to be based on an independent surveyor's/estate agent's valuation of the property).

Formula price equals nominal cost as a proportion of market value:

= £101,000/£165,000

61.2%

=

The section 106 legal agreement would therefore specify the formula price as 61.2% of open market value. Future sale of the property must be at 61.2% of whatever the open market value is at that point in time. Thus the property will go up or down in value in line with market prices.

If You Need to Sell in the Future

The value of the property is set in the section 106 legal agreement, as a percentage of open market value.

Resale of the property must be to a marketing plan that has been agreed with the Council, as required by the legal agreement. It must be offered for sale at the formula price for six months. Persons wishing to purchase the property must meet the Council's criteria for being in housing need (see Appendix A).

Over six months, the pool of potential purchasers widens from the local area, then Monmouthshire-wide, then to the Council or one of the Council's nominated partners and finally to anyone else. This is known as the cascade mechanism. The details of which are specified in the section 106 legal agreement for the property.

In the highly unlikely event of an owner being unable to sell at the formula price in this six month period, he/she may apply to have the formula price removed. If the Council agrees to its removal, then half of the difference between the affordable and the open market value will be recouped by the Council and used towards the provision of affordable housing elsewhere.

These requirements have been reached in discussion with mortgage lenders to ensure that they satisfy most mortgage lenders' criteria. They provide a balance between trying to ensure that affordable properties remain affordable in perpetuity, prioritising local people, and minimising the financial risks for lenders.

Lifetime Homes Standards

All affordable homes must be built to the lifetime homes standard to ensure that they are accessible and can be easily adapted should their occupiers experience mobility difficulties in the future. Homes built to this standard are "future-proofed" not only for the potential needs of their occupiers, but also for the needs of visiting friends and relatives. The Lifetime Homes standard requires the following:

Access

- 1. Where car parking is adjacent to the home, it should be capable of enlargement to attain 3.3metres width.
- 2. The distance from the car parking space to the home should be kept to a minimum and should be level or gently sloping.
- 3. The approach to all entrances should be level or gently sloping (Gradients for paths should be the same as for public buildings in the Building Regulations).
- 4. All entrances should be illuminated and have level access over the threshold and the main entrance should be covered.

5. Where homes are reached by a lift, it should be wheelchair accessible.

Inside the Home

- 6. The width of internal doorways and halls should conform to Part M of the Building Regulations, except where approach is not head on and the hallway is less than 900mm clear width, in which case the door should be 900mm rather than 800mm wide. Entrance level doorways should have a 300mm nib or wall space adjacent to the leading edge of the door.
- 7. There should be space for the turning of wheelchairs in kitchens, dining areas and sitting rooms and adequate circulation space for wheelchair users elsewhere.
- 8. The sitting room (or family room) should be at entrance level.
- 9. In houses of two of more storeys, there should be space on the ground floor that could be used as a convenient bed space.
- 10. There should be a downstairs toilet which should be wheelchair accessible, with drainage and service provision enabling a shower to be fitted at any time.
- 11. Walls in bathrooms and toilets should be capable of taking adaptations such as handrails.
- 12. The design should incorporate provision for a future stair lift and a suitably identified space for potential installation of a through-the-floor lift from the ground to the first floor, for example to a bedroom next to the bathroom.
- 13. The bath/bedroom ceiling should be strong enough, or capable of being made strong enough, to support a hoist at a later date. Within the bath/bedroom wall provision should be made for a future floor to ceiling door, to connect the two rooms by a hoist.
- 14. The bathroom layout should be designed to incorporate east of access probably from a side approach, to the bath and WC. The wash basins should also be accessible.

Fixtures and Fittings

- 15. Living room window glazing should begin at 800mm or lower, and windows should be easy to open/operate.
- 16. Switches, sockets and service controls should be at a height usable by all (i.e. between 600mm and 1200mm from the floor).

Do you qualify for affordable housing?

The Council wishes to make it as easy as possible for residents to be able to find out if they qualify for the 'Build Your Own Single Plot' affordable home.

Applicants must demonstrate:

That they have a suitable plot of land (this is assessed by a planning officer) That they are in need of a house in the area and would contribute towards community sustainability That they have strong local connections and need to live in the area where they propose to build That they are unable to secure a suitable home currently available on the open market

Local Housing Need Strong Local Connections & Need to Live in the Affordability and Availability of Housing in the Local Area Area No home of your own – e.g. living with • your parents If buying your mortgage should not be • Parents are permanent residents in the Current housing not suitable for current more than 25% of your gross household area needs Parents were permanently resident in income Housing Association tenant but would the area at the time of the applicants If renting, your rent should be less than ٠ like to become an owner-occupier birth and applicant was a permanent 25% of your income resident of the area for 5 continuous Your total household income is not large years as a child enough to buy a suitable house on the Currently living in the area and have open market been for 5 continuous years There are no suitable properties in the • Currently employed in the area area Have an offer of work in the area Applicant needs to live in the area to care for a relative or receive support/childcare

What are the main housing need, local connection and affordability qualification criteria?

For more information please contact Shirley Wiggam, Senior Strategy & Policy Officer on 01633 644474

APPENDIX 3

Rural Allocations Policy

APPENDIX 3 Rural Allocations Policy



Affordable Housing

Rural Allocations Policy

The purpose of the policy is to ensure that homes developed for local people are allocated as intended. This policy is to be used in addition to both Monmouthshire County Council's Common Allocations Policy and any other or succeeding allocations policy for letting of affordable housing in Monmouthshire.

The Registered Social Landlord requires assurance for its future business security that the local connection policy will not be allowed to cause empty properties. There is flexibility built into this policy to allow a broadening of both occupancy levels and geographical connection in order to allow properties to be tenanted swiftly and therefore ensure that the affordable housing resource is utilised.

The Rural Allocations Policy will be used to allocate the first 10 homes on all new housing sites and on all subsequent lettings of these properties (once identified via the first round of lettings) in rural areas of Monmouthshire other than:

• The main settlements of Abergavenny, Caldicot, Chepstow, Monmouth and Usk (Abergavenny includes the waiting list areas of Mardy and Croesonnen and the settlement of Monmouth includes the waiting list area of Wyesham)

Geographical Criteria

The aim of this policy is to ensure that households with strong links to rural areas are given the opportunity to remain in these communities thus helping to maintain sustainability in the future. The local qualification will be based on villages within the Community Council boundary where the properties are located and then will cascade out to the immediately adjoining communities using community council boundaries.

As there are some rural areas in Monmouthshire where development is unlikely due to land supply and topography, the Council reserves the right to widen qualification to a neighbouring Community Council on occasions where there is a proven local need.

Under Occupation

Priority will be given to applicants who have a local connection and who fully occupy a property in line with local housing allowance size criteria. One spare room will be considered whereupon a tenancy is affordable or there are exceptional circumstances. In the case where there are more applications received that meet the rural housing lettings criteria than there are properties to allocate, these applications will then be assessed to the current allocation policy.

Rural Housing Lettings Criteria

In priority order:

- 1. Applicants who have lived in the community (defined as the Community Council area) for a continuous period of at least 5 years at the time of application and are owed a reasonable preference as defined by the Housing Act 1996.
- 2. Applicants who have lived in the community (defined as the Community Council area) for a continuous period of at least 5 years at the time of application and who need to live in the community in order to provide support to a dependent child or adult or to receive support from a principal carer.
- 3. Applicants who have lived in the community (defined as the Community Council area) for a continuous period of at least 5 years at the time of application and who are principally (> 20 hours per week) employed in the community (defined as the Community Council area).
- 4. Applicants who have lived in the community (defined as the Community Council area) for a continuous period of at least 5 years at the time of application or those who have lived in the community for a period of five years but have had to move out of the area to access accommodation.
- 5. Applicants who have previously lived in the community for a period of at least 5 years and who need to move to the community in order to provide support to a dependent child or adult or to receive support from a principal carer.
- 6. Applicants who have been principally (> 20 hours per week) employed in the community (defined as the Community Council area) for a continuous period of at least 5 years.
- 7. Applicants who have previously lived in the community for a period of at least 5 years.
- 8. Applicants with a firm offer of employment in the community and who would otherwise be unable to take up the offer because of a lack of affordable housing.

Applicants will be prioritised using the above criteria, however, if more than one applicant has the same priority, the applicant who has lived (or previously lived) in the Community Council area for the longest will be given priority. Applicants who have the same priority and who will be fully occupying the property will be given priority over those applicants who have the same priority and who will be same priority and who will be under-occupying.

In the event there is no suitable [insert Community Council] applicant, these criteria will then be applied in the same order to applicants from immediately adjoining communities as set out above. Should there be no suitable applicant from the Community Council area where the properties are located or from the immediately Reviewed 11th January 2013

adjoining Community Council areas then the properties will be allocated to applicants with a connection to Monmouthshire in line with the Monmouthshire Homesearch Allocations Policy.

It should be noted however that the Council reserves the right to nominate applicants for rural vacancies, who do not meet the above criteria, where it is considered that the circumstances of the individual case warrant special consideration. Such cases can only be considered for the offer once the decision has been agreed by the Common Housing Register Operational Sub Group and the Head of Housing and Communities.

Evidence of Local Connection

In all cases, the applicant will be expected to demonstrate their local connection, for example by providing service bills, bank statements, medical registration documents and so forth. Applicants living at home with parents and looking to leave home for the first time would be expected to provide evidence to show that they have local criteria which may include evidence that their parents have achieved the local connection.

Applicants not living in the Community, but who are applying for reasons of employment must provide evidence to show that they are principally employed within the area, including the date of commencement of employment and confirmation from their employer of employment status, and whether this is likely to continue for the foreseeable future.

Applicants will also be asked to consent to the landlord making enquiries of the electoral register and council tax records should it be necessary to confirm local connection.

Future Voids

The properties identified for each site will remain ear marked for all future lettings. Therefore all future lettings for these properties will also be carried out as per this policy.

Monitoring

The Council will ensure that lettings through this policy will not dominate the main allocation scheme. The Rural Allocations Policy will be monitored on an ongoing basis to ensure that overall reasonable preference for allocation in Monmouthshire is given to applicants in the reasonable preference groups.

The policy will also be monitored in order to assess its impact, the outcome of which will be regularly reported.

The policy will also be monitored to ensure that void properties are re-let to qualifying households who satisfy the Rural Allocations Policy.

APPENDIX 4

Draft Standard Section 106 Agreement for Affordable Housing Financial Contributions

DATED

Planning obligation under section 106 of the Town and Country Planning Act 1990 (as amended) relating to land at [ADDRESS]

between

COUNCIL

and

OWNER

and

[MORTGAGEE]

Page 101

CONTENTS

-			
CL	AU	SE	

1.	Interpretation
2.	Statutory provisions
3.	Conditionality
4.	Covenants to the Council
5.	Covenants by the Council
6.	Indexation
7.	Mortgagee's consent
8.	Release
9.	Determination of deed
10.	Local land charge
11.	Council's costs
12.	Interest on late payment
13.	Ownership
14.	Reasonableness
15.	Cancellation of entries
16.	Disputes7
17.	No fetter of discretion7
18.	Waiver
19.	Future Permissions
20.	Agreements and Declarations7
21.	Notices
22.	Third party rights
23.	Value added tax9
24.	Governing Law9

SCHEDULE

Schedule 1	OWNER'S COVENANTS TO THE COUNCIL	
SCHEDULE 2	COVENANTS BY THE COUNCIL	2

ANNEX

ANNEX A.	PLAN
ANNEX B.	DRAFT PLANNING PERMISSION
ANNEX C.	SELF BUILD EXEMPTION FORMS Forms 1 and 2
ANNEX D.	DEED OF VARIATION

THIS DEED is dated [DATE]

- (1) [NAME OF COUNCIL] of [ADDRESS OF COUNCIL] (Council).
- (2) [NAME OF OWNER] of [ADDRESS OF OWNER] (Owner).
- (3) [[FULL COMPANY NAME] incorporated and registered in England and Wales with company number [NUMBER] whose registered office is at [REGISTERED OFFICE ADDRESS] (Mortgagee).]

BACKGROUND

- (A) The Council is the local planning authority for the purposes of the TCPA 1990 for the area in which the Property is situated.
- (B) The Owner is the freehold owner of the Property [subject to a mortgage in favour of the Mortgagee but otherwise] free from encumbrances.
- (C) The Owner has made the Planning Application and is proposing to carry out the Development.
- (D) [The Mortgagee is the registered proprietor of the charge dated [DATE] referred to in entry number [NUMBER] of the charges register of Title number [NUMBER] and has agreed to enter into this deed to give its consent to the terms of this deed.]
- (E) The Council having regard to the provisions of the [Local Plan OR Unitary Development Plan] and to all other material considerations resolved that Planning Permission should be granted for the Development subject to the prior completion of this deed.
- (F) The parties have agreed to enter into this Agreement with the intention that the obligations contained in this Agreement may be enforced by the Council against all Owners, the Developer and their respective successors in title.

AGREED TERMS

1. INTERPRETATION

The following definitions and rules of interpretation apply in this deed:

1.1 Definitions:

Affordable Housing: social rented, intermediate rented and low cost home ownership, provided to eligible households, the total cost (including service charges) of which will be available and affordable to persons whose needs are not met by the market. Eligibility is determined with regard to local incomes and local house prices. Affordable housing should include provisions to remain at an affordable price for future eligible households or for subsidy to be recycled for alternative affordable housing provision as set out in schedules 2 and 3.



Base Rate: the higher of [5%] and the base rate from time to time of Barclays Bank plc.

Commencement of Development: the carrying out in relation to the Development of any material operation as defined by section 56(4) of the TCPA 1990 [but disregarding for the purposes of this deed and for no other purpose, the following operations: demolition works; site clearance; ground investigations; site survey works; temporary access construction works; archaeological investigation; and erection of any fences and hoardings around the Property.]

Completion of Development: the issuing of a compliance certificate for this development issued under either regulation 17 (completion certificates) of the Building Regulations or section 51 of the Building Act 1984 (final certificates)

Commence and Commences shall be construed accordingly.

Commencement Date: the date Development Commences.

Default Interest Rate: 4% per annum above the Base Rate.

Development: the development of the Property authorised by the Planning Permission.

Development Site: the land at [DESCRIPTION **OR** ADDRESS] shown edged red on the Plan and registered at HM Land Registry with absolute title under title number(s) [NUMBER[S]].]

Form 1: Self Build Exemption Claim Form to be submitted prior to completion of the Development.

Form 2: Self Build Exemption Claim Form to be submitted within 6 months of occupation of the self-build dwelling.

Index Linked: increased in accordance with the following formula:

Amount payable = the payment specified in this deed x (A/B) where:

A= the figure for the [Retail Prices Index (All Items)] that applied immediately preceding the date the payment is due.

B= the figure for the [Retail Prices Index (All Items)] that applied when the index was last published prior to the date of this deed.

Occupation and Occupied: occupation for the purposes permitted by the Planning Permission.

Plan: the plan attached as Annex A.

Planning Application: the application for [FULL **OR** OUTLINE] planning permission registered by the Council on [DATE] under reference number [NUMBER].

Planning Permission: the planning permission to be granted by the Council in respect of the Planning Application [in the draft form attached as Annex B].

Retail Price Index: the retail price index compiled and published by the Office of National Statistics

Self Build: all homes built or commissioned by individuals or groups of individuals for their own use, either by building the home on their own or working with builders.

TCPA 1990: Town and Country Planning Act 1990.

VAT: value added tax chargeable under the Value Added Tax Act 1994 and any similar replacement tax and any similar additional tax.

Working Day: any day which is not a Saturday, a Sunday, a bank holiday or a public holiday in Wales

- 1.2 Clause headings shall not affect the interpretation of this deed.
- 1.3 A **person** includes a natural person, corporate or unincorporated body (whether or not having separate legal personality).
- 1.4 A reference to a **company** shall include any company, corporation or other body corporate, wherever and however incorporated or established.
- 1.5 Unless the context otherwise requires, words in the singular shall include the plural and in the plural shall include the singular.
- 1.6 Unless the context otherwise requires, a reference to one gender shall include a reference to the other genders.
- 1.7 A reference to any party shall include that party's personal representatives, successors and permitted assigns and in the case of the Council the successors to its respective statutory functions.
- 1.8 Unless the context otherwise requires, a reference to a statute or statutory provision is a reference to it as amended, extended or re-enacted from time to time.
- 1.9 Unless the context otherwise requires, a reference to a statute or statutory provision shall include any subordinate legislation made from time to time under that statute or statutory provision.
- 1.10 A reference to **writing** or **written** [includes fax but not e-mail **OR** excludes faxes and e-mail].
- 1.11 A reference to **this deed** or to any other deed or document referred to in this deed is a reference to this deed or such other deed or document as varied or novated (in each case, other than in breach of the provisions of this deed) from time to time.
- 1.12 References to clauses and Schedules are to the clauses and Schedules of this deed.



- 1.13 An obligation on a party not to do something includes an obligation not to allow that thing to be done.
- 1.14 Any words following the terms **including**, **include**, **in particular**, **for example** or any similar expression shall be construed as illustrative and shall not limit the sense of the words, description, definition, phrase or term preceding those terms.
- 1.15 Where an obligation falls to be performed by more than one person, the obligation can be enforced against every person so bound jointly and against each of them individually.

2. STATUTORY PROVISIONS

- 2.1 This deed constitutes a planning obligation for the purposes of section 106 of the TCPA 1990, section 111 of the Local Government Act 1972, [section 1 of the Localism Act 2011 **OR** section 2 of the Local Government Act 2000] and any other enabling powers.
- 2.2 The covenants, restrictions and obligations contained in this deed are planning obligations for the purposes of section 106 of the TCPA 1990 and are entered into by the Owner with the intention that they bind the interests held by those persons in the Property and their respective successors and assigns.
- 2.3 The covenants, restrictions and obligations contained in this deed are enforceable by the Council in accordance with section 106 of the TCPA 1990.

3. CONDITIONALITY

With the exception of clauses 2, 3, [7],10,11, 13, 16, 17, 19, 20, 21, 22 and 24 [OTHER RELEVANT CLAUSES] (which take effect immediately), this deed is conditional on the grant and issue of the Planning Permission.

4. COVENANTS TO THE COUNCIL

The Owner [and the Mortgagee] covenant[s] with the Council to:

- (a) observe and perform the covenants, restrictions and obligations contained in Schedule 1.
- (b) give at least [NUMBER] Working Days written notice to the Council of the intended Commencement Date.

5. COVENANTS BY THE COUNCIL

The Council covenants with the Owner to observe and perform the covenants, restrictions and obligations contained in Schedule 2.

6. INDEXATION

- 6.1 All financial contributions payable to the Council shall be Index Linked.
- 6.2 Where reference is made to an index and that index ceases to exist or is replaced or rebased then it shall include reference to any index which replaces it or any rebased index (applied in a fair and reasonable manner to the periods before and after rebasing under this deed) or in the event the index is not replaced, to an alternative reasonably comparable basis or index as the Council shall advise the Owner in writing.

7. [MORTGAGEE'S CONSENT

- 7.1 The Mortgagee consents to the completion of this deed and declares that its interest in the Property shall be bound by the terms of this deed as if it had been executed and registered as a land charge prior to the creation of the Mortgagee's interest in the Property.
- 7.2 The Mortgagee shall not be personally liable for any breach of the obligations in this deed unless committed or continuing at a time when the Mortgagee is in possession of all or any part of the Property.]

8. **RELEASE**

No person shall be liable for any breach of a covenant, restriction or obligation contained in this deed after parting with all of its interest in the Property, except in respect of any breach subsisting prior to parting with such interest.

9. **DETERMINATION OF DEED**

The obligations in this deed (with the exception of clause 11) shall cease to have effect if before the Commencement of Development, the Planning Permission:

- (a) expires;
- (b) is varied or revoked other than at the request of the Owner; or
- (c) is quashed following a successful legal challenge.

10. LOCAL LAND CHARGE

This deed is a local land charge and shall be registered as such by the Council.



11. COUNCIL'S COSTS

The Owner shall pay to the Council on or before the date of this deed:

- (a) the Council's reasonable and proper legal costs together with all disbursements incurred in connection with the preparation, negotiation, completion and registration of this deed.
- (b) the sum of £[AMOUNT] as a contribution towards the Council's costs of monitoring the implementation of this deed.

12. INTEREST ON LATE PAYMENT

If any sum or amount has not been paid to the Council by the date it is due, the Owner shall pay the Council interest on that amount at the Default Interest Rate (both before and after any judgment). Such interest shall accrue on a daily basis for the period from the due date to and including the date of payment.

13. OWNERSHIP

- 13.1 The Owner warrants that no person other than the Owner [and the Mortgagee] has any legal or equitable interest in the Property.
- 13.2 [Until the covenants, restrictions and obligations in Schedule 1 have been complied with, the Owner will give to the Council within [NUMBER] Working Days, the following details of any conveyance, transfer, lease, assignment, mortgage or other disposition entered into in respect of all or any part of the Property:
 - (a) the name and address of the person to whom the disposition was made; and
 - (b) the nature and extent of the interest disposed of.]

14. **R**EASONABLENESS

Any approval, consent, direction, authority, agreement or action to be given by the Council under this deed shall not be unreasonably withheld or delayed.

15. CANCELLATION OF ENTRIES

- 15.1 On the written request of the Owner at any time after each or all of the obligations have been performed or otherwise discharged (and subject to the payment of the Council's reasonable and proper costs) the Council will issue a written confirmation of such performance or discharge.
- 15.2 Following the performance and full satisfaction of all the terms of this agreement or if this deed is determined pursuant to clause 9 (and subject to the payment of the Council's reasonable and proper costs and charges) the Council will on the written

request of the Owner cancel all entries made in the local land charges register in respect of this deed.

16. **DISPUTES**

Any dispute, controversy or claim arising out of or relating to this deed, including any question regarding its breach, existence, validity or termination or the legal relationships established by this deed, shall be finally resolved by arbitration in accordance with the Arbitration Act 1996. It is agreed that:

- (a) the tribunal shall consist of [one] arbitrator appointed jointly by the parties;
- (b) in default of the parties' agreement as to the arbitrator, the arbitrator shall be appointed on either party's request by the President for the time being of the Royal Institution of Chartered Surveyors;
- (c) the costs of the arbitration shall be payable by the parties in the proportions determined by the arbitrator (or if the arbitrator makes no direction, then equally); and
- (d) the seat of the arbitration shall be [London].

17. NO FETTER OF DISCRETION

Nothing (contained or implied) in this deed shall fetter or restrict the Council's statutory rights, powers, discretions and responsibilities.

18. WAIVER

No failure or delay by the Council to exercise any right or remedy provided under this deed or by law shall constitute a waiver of that or any other right or remedy. No single or partial exercise of such right or remedy shall prevent or restrict the further exercise of that or any other right or remedy.

19. FUTURE PERMISSIONS

Nothing in this agreement shall prohibit or limit the right to develop any part of the Property in accordance with any planning permission (other than the Planning Permission or modification, variation or amendment thereof) granted after the date of the Planning Permission.

20. AGREEMENTS AND DECLARATIONS

The parties agree that:

(a) nothing in this deed constitutes a planning permission or an obligation to grant planning permission; and



(b) nothing in this deed grants planning permission or any other approval, consent or permission required from the Council in the exercise of any other statutory function.

21. NOTICES

- 21.1 Any notice [or other communication] to be given under this deed must be in writing and must be:
 - (a) delivered by hand; or
 - (b) sent by pre-paid first class post or other next working day delivery service.
- 21.2 Any notice [or other communication] to be given under this deed must be sent to the relevant party as follows:
 - (a) to the Council at [ADDRESS] marked for the attention of [NAME/POSITION];
 - (b) to the Owner at [ADDRESS] marked for the attention of [NAME/POSITION];
 - (c) [to the Mortgagee at [ADDRESS] marked for the attention of [NAME/POSITION]]

or as otherwise specified by the relevant party by notice in writing to each other party.

- 21.3 Any notice [or other communication] given in accordance with clause 21.1 and clause 21.2 will be deemed to have been received:
 - (a) if delivered by hand, on signature of a delivery receipt [or at the time the notice or document is left at the address] provided that if delivery occurs before 9.00 am on a Working Day, the notice will be deemed to have been received at 9.00 am on that day, and if delivery occurs after 5.00 pm on a Working Day, or on a day which is not a Working Day, the notice will be deemed to have been received at 9.00 am on the next Working Day; or
 - (b) if sent by pre-paid first class post or other next working day delivery service, at [9.00 am] on the [second] Working Day after posting.
- 21.4 A notice given under this deed shall not be validly given if sent by fax or e-mail.
- 21.5 This clause does not apply to the service of any proceedings or other documents in any legal action or, where applicable, any arbitration or other method of dispute resolution.

22. THIRD PARTY RIGHTS

A person who is not a party to this deed shall not have any rights under the Contracts (Rights of Third Parties) Act 1999 to enforce any term of this deed.

23. VALUE ADDED TAX

- 23.1 Each amount stated to be payable by the Council or the Owner to the other under or pursuant to this deed is exclusive of VAT (if any).
- 23.2 If any VAT is at any time chargeable on any supply made by the Council or the Owner under or pursuant to this deed, the party making the payment shall pay the other an amount equal to that VAT as additional consideration on receipt of a valid VAT invoice.

24. GOVERNING LAW

This deed and any dispute or claim arising out of or in connection with it or its subject matter or formation (including non-contractual disputes or claims) shall be governed by and construed in accordance with the law of England and Wales as it applies in Wales.

This document has been executed as a deed and is delivered and takes effect on the date stated at the beginning of it.

The common seal of MONMOUTHSHIRE COUNTY COUNCIL was affixed to this document in the presence of:

Member of Council

Authorised signatory

Signed as a deed by [NAME OF OWNER] in the presence of:

.....

[SIGNATURE OF WITNESS] [NAME, ADDRESS [AND OCCUPATION] OF WITNESS]

Executed as a deed by [NAME OF MORTGAGEE] acting by [NAME OF FIRST DIRECTOR], a director and [NAME OF SECOND DIRECTOR OR SECRETARY], [a director **OR** its secretary]

[SIGNATURE OF OWNER]

[SIGNATURE OF FIRST DIRECTOR] Director

[SIGNATURE OF SECOND DIRECTOR OR SECRETARY] [Director **OR** Secretary]

OR

Executed as a deed by [NAME OF MORTGAGEE] acting by [NAME OF DIRECTOR], a director, in the presence of:

..... [SIGNATURE OF WITNESS] [NAME, ADDRESS [AND OCCUPATION] OF WITNESS]

[SIGNATURE OF DIRECTOR] Director

Schedule 1 Owner's Covenants to the Council

1. AFFORDABLE HOUSING CONTRIBUTION

On or before the date of completion or the date of occupation (whichever is the earliest) to pay to the Council the sum of $\pounds[AMOUNT]$ towards the cost of providing off site affordable housing within Monmouthshire.

The Owner covenants that should they successfully claim exemption (as self-build applicants) through submitting forms 1 and 2 that they will remain liable for this payment if they do not reside at the dwelling for a minimum of 3 years from the date upon which occupation commenced.

Schedule 2 Covenants by the Council

1. AFFORDABLE HOUSING CONTRIBUTION

- 1.1 Not to use any part of the Contribution other than for the purposes for which it was paid (whether by the Council or another party).
- 1.2 In the event that the Contribution has not been spent or committed for expenditure by the Council within 5 years following the date of receipt of the Contribution the Council shall refund to the Owner any part of the Contribution which has not been spent or committed for expenditure, together with any accrued interest.
- 1.3 The Council covenants that upon receipt of Form 1 prior to the completion of the development that the development or part of the development consists of a self-build dwelling for occupation by the Owner that the Council will not request the Affordable Housing Contribution in respect of that dwelling on the due date and payment shall be deferred pending receipt of Form 2 from the Owner.
- 1.4 Form 2 must be submitted within 6 months of occupation of the potentially exempt dwelling with evidence that it is the Owner's primary residence as set out in Form 2. Should Form 2 not be received the Owner will remain liable for the contribution.
- 1.5 If Form 2 is submitted and the Owner occupies the dwelling for a minimum of 3 years the Council shall vary the s106 Agreement to reflect that the identified dwelling will not attract the contribution.

Annex A. Plan

Annex B. Draft Planning Permission

Annex C. Self-Build Exemption Claim Forms 1 and 2

Self Build Exemption Claim Form 1

An exemption for a self build home must be granted prior to the completion of the development. Notice must be received by the Monmouthshire County Council Planning Department prior to the date of completion of the development. The applicant will otherwise be liable for the full charge.

Form 2 of the self build exemption claim must be submitted to Monmouthshire County Council Planning Department within six months of the occupation of the development. The applicant will otherwise be liable for the full charge.

Please complete the form using block capitals and black ink and send to Monmouthshire County Council Planning Department.

Section A: Claiming Exemption – General Information

To be completed by the individual(s) claiming self build exemption.

1. Application Details :

application for relief is less than 200,000 Euro

Applicant		
Name:		
Planning Porta	al Reference (if applicable):	
Local authorit	ty planning application number (if allocated):	
Please provide	le the full postal address of the application site:	

If postal address/postcode not known, or original relief claim was submitted with reference to grid reference, please provide:

Easting:		Northing:		
Descriptio	on:			
Section	B: Self Build Declaration			
I declare	that this is a "self build project" as defined	below		
	that I will occupy the premises as my sole o on of the property	or main reside	ence for a period of 3 years from	
Claim Fo	that I will provide the required supporting m 2' within 6 months of occupation of the t in the contribution becoming payable		-	
I declare	the amount of de minimis State aid receive	d in the last	three years prior to submission of this	

'Self Build' for these purposes is defined as all homes built or commissioned by individuals or groups of individuals for their own use, either by building the home on their own or working with builders.

'Completion' for these purposes is defined as the issuing of a compliance certificate for this development issued under either regulation 17 (completion certificates) of the Building Regulations 2010 or section 51 of the Building Act 1984 (final certificates).



Declaration

I confirm that the details given are correct.

I understand:

That my claim for exemption will lapse where **Form 2** is not submitted prior to occupation of the chargeable development to which this exemption applies.

Name – Claimant:	Date (DD/MM/YYYY):

On receipt of this application Monmouthshire County Council Planning Department will make a decision on your claim as soon as practicable and inform the amount of affordable housing contribution relief granted in writing. You **must** then submit **Form 2** to the collecting authority within 6 months of occupation. Failure to do so will result in the affordable housing contribution charge becoming payable in full.

Self Build Exemption Claim Form 2 To be submitted within 6 months of occupation of the self build dwelling

Please note that 'Completion' is defined as the issuing of a compliance certificate for this development issued under either regulation 17 (completion certificates) of the Building Regulations 2010 or section 51 of the Building Act 1984 (final certificates).

This form must be sent to the Monmouthshire County Council Planning Department within 6 months of the occupation of the self build dwelling. The applicant may otherwise be liable for the full affordable housing contribution.

Please complete the form using block capitals and black ink and send to Monmouthshire County Council Planning Department.

Section A: Claiming Exemption – General Information

To be completed by the individual(s) claiming self build exemption.

Application Details Applicant

Name:

....

Local authority planning application number (if allocated):

Please provide the full postal address of the application site:

If postal address/postcode not known, or original relief claim was submitted with reference to grid reference, please provide:

Easting:		Northing:					
Descriptio	on:						
Section	B: Submission of Evidence						
	nfirm below what evidence you are provid	ing to suppo	rt your c	laim for self	build exem	ption.	
1. Please	enclose a copy of all of the following items	5:					
	pliance certificate for this development iss tion 17 (completion certificates) of the Bui			l0 or			
-	tion 51 of the Building Act 1984 (final certi		.10113 201				
		- / /	_ [

what date was the compliance certificate issued (DD/MM/YYYY)?	

(b) Title deeds of the property to which this exemption relates (freehold or leasehold)
(c) Council Tax certificate

Section B: Submission of Evidence continued

2. Please enclose two further proofs of occupation of the home as sole or main residence

Please enclose a copy of two of the following items showing your name and address of the property:

Utility Bill		
Bank Stater	nent	
Local electo	oral roll registration	
3. Please also enclose a copy of one of the follo	wing:	
(a) An approved claim from HM Revenue and C 'VAT431NB: VAT refunds for DIY housebuilders		
(b) Proof of a specialist Self Build or Custom Bu development	ild Warranty* for your	
(c) Proof of an approved Self Build or Custom B	uild Mortgage** from	
A bank or building society for your developmen	ıt 📖	

*A Self Build or Custom Build Warranty is a warranty and Certificate or Approval issued by a Warranty provider which provides a 'latent defects insurance' policy and which is accompanied by certified Stage Completion Certificates (SCC) issued to the owner/occupier of the home.

**A Self Build or Custom Build Mortgage is an approved mortgage to arrange to purchase land and/or fund the cost of erecting a home where the loan funds are paid to the owner/occupier in stages as the building works progress to completion.

Declaration

I/We confirm that the details given are correct.

Name:

Date (DD/MM/YYYY):

Annex D. Deed of Variation

The Deed of Variation will confirm that the identified dwelling on the plan annexed is no longer liable for any affordable housing contribution.

APPENDIX 5 Extract from LDP Monitoring Framework

Affordable Housing

Strategic Policy: S4 Affordable Housing **LDP Objectives Supported**: 1, 3, and 4 **Other LDP Policies**: SAH1-10, SAH11

Monitoring Aim / Outcome	Indicator	Target	Trigger for Further Investigation	Source Data / Monitoring Method
To provide 960 affordable dwelling units over the plan period	The number of additional affordable dwellings built* over the plan period	Deliver 96 affordable dwellings per annum 2011-2021 (total of 960 over the plan period)	Further investigation if 10% less or greater than the LDP strategy build rate for 2 consecutive years	JHLAS / S106 monitoring
	Number of affordable dwellings secured on new housing sites	 35% of the total number of dwellings to be affordable on sites of 5 or more dwellings in the Main Towns and Rural Secondary Settlements identified in Policy S1 25% of the total number of dwellings to be affordable on sites of 5 or more dwellings in the Severnside Settlements as identified in Policy S1 60% of the total number of dwellings to be affordable on sites of 3 or more dwellings in the Main Villages identified in Policy S1 Minor Villages: sites with capacity for 4 dwellings make provision for 3 to be affordable; and sites with capacity for 3 dwellings make provision for 2 to be affordable. 	Further investigation if the proportion of affordable housing achieved on development sites in each area falls below the requirement set out in Policy S4	JHLAS / planning applications database / S106 monitoring

Page 124

Monitoring Aim / Outcome	Indicator	Target	Trigger for Further Investigation	Source Data / Monitoring Method
	Number of affordable dwellings permitted / built on Main Village sites as identified in Policy SAH11	Main Village sites to collectively deliver 20 affordable dwellings per annum 2014-2021	Further investigation if 10% less or greater than the target build rate for 2 consecutive years from 2014	JHLAS / planning applications database / S106 monitoring
	Number of affordable dwellings built through rural exception schemes	No target	None	JHLAS/ planning applications database
	Affordable housing percentage target in Policy S4	Target to reflect economic circumstances	Further investigation if average house prices increase by 5% above the base price of 2012 levels sustained over 2 quarters	Home Track / Land Registry

Page 125

200

APPENDIX 6 Examples of Affordable Housing Financial Contribution Calculations

APPENDIX 6 Examples of Affordable Housing Financial Contribution Calculations

i) For a two dwelling scheme in a rural area with a 35% affordable housing requirement, the financial contribution to meet a standard need for a 4 person 2 bed dwelling would be calculated as follows:

Two dwellings at 35% = 0.70

Toolkit calculates a financial contribution of the equivalent of 0.70 of a 4 person 2 bed dwelling for social rent using the assumptions of:

- an open market value for a 4 person 2 bed dwelling of £180,000
- or £138,600 when the developer return (20%) and marketing costs (3%) are taken into account
- an ACG band 5 rate of £175,500
- an RSL contribution to the developer of 42% of ACG (£73,710)
- this would have resulted in a subsidy from the developer if one affordable home was being provided of £64,890 (£138,600 minus £73,710)
- a financial contribution equivalent to 0.70 of the developer subsidy for one affordable home gives an overall financial contribution of £45,423 from the whole development.

ii) For a four dwelling scheme in Severnside with a 25% affordable housing requirement, the financial contribution to meet a standard need for a 4 person 2 bed dwelling would be calculated as follows:

Four dwellings at 25% = 1.00

Toolkit calculates 1.00 of a 4 person 2 bed dwelling for social rent using the assumptions of:

- an open market value for a 4 person 2 bed dwelling of £140,000
- or £107,800 when the developer return (20%) and marketing costs (3%) are taken into account
- an ACG band 4 rate of £161,600
- a RSL contribution to the developer of 42% of ACG (£67,872)
- this would result in a subsidy from the developer if one affordable home was being provided of £39,928 (£107,800 minus £67,872)
- a financial contribution equivalent to 1.0 of the development subsidy for one affordable home gives an overall financial contribution of £39,928 from the whole development

iii) For a 4 dwelling scheme in a Main Town with a 35% affordable housing requirement, the financial contribution to meet a standard need for a 5 person 3 bed dwelling would be calculated as follows:

Four dwellings at 35% = 1.40

Toolkit calculates 1.40 of a 5 person 3 bed dwelling for social rent in ACG Band 5 using the assumptions of:

• an open market value for a 5-person 3-bed dwelling of £190,000

- or £146,300 when the developer return (20%) and marketing costs (3%) are taken into account
- an ACG band 5 rate of £194,200
- an RSL contribution to the developer of 42% of ACG (£81,564)
- this would result in a subsidy from the developer if one affordable home was being provided of £64,736 (£146,300 minus £81,564)
- a financial contribution equivalent to 1.40 of the developer subsidy for one affordable home gives an overall financial contribution of £90,630 from the whole development

APPENDIX 7 Checklist for Assessing Affordable Housing Requirements

A. Policy S4: Checklist for assessing affordable housing requirements in Main Towns, Rural Secondary Settlements and Severnside Settlements

A1. Establish the net site area and calculate the net capacity of the site based on an assumed achievable density of 30 dwellings per hectare. A2. THE CAPACITY OF THE SITE MEETS THE THRESHOLD OF 5 OR A3. THE CAPACITY OF THE SITE DOES NOT MEET THE THRESHOLD OF 5 MORE. Affordable housing should be provided on site at a rate **OR MORE.** A financial contribution will be required towards affordable of 35% in Main Towns and Rural Secondary Settlements and 25% housing in the housing market in which the site is located. (See Section in Severnside Settlements, subject to A.2.a) and A.2.b) below. B). A.2.a) Does the development achieve 30 A.2.b) Does applying the proportion of dwellings per hectare? affordable housing required to the total number of dwellings result in a whole number? NO (and there is not a mate-YES Percentage of rial non-compliance with affordable housing Policy DES1 i), which gener-NO required will be ally requires a density of 30 dwellings per hectare). based on the The figure will be rounded to the nearest whole Percentage of affordable number of number (where half rounds up). dwellings housing required will be based on the agreed proposed in the planning capacity of the site rather application. than a theoretical capacity of

30 dwellings per hectare.

B.1. Does the capacity of the site fall below the threshold at which affordable housing is required?

i.e. 5 or more dwellings in Main Towns, Rural SecondarySettlements and Severnside Settlements.3 or more dwellings in Main or Minor Villages, or, Conversion

schemes in the Open Countryside.

YES

Prior to obtaining planning permission the applicant will need to enter into a S106 agreement (see Appendix 4 for standard agreement) to pay a financial contribution towards affordable housing in the housing market in which the site is located **(subject to B.2. below).** The required contribution will be established by using the Affordable Housing Contribution Calculator and can be obtained from the Council's Housing Strategy Officer. The affordable housing contribution will be liable to be paid on completion and prior to occupation of each dwelling to which the payment relates.

B.2. Is the development to be carried out by a 'self-builder? See definition in Appendix 4.

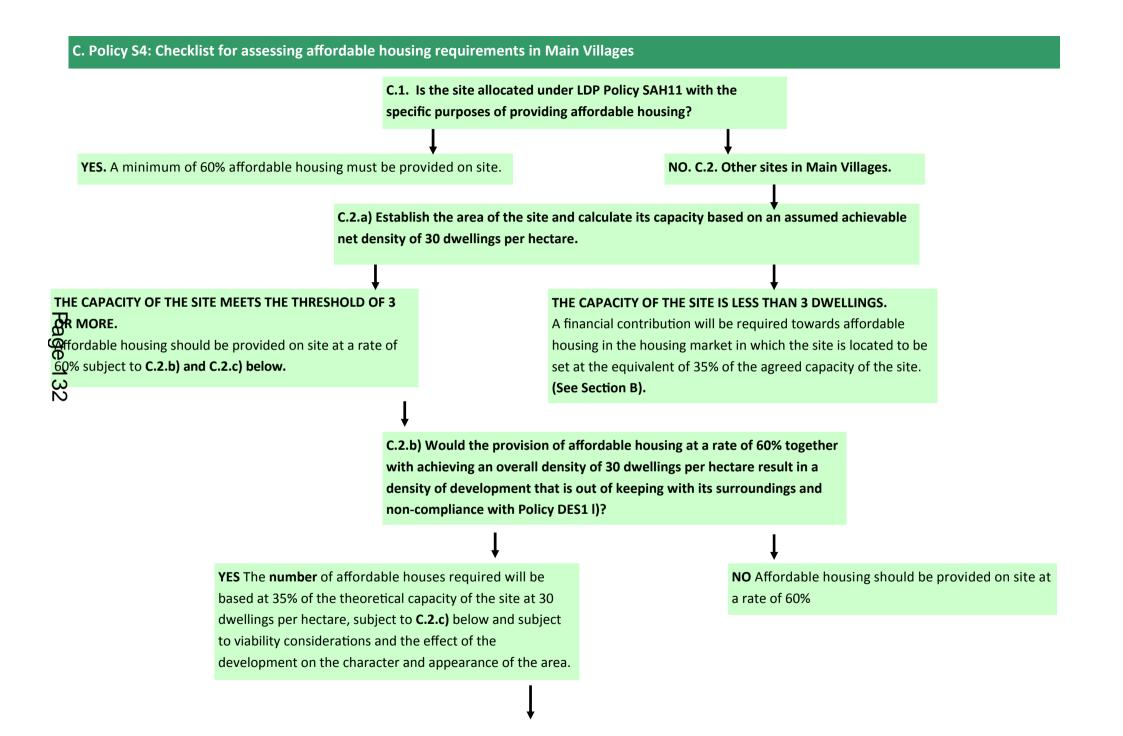
YES

The developer will need to apply prior to the completion and occupation of the dwelling to which the payment relates for the S106 agreement to be amended to give an exemption from the affordable housing contribution.

NO

The affordable housing contribution will be liable to be paid on completion and prior to occupation of each dwelling to which the payment relates.

NO Go to Section A.



C. Policy S4: Checklist for assessing affordable housing requirements in Main Villages (Continued)

C.2.c) Is the site too small or restricted to achieve an acceptable standard of design and layout if the affordable housing was provided on site?

YES

A financial contribution will required towards affordable housing in the housing market area in which the site is located, to be set at the equivalent of 35% of the agreed capacity of the site.

NO

Affordable housing should be provided on site at a rate of 35% of the theoretical capacity of the site at 30 dwellings per hectare.

C.2.d) If the proposal relates to the conversion of existing buildings or sub-division of existing dwellings is it impracticable to provide affordable housing within the scheme?

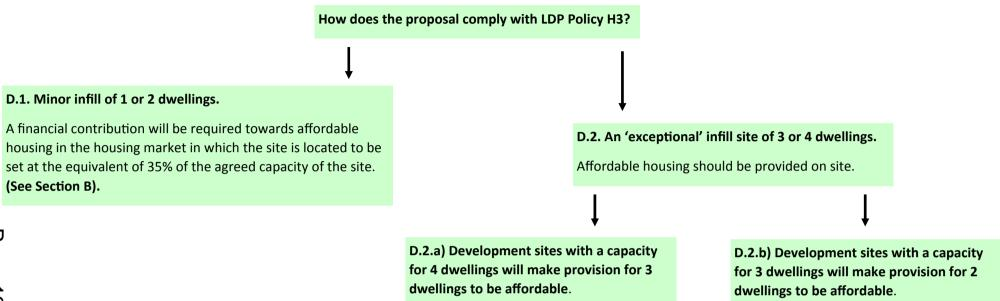
YES

A financial contribution will required towards affordable housing in the housing market area in which the site is located, to be set at the equivalent of 35% of the agreed capacity of the site.

NO

Affordable housing should be provided on site at a rate of 35% of the agreed capacity of the site.

D. Checklist for assessing affordable housing requirements in Minor Villages



E.1. If the proposal relates to the conversion of existing buildings or sub-division of existing dwellings is it impracticable to provide affordable housing within the scheme?

E.2. Is the proposal in the open countryside but considered to be an acceptable 'Departure' application?

YES

A financial contribution will be required towards affordable housing in the housing market area in which the site is located, to be set at the equivalent of 35% of the agreed capacity of the site.

NO

Affordable housing should be provided on site at a rate of 35% of the agreed capacity of the site

YES

Affordable housing should be provided on site at a rate of 35% or a financial contribution will be required towards affordable housing in the housing market area in which the site is located, to be set at the equivalent of 35% of the agreed capacity of the site. E.3. Is the proposal for a development that complies with Rural Exceptions Policy H7, i.e. in a location outside a recognised settlement where residential would not normally be allowed.

YES

Affordable housing should be provided on site at a rate of 100%.

This page is intentionally left blank



Future Generations Evaluation (includes Equalities and Sustainability Impact Assessments)

 Name of the Officer completing the evaluation Martin Davies Phone no: 01633 644826 E-mail: martin.davies33@btinternet.com 	Please give a brief description of the aims of the proposal The Local Development Plan (LDP), which was adopted on 27 February 2014, sets out the Council's vision and objectives for the development and use of land in Monmouthshire, together with the policies and proposals to implement them over the ten year period to 2021. Supplementary Planning Guidance (SPG) sets out guidance on the way in which the policies of the LDP will be applied. The Affordable Housing SPG specifically sets out guidance to support LDP Policies S4 and H7.
-N ame of Service മ ©lanning Policy	Date Future Generations Evaluation form completed 15/11/15

37. 7

Does your proposal deliver any of the well-being goals below? Please explain the impact (positive and negative) you expect, together with suggestions of how to mitigate negative impacts or better contribute to the goal.

Well Being Goal	How does the proposal contribute to this goal? (positive and negative)	What actions have been/will be taken to mitigate any negative impacts or better contribute to positive impacts?
A prosperous Wales Efficient use of resources, skilled, educated people, generates wealth, provides jobs	 Positive contribution: Promoting affordable housing assists in achieving overall prospertity of communities and their residents. Negative contribution: None. The development industry could be adversely affected if affordable housing requirements were excessive but the affordable housing policy has been established 	 Better contribute to positive impacts: Ensure that the policies set out in the SPG are implemented fully and that their effectiveness is monitored on an annual basis Mitigate any negative impacts: The affordable housing requirements are subject to appropriate viability testing as set out in LDP Policy S4. Care

Well Being Goal	How does the proposal contribute to this goal? (positive and negative)	What actions have been/will be taken to mitigate any negative impacts or better contribute to positive impacts?
	following extensive viability testing to ensure that the viability of development is not adversely affected.	will be taken therefore to ensure that the viability of development is not adversely affected.
A resilient Wales Maintain and enhance biodiversity and cosystems that support resilience and an adapt to change (e.g. climate change)	Negative contribution: (a) There will be some general environmental impact from housing development through loss of green fields, encroachment on the countryside etc. (b) A limited number of allocated housing sites are located in rural areas where there is limited public transport and likely to be reliant on the use of the private car.	 Mitigate any negative impacts: (a) It will be ensured that biodiversity, landscape interests etc. are appropriately considered in assessing any planning application and that good standards of design, landscaping etc.are achieved. (b) The LDP policies themselves limit the potential negative impacts by including strict limits on the number of houses allowable in rural villages. This avoids excessive unsustainable travel patterns. The car usage likely to result from the rural allocations policy is considered to be justified because the the primary aim of this policy is to provide affordable housing to enable local people in rural areas to remain in their communities.
A healthier Wales People's physical and mental wellbeing is maximized and health impacts are understood	Positive contribution: Providing appropriate housing can assist in promoting good health, independence and well-being and in bringing forward additional units of housing to meet the specific housing needs of vunerable groups. Negative contribution: None	Better contribute to positive impacts: Ensure that the policies set out in the SPG are implemented fully and that their effectiveness is monitored on an annual basis
A Wales of cohesive communities Communities are attractive, viable, safe and well connected	Positive contribution: Affordable housing makes an important contribution to the sustainability and cohesiveness of our towns and villages by	Better contribute to positive impacts: Ensure that the policies set out in the SPG are implemented fully and that their effectiveness is monitored on an

Well Being Goal	How does the proposal contribute to this goal? (positive and negative)	What actions have been/will be taken to mitigate any negative impacts or better contribute to positive impacts?	
	providing homes that local people on low incomes can afford to live in. Negative contribution: None	annual basis	
A globally responsible Wales Taking account of impact on global well-being when considering local social, economic and environmental wellbeing	The SPG supports the implementation of the Affordable Housing policies of the LDP, which has been subject to a Sustainability Appraisal and Strategic Environmental Assessment to ensure that social, economic and environmental objectives are met, thereby contributing to sustainable development and global well-being.	Ensure that any LDP revision is subject to appropriate Sustainability Appraisal and Strategic Environmental Assessment testing.	
Wales of vibrant culture and Griving Welsh language Culture, heritage and Welsh language are promoted and protected. People are encouraged to do sport, art and recreation	The SPG has a neutral impact on culture, heritage and language, although in general terms affordable housing makes an important contribution to the sustainability and cohesiveness of our towns and villages by providing homes that local people on low incomes can afford to live in.	N/A	
A more equal Wales People can fulfil their potential no matter what their background or circumstances	Positive Contribution: The Affordable Housing SPG should bring positive benefits to Monmouthshire's residents, particularly through increasing the supply of affordable housing in the County. Affordable housing makes an important contribution to the sustainability of our towns and villages by providing homes that local people on low incomes can afford to live in. It also a means of providing low cost homes for first time buyers. A commuted sum also has the potential to bring	Ensure that the policies set out in the SPG are implemented fully and that their effectiveness is monitored on an annual basis	

Well Being Goal	How does the proposal contribute to this goal? (positive and negative)	What actions have been/will be taken to mitigate any negative impacts or better contribute to positive impacts?	
	forward additional units of housing to meet the specific housing needs of vulnerable groups. Affordable Housing policies and residential site allocation policies, as with all LDP policies, have been subject to a Sustainability Appraisal that measures their performance against sustainability objectives. Negative contribution: None		

Sustainable Development Principle	How does your proposal demonstrate you have met this principle?	What has been done to better to meet this principle?
Balancing short term need with long term and planning for the future	The LDP covers the period 2011-21. The SPG supports the implementation of the LDP. By its nature, therefore, it cannot look beyond the next five year period but the SA/SEA of the LDP would have ensured consideration of the impact on future generations. The requirement for affordable housing seeks to balance the short term need for housing development and viability issues with the longer term need to create balanced and sustainable communities with an appropriate proportion of affordable housing.	Ensure that the LDP and its policies have been subject to SA/SEA.

Sustainable Development Principle		How does your proposal demonstrate you have met this principle?	What has been done to better to meet this principle?	
Collaboration objectives	Working together with other partners to deliver	The Draft SPG has been subject to a public consultation, targeted to those who are considered to have a specific interest in the topic but also including all town and community councils, notices in the press. Individuals and organisations currently on the LDP consultation data base have been given the opportunity to request to be notified of the SPG should they wish.	The SPG sets out broad policies that implement LDP policies and do not have specific local impacts in themselves. The housing allocations set out in the LDP, however, were subject to extensive community consultation including notifications to town and community councils and to residents living near the site, who then had the opportunity to make representations to the Council and also to an independent inspector who examined the LDP.	
Page 14 Involvement	Involving those with an interest and seeking their views	The Draft SPG has been subject to a public consultation, targeted to those who are considered to have a specific interest in the topic but also including all town and community councils, notices in the press. Individuals and organisations currently on the LDP consultation data base have been given the opportunity to request to be notified of the SPG should they wish.	The SPG sets out broad policies that implement LDP policies and do not have a specific local impacts in themselves. The housing allocations set out in the LDP, however, were subject to extensive community consultation including notifications to town and community councils and to residents living near the site, who then had the opportunity to make representations to the Council and also to an independent inspector who examined the LDP. The Development Industry, in particular, will be affected by the implementation the affordable housing policies and its observations have been addressed individually, as set out in the Report of Consultation and wherever possible and reasonable appropriate adjustments made.	
Prevention getting worse	Putting resources into preventing problems occurring or	N/A	N/A	

Sustainable Development Principle	How does your proposal demonstrate you have met this principle?	What has been done to better to meet this principle?
Positively impacting on people, economy and environment and trying to benefit all three	The SPG supports the implementation of the LDP which has been subject to a Sustainability Assessment that balances the impacts on Social, Economic and Environmental factors.	The SPG supports the implementation of the LDP which has been subject to a Sustainability Assessment that balances the impacts on Social, Economic and Environmental factors.

3. Are your proposals going to affect any people or groups of people with protected characteristics? Please explain the impact, the evidence you have used and any action you are taking below.

Protected Characteristics	Describe any positive impacts your proposal has on the protected characteristic	Describe any negative impacts your proposal has on the protected characteristic	What has been/will be done to mitigate any negative impacts or better contribute to positive impacts?
Age	See below	None	See below
Disability	See below	None	See below
Gender reassignment	See below	None	See below
Marriage or civil partnership	See below	None	See below
ත භ	See below	None	See below
Religion or Belief	See below	None	See below
<u>−1</u> Bex	See below	None	See below
Sexual Orientation	See below	None	See below
	See below	None	See below
Welsh Language			

Protected Characteristics	Describe any positive impacts your proposal has on the protected characteristic	Describe any negative impacts your proposal has on the protected characteristic	What has been/will be done to mitigate any negative impacts or better contribute to positive impacts?
Page 144	Potential Positive Impact: The Affordable Housing SPG should bring positive benefits to Monmouthshire's residents, particularly through increasing the supply of affordable housing in the County. Affordable housing makes an important contribution to the sustainability of our towns and villages by providing homes that local people on low incomes can afford to live in. It also a means of providing low cost homes for first time buyers. A commuted sum also has the potential to bring forward additional units of housing to meet the specific housing needs of vulnerable groups. Affordable Housing policies and residential site allocation policies, as with all LDP policies, have been subject to a Sustainability Appraisal that measures their performance against sustainability objectives.		Ensure that the policies set out in the SPG are implemented fully and that their effectiveness is monitored on an annual basis

4. Council has agreed the need to consider the impact its decisions has on important responsibilities of Corporate Parenting and safeguarding. Are your proposals going to affect either of these responsibilities? For more information please see the guidance http://hub/corporatedocs/Democratic%20Services/Safeguarding%20Guidance.docx and for more on Monmouthshire's Corporate Parenting Strategy see http://hub/corporatedocs/SitePages/Corporate%20Parenting%20Strategy.aspx

	Describe any positive impacts your proposal has on safeguarding and corporate parenting	Describe any negative impacts your proposal has on safeguarding and corporate parenting	What will you do/ have you done to mitigate any negative impacts or better contribute to positive impacts?
Safeguarding	N/A	N/A	N/A
Corporate Parenting	N/A	N/A	N/A

5. What evidence and data has informed the development of your proposal?

-fon extensive evidence base was established to support the LDP.

The evidence included a number of studies that have informed the LDP affordable housing policies. The LDP has been subject to a Sustainability Appraisal/Strategic Environmental Assessment at every main stage.

More recently the viability implications of the Affordable Housing policies set out in the LDP and SPG have been subject to testing in the following reports:

- Monmouthshire County Council CIL Viability Assessment Viability Evidence for Development of a Community Infrastructure Levy Charging Schedule (Three Dragons with Peter Brett Associates, July 2014)
 - Monmouthshire County Council CIL Viability Assessment Updated Viability Evidence for Development of a Community Infrastructure Levy Charging Schedule (Three Dragons, December 2015).

6. SUMMARY: As a result of completing this form, what are the main positive and negative impacts of your proposal, how have they informed/changed the development of the proposal so far and what will you be doing in future?

The positive impact of this proposal is that affordable housing makes an important contribution to the sustainability and cohesiveness of our towns and villages by providing homes that local people on low incomes can afford to live in.

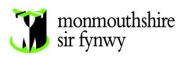
Potentially there may be some negative sustainability impacts particularly in rural areas, where there will be increased car use and effects on landscape etc. but in terms of achieving a balance between social, economic and environmental sustainability objectives these impacts are considered to be justified because the the primary aim of this policy is to provide affordable housing to enable local people in rural areas to remain in their communities.

7. Actions. As a result of completing this form are there any further actions you will be undertaking? Please detail them below, if applicable. N/A

What are you going to do	When are you going to do it?	Who is responsible	Progress
Ра			
ge			
146			

8. Monitoring: The impacts of this proposal will need to be monitored and reviewed. Please specify the date at which you will evaluate the impact, and where you will report the results of the review.

The impacts of this proposal will be evaluated on:	A regular basis in the LDP Annual Monitoring Report, which will	
	be made to Council, Welsh Government and be publicly available.	



SUBJECT: MONMOUTHSHIRE LOCAL DEVELOPMENT PLAN: COMMUNITY INFRASTRUCTURE LEVY MEETING: PLANNING COMMITTEE DATE: 2 FEBRUARY 2016 DIVISION/WARDS AFFECTED: ALL

1. PURPOSE:

1.1 The purpose of this report is to advise Planning Committee of the results of the recent consultation on a Community Infrastructure Levy (CIL) Preliminary Draft Charging Schedule (PDCS) and to seek endorsement of a Draft Charging Schedule (DCS), with a view to issuing for consultation purposes and to recommend to Cabinet and Council accordingly.

2. **RECOMMENDATIONS**:

2.1 Planning Committee notes the contents of this report and endorses the DCS, with a view to issuing for consultation purposes and to recommend to Cabinet and Council accordingly.

3. KEY ISSUES:

3.1 <u>Background</u>.

Council endorsed a CIL PDCS to be issued for consultation purposes on 22 January 2015. The report to Council (which was rearranged from 18 December 2014) is attached as **Appendix A**.

- 3.2 The consultation took place for a period of 6 weeks from Thursday 12th February 2015 to Thursday 26th March 2015. A notice was placed in the Monmouthshire Free Press on 11 February 2015 and 384 individual notifications were sent out to:
 - Specific (including Town and Community Councils), General and Other consultees, as identified in the LDP Community Involvement Scheme (207);
 - Residents who were on the LDP consultation data base and had specifically requested to be notified of proposals for CIL (71);
 - Agents/developers who work in the Council area (106).
- 3.3 17 replies were received. These have been split into 44 representations that are summarised, together with the suggested Council response, in the Draft Report of Consultation provided as **Appendix B.**
- 3.4 An issue raised by one of the respondents, the Home Builders Federation, had already been identified by officers and the Council's consultants and has resulted in a need to carry out further viability testing. Draft Affordable Housing Supplementary Planning Guidance (SPG) was consulted on in February and March 2015. The SPG sets out enhanced space standards to meet Welsh Government Design Quality Requirements, a revised housing mix and changes to percentage payments to developers for the transfer of affordable housing to Registered Social Landlords compared with what was tested in the initial CIL viability report on which the charges set out in the PDCS were based. In carrying out the additional viability testing the opportunity has been taken to update build costs and house values (as requested by some of the representors) and refine the strategic sites case studies based on additional information that has come to light. Further case studies have also been added to test the impact of 'rounding up' in Page 147

establishing affordable housing requirements. The consultants' report on this revised residential viability testing (excluding annexes) is attached as **Appendix C**.

3.4.1 Results of Revised Residential Viability Testing.

The updated viability evidence has not indicated any adverse impacts on viability resulting from the policies set out in the Draft Affordable Housing SPG. In fact, viability has generally improved. Comparing the results from the current viability study with those of a year ago, the strengthening market and payment for affordable housing based on ACGs has had a bigger impact on the residual values calculated than the changes in build costs and use of DQR for the affordable housing over the same period. The consultants have recommended, therefore, slight increases in the CIL rate, as set out in Table 5-1 of the updated report (Appendix C). In summary, the new charges would be:

- A standard CIL charge of £80/sq. m for strategic sites generally plus non-strategic development of 3 dwellings or more in Severnside, except for:
- Deri Farm, with a CIL of £60/sq. m;
- Fairfield Mabey, sites of less than 3 dwellings, affordable housing lead schemes in villages and rural areas and retirement housing which are all £0 rated;
- Any other non-strategic development of 3 dwellings or more elsewhere in Monmouthshire which is £120/sq. m. (except for Monmouth which is £100/sq.m.)
- 3.4.2 The reason for the lower rate for Deri Farm is the high cost of undergrounding the existing overhead cables, which affects overall viability. Developments of less than 3 dwellings have had to be exempted from CIL because recent work on build costs have indicated higher relative costs for smaller developments making it unviable to charge CIL. The improvement in house prices has meant that it is now feasible to charge CIL on the former Sudbrook Paper Mill strategic site, whereas previously it had a zero rate. The Fairfield Mabey strategic site is now proposed as a zero rate as costs have increased to reflect the transfer of a cost item from CIL to Section 106 and increased cost estimates for other items.
- 3.5 The original CIL Viability assessment report also tested non-residential development in order to assess its potential for supporting a CIL charge. This testing was carried out in May 2014. It has been necessary, therefore, to update the cost and value assumptions used for non-residential development in a similar manner as for residential development. In addition, two extra development types were tested in order to address a consultation response from the Monmouth and District Chamber of Trade, which expressed concern that the proposed CIL charges did not include A3 uses (with specific reference to the proposed Dixton Roundabout development in Monmouth). The new typologies test A3 units (restaurants, cafes, takeaways etc.), one located in a town centre and the other in out of town locations. The consultants' report on this revised non-residential development testing is attached as **Appendix D**.

3.5.1 <u>Results of Revised Non-Residential Viability Testing.</u>

The report advises that the CIL rates set out in the original viability report remain applicable, i.e. £200 per square metre for out of centre retail uses and £0 per square metre for all other non-residential development. There has been some refining of the proposed charges to clarify that supermarkets will be liable to pay CIL even if they are located within a town centre (previously it was only proposed to charge for out-ofcentre retail, which was contrary to the finding that supermarkets achieve good viability irrespective of location). A3 uses were found not to generate sufficient revenue to charge a levy.

3.6 An amended charging schedule (excluding maps), incorporating the results of the revised viability testing is attaereges **1** Appendix E. This will form the basis for next

formal stage in the CIL preparation process – the consultation on the Draft Charging Schedule (DCS). The consultants' reports referred to above will also have to be published as part of the consultation to give consultees the opportunity to interrogate the assumptions used in the viability testing.

- 3.7 The other main issues arising from the consultation and/or still remaining to be resolved are set out below:
- 3.7.1 Detailed technical issues are raised that are claimed to result in CIL rates that are too high these include such matters as the level of the benchmark land value, differences between residential and non-residential land values, developers' profits and margins, site opening up costs, provision of garages within building cost estimates, distinguishing between gross and net densities. <u>Response:</u> These matters have been addressed by the Council's consultants and responses are given in the Report of Consultation and the updated viability report. It is considered that a rigorous process has been followed in establishing the proposed CIL
- 3.7.2 Inadequacies in the Council's Regulation 123 List and associated Infrastructure Plan (IP).

<u>Response:</u> The 'Regulation 123 list' identifies items on which the Council intends to spend CIL funding. It was being suggested that the Reg.123 list (as set out in the PDCS) included sustainable transport improvements, upgrade/provision of broadband connectivity, town centre improvements, education, strategic sports/adult recreation facilities and strategic green infrastructure. It is appropriate to set out broad categories of development to be funded by CIL in this way but the list has to be supported by an Infrastructure Plan that identifies the potential projects that fall within these broad types of infrastructure. A draft list of potential 'place-making' and other proposals by settlements to be funded through CIL was provided in Annex 2 of the Draft IP produced in July 2013 as part of the Local Development Plan (LDP) process. Further work was needed to this list and this has been achieved by preparing an Addendum to the 2013 IP that is attached as **Appendix F**.

The purpose of the IP addendum is three-fold:

rate and that this can be defended at Examination.

- To update the Council's 2013 IP by providing an overview of what categories/types of infrastructure identified in the IP fall within the remit of CIL and what infrastructure will continue to be addressed through other funding sources, including S106 planning obligations. This is set out in Section 2 of the Addendum.
 - To recommend which categories of infrastructure will be included in the Reg. 123 List. The Reg. 123 List can be published and revised at any time after the Council has adopted CIL. If an infrastructure category/scheme is included in the Reg. 123 List a S106 cannot be negotiated to contribute towards that infrastructure. If an infrastructure category/scheme is not included in the Reg. 123 List, up to five S106 planning obligations entered into since April 2010 may be pooled to contribute towards its cost. This is to ensure that double charging of developers for infrastructure through using both CIL and S106 is avoided. The recommendations also set out those site-specific infrastructure categories where S106 contributions are likely to be the funding mechanism in order to provide transparency on those matters where S106 contributions will continue to be sought.
 - To provide an updated list of indicative infrastructure schemes (based on the most up-to-date information available) that would support development proposed in the LDP that could be funded, partly or wholly, through CIL. The timing/phasing, estimated costs delivery/funding sources, available funding and subsequent funding gap is identified for each scheme where possible. The draft

list of CIL eligible infrastructure schemes which fall within the Regulation 123 List categories is set out in Section 3 of the Addendum. The infrastructure schemes identified are based on a variety of sources

While the Reg.123 List and supporting Infrastructure Plan will not specifically be examined by an inspector, it is necessary to be able to demonstrate at Examination that there is a need for infrastructure in the County that cannot be financed by other sources (the 'funding gap'). The charging authority needs to set out a draft list of the projects or types of infrastructure that are to be funded in whole or in part by the levy, together with any known site-specific matters for which section 106 contributions may continue to be sought. The Reg.123 list and Infrastructure Plan can be varied over time according to Council priorities and is very much an initial rough draft at the present time that requires further refinement. There will be plenty of opportunity for any further projects that may be identified to be added at a future date. The infrastructure planning process would include, for example, links with Whole Place Plans, Town Teams etc. to determine what matters to communities in terms of infrastructure provision. Some of those projects would be funded via the 15% of CIL receipts that are passed to the Community Council where the new development is within their area. but other more strategic projects should be included on the infrastructure plan. In this respect, further reports will be made to Members in order to establish the procedures for allocating CIL monies and determining priorities for spending. It can be seen, in fact, that the 'funding gap' identified to date is far in excess of any finance that can be raised through CIL itself and it will be necessary to focus on a small number of schemes from the extensive list currently provided in the Addendum or to utilise CIL to 'top up' infrastructure funding that has been obtained from other sources.

The detailed work that has been carried out has necessitated some changes to the precise wording of the Reg. 123 list that was previously provided in the PDCS. These have been incorporated into the DCS that has been reproduced as **Appendix E**.

3.7.3 Lack of detail on processes for liaising and consulting with local communities and deciding on spending priorities.

Response: The Regulations set out that 15% of the CIL monies raised in a locality will be allocated to the town or community council in which the development takes place, provided that it meets the requirement to 'support the development of the area'. This is not to say that additional money will not be spent in that town or community council area. The amount to be spent in a locality will depend on the Council's priorities as set out in its Infrastructure Plan, which will be finalised in consultation with local communities. It would be hoped that the County Council and town and community councils would be able to align their priorities to ensure that the best use is made of available resources. A protocol for liaising and consulting with local communities and deciding on spending priorities will be developed as CIL is progressed. One option might be to enter into a formal agreement with a town or community Council. One of the advantages of such agreements is that the expertise of County Council officers could be utilised to make best use of resources, e.g. by assisting in drawing down match funding for community projects. Prior to the adoption of CIL, a protocol for liaising and consulting with local communities and deciding on spending priorities will be established. Further reports will be made to Members to seek agreement on the form of this protocol.

3.7.4 A need for the Council to set out its approach to CIL relief.

<u>Response:</u> The CIL Regulations make a number of provisions for charging authorities to give relief from the levy. Some of these exemptions are mandatory, including development for charitable purposes and social housing. Discretionary relief can be offered in exceptional circumstances where a specific scheme cannot afford to pay the levy. The powers to offer relie parties be activated and deactivated at any point after the charging schedule is approved. At present, it is not intended to offer exceptional

circumstances relief. It is considered that a rigorous process has been followed in establishing the proposed CIL rate and if developers disagree with the proposed rates they will have the opportunity to challenge them at Examination.

3.8 Next steps.

- 3.8.1 It is intended to report the DCS, together with the results of the consultation and the revised viability testing, to Cabinet and Council, with a view to seeking endorsement of the DCS to issue for consultation purposes. The next stage will then be to submit the DCS for Examination, together with any representations received in order that they can considered by an independent inspector.
- 3.8.2 The Affordable Housing SPG referred to above also needs to be reported to Planning Committee, Cabinet and Council in order to seek the formal adoption of the document as SPG to support the Monmouthshire LDP. This SPG was not put forward for adoption at an earlier date in order to await the results of the revised CIL viability testing to enable Members to be made fully aware of the SPG's implications for CIL (and potentially the percentage of affordable housing that can be achieved under LDP policy). In this respect, the revised viability testing has not indicated any adverse impacts on viability arising from the policies set out in the SPG.

4. **REASONS:**

4.1 It is necessary for the Council to establish its position with regard to implementation of CIL to ensure that the potential for meeting infrastructure needs of communities though the implementation of the CIL Regulations is fully explored.

5. **RESOURCE IMPLICATIONS:**

Officer time and costs associated with developing CIL. These will be carried out by existing staff and within the existing budget, except for the likelihood that consultants will also be required as the CIL implementation process raises complex legal and technical issues (which will be subject to a formal public examination) that requires specialised assistance from experts in this field. It is envisaged that these additional costs will be met from the existing Development Plans Professional and Technical Fees budget line. New funding streams will arise from CIL if it is introduced as it will replace and supplement Section 106 funding in a number of areas.

SUSTAINABLE DEVELOPMENT AND EQUALITY IMPLICATIONS: 6.

- 6.1 These were considered in the report that was presented to Council on 22 January 2015 (rearranged from 18 December 2014) and which is attached as Appendix A.
- 6.2 A Future Generations Evaluation is attached.

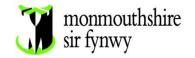
7. CONSULTEES

- Head of Planning •
- Section 106 Working Party •
- Economy & Development Select (15 October 2015 and 26 November 2015) •
- Cabinet •
- SLT

BACKGROUND PAPERS: 8.

- Monmouthshire Adopted LDP (February 2014) •
- Monmouthshire County Council (MCC) Draft Infrastructure Plan (March 2013) ٠
- MCC Draft CIL Guidance Note (September 2014) •
- MCC CIL PDCS and Draft Regulation 123 List (September 2014) Page 151

- MCC CIL Viability Assessment (Three Dragons with Peter Brett Associates) (July 2014)
- AUTHOR & 10. CONTACT DETAILS: Martin Davies (Planning Policy Manager). Tel: 01633 644826. E Mail: martindavies@monmouthshire.gov.uk



APPENDIX A

SUBJECT:MONMOUTHSHIRE LOCAL DEVELOPMENT PLAN: COMMUNITY
INFRASTRUCTURE LEVYMEETING:FULL COUNCILDATE:18 DECEMBER 2014DIVISION/WARDS AFFECTED:ALL

1. PURPOSE:

1.1 The purpose of this report is to advise Council of progress made on preparatory work for a Community Infrastructure Levy (CIL) and to seek endorsement of a Preliminary Draft Charging Schedule (PDCS), with a view to issuing for consultation purposes.

2. **RECOMMENDATIONS**:

2.1 Council notes the contents of this report on the preparatory work being undertaken on CIL and endorses the PDCS, with a view to issuing for consultation purposes.

3. KEY ISSUES:

3.1 <u>The Community Infrastructure Levy (CIL)</u>.

CIL is a new levy that local authorities (LA) in England and Wales can choose to charge on new developments in their area. The money can be used to support development by funding infrastructure that the local community needs. It applies to most new buildings and charges are based on the size and type of the new development. The CIL regulations came into force on 6 April 2010. However, liability to pay CIL for a development will not arise until the LA has implemented a charging schedule (which has to be based on an up-to-date development plan, i.e. a Local Development Plan (LDP), and is subject to consultation). A guidance note describing how CIL operates is attached as **Appendix A**.

- 3.2 It was resolved at a meeting of Full Council on 27 June 2013 to commence preparatory work for CIL with a view to adopting a CIL charge as soon as is practicable following adoption of the Monmouthshire LDP. Subsequently, the LDP was adopted on 27 February 2014.
- 3.3 A PDCS (attached as **Appendix B**) has been prepared for consultation purposes. The Charging Schedule has to undergo two rounds of public consultation and a likely Examination in Public. The current timetable (if Council agrees to the implementation of CIL) envisages adoption of CIL in September 2015, although some aspects of the process, such as the appointment of an inspector for the public examination, are not in the Council's control.
- 3.4 There are two elements to the production of a CIL charging schedule a viability assessment and an infrastructure assessment. A study has been undertaken (attached as **Appendix C**) to establish the levels of CIL that are feasible because a CIL charge should not affect scheme viability and prevent development coming forward in an area. CIL is paid as so much per square metre. In Monmouthshire CIL will mainly be applied to residential development, as out-of-town retail schemes are the only non-residential developments on which it is feasible to charge. The proposed charges will vary by area/type of development and are set out in detail in the PDCS. As an illustration, on a 'typical' three bedroom semi-detached house the proposed charges would be £4,800 on strategic sites and small sites in Severnside and £8,800 on most other sites in Monmouthship 153

- LAs are required to undertake an infrastructure assessment to identify the need for 3.5 and cost of infrastructure to support the level of development set out in the LDP. As part of this process a Draft Infrastructure Plan was prepared to support the LDP at Examination and was reported to Council at its meeting on 27 June 2013. CIL will replace a substantial element of the funding currently received from Section 106 Agreements, although Section 106 funding will still be required for infrastructure necessary to ensure that a development comes forward (e.g. access improvements), on-site provision of play facilities and affordable housing. One advantage of CIL is that, unlike Section 106, it does not have to be spent directly on matters necessary to implement a specific planning permission but can also be used on a more strategic basis to provide infrastructure in a wider area. The items on which the Council intends to spend CIL funding on would need to be specified in a 'Regulation 123 list'. This can be varied over time according to Council priorities and would be based on an Infrastructure Plan that sets out the items that are considered necessary to implement the LDP (other than those that are specific to a particular site). These can include more general 'place-making' schemes that support the growth proposed in the LDP. At present, it is being suggested that the Reg.123 list (as set out in the PDCS) includes sustainable transport improvements, upgrade/provision of broadband connectivity, town centre improvements, education, strategic sports/adult recreation facilities and strategic green infrastructure, but this is for the Council to establish according to its priorities. At examination the charging authority should set out a draft list of projects or types of infrastructure that are to be funded in part in whole or in part by the levy. Any amendments to this list after examination will need to be consulted upon. Provided there is agreement on the broad categories of infrastructure to be supported by CIL prior to examination then it should be possible to refine a list of specific projects within these categories as part of an infrastructure planning process that includes, for example, links with Whole Place Plans, Town Teams etc. to determine what matters to communities in terms of infrastructure provision. In this respect, further reports will be made to Members in order to establish the procedures for allocating CIL monies and determining priorities for spending.
- 3.6 Landowners become liable for CIL when planning permission is granted and it is payable (not necessarily by the landowner as the liability can be transferred) when a development commences, although it is possible for payments to be made on an instalment basis. Planning permissions granted before CIL becomes operational, therefore, will not be liable to the charge but will still be subject to Section 106 requirements. However, the overall potential funding stream is slightly less under Section 106s because CIL brings all residential development, down to a single dwelling (although self-builders are excluded), into the charging regime. In addition, after 1 April 2015 no more than five Section 106 agreements can be used to fund a single piece of infrastructure.

3.7 <u>'Meaningful amount' for local communities.</u>

The Localism Act 2011 introduced a power to require local authorities in England and Wales to pass a 'meaningful' proportion of the CIL receipts to neighbourhoods. Contained within the 2011 Act was a definition of neighbourhoods, which applies to England only. In Wales the Welsh Government issued a letter on 8 April 2013 stating that for the purposes of receiving a proportion of CIL receipts, the equivalent definition is a Community Council. In terms of defining a 'meaningful' amount the letter states that 15% of CIL revenues 'should be passed to Community Councils'. The letter goes on to state that 'where the community council does not have the capacity to identify, spend and account for the receipt of such funds, the charging authority [the County Council] will retain the funds but will be required through statutory guidance to engage with community councils where development has taken place to agree how best to spend the funding'. The relevant regulation states 'In Wales, where all or part of a chargeable development is within the area of a community council, then ... the

charging authority must pass 15 per cent of the relevant CIL receipts to that community council'. The part of the levy that is passed to a community council must be spent to 'support the development of the area'. Guidance on this matter recommends that once the levy is in place town and community councils 'should work closely with their neighbouring councils and the charging authority to agree on infrastructure spending priorities'. The guidance also indicates that if the town or community council 'shares the priorities of the charging authority, they may agree that the charging authority should retain the neighbourhood funding to spend on that infrastructure', also suggesting that this infrastructure (e.g. a school) may not necessarily be in the town or community council area but will support the development of the area.

4. REASONS:

4.1 It is necessary for the Council to establish its position with regard to implementation of CIL to ensure that the potential for meeting infrastructure needs of communities though the implementation of the CIL Regulations is fully explored.

5. **RESOURCE IMPLICATIONS:**

Officer time and costs associated with developing CIL. These will be carried out by existing staff and within the existing budget, except for the likelihood that consultants will also be required as the CIL implementation process raises complex legal and technical issues (which are likely to be subject to a formal public examination) that requires specialised assistance from experts in this field. It is envisaged that these additional costs will be met from the existing Development Plans Professional and Technical Fees budget line. New funding streams will arise from CIL if it is introduced as it will replace and supplement Section 106 funding in a number of areas.

6. SUSTAINABLE DEVELOPMENT AND EQUALITY IMPLICATIONS:

6.1 <u>Sustainable Development</u>

The adoption of CIL will be a means of supporting and delivering the LDP. An integrated equality and sustainability impact assessment was carried out in relation to the LDP as a whole. Under the Planning Act (2004), the LDP was required, in any event, to be subject to a Sustainability Appraisal (SA). The role of the SA was to assess the extent to which the emerging planning policies would help to achieve the wider environmental, economic and social objectives of the LDP. The LPA also produced a Strategic Environmental Assessment (SEA) in accordance with the European Strategic Environment Assessment Directive 2001/42/EC; requiring the *'environmental assessment'* of certain plans and programmes prepared by local authorities, including LDP's. All stages of the LDP were subject to a SA/SEA, therefore, and the findings of the SA/SEA were used to inform the development of the LDP policies and site allocations in order to ensure that the LDP would be promoting sustainable development. CIL is supporting these existing LDP policies, which were prepared within a framework promoting sustainable development.

6.2 <u>Equality</u>

6.2.1 The LDP was also subjected to an Equality Challenge process and due consideration given to the issues raised. As with the sustainable development implications considered above, CIL is supporting these existing LDP policies, which were prepared within this framework.

7. CONSULTEES

- Head of Planning
- Section 106 Working Party
- Economy and Development Select (16 October 2014)
- Cabinet

Page 155

- SLT
- Planning Committee (4 November 2014)

Consultation Responses

The minutes of the Economy and Development Select meeting on 16 October 2014 were not available at the time of the preparation of this report. Two main points of concern, however, appeared to be the lack of clarity at this stage on the processes that would be followed in allocating CIL monies and determining priorities for spending and on the way in which the 15% funding for community councils would be dealt with. In order to address these points, additional sentences have been added to the end of paragraph 3.5 and an additional paragraph 3.7 added entitled "Meaningful amount' for local communities'.

8. BACKGROUND PAPERS:

- Monmouthshire Adopted LDP (February 2014)
- Monmouthshire County Council Draft Infrastructure Plan (March 2013)

8. AUTHOR & 10. CONTACT DETAILS:

Martin Davies (Development Plans Manager). Tel: 01633 644826. E Mail: martindavies@monmouthshire.gov.uk

APPENDIX B

Community Infrastructure Levy Preliminary Draft Charging Schedule Draft Report of Consultation - October 2015

Respondent Number	10Representation Number1			
Respondent Name	Mr Roy Nicholas, Clerk/Proper Officer			
Respondent Organisation	Llangattock Vibon Avel Community Council			
Summary of Response	Answered 'Yes' to questions on representation form, indicating agreement with approach taken.			
Requested Change	N/A			
LPA Response	Agreement noted.			
Recommendation	No change necessary.			
Respondent Number	113Representation Number1			
Respondent Name	Henry Hodges (Secretary)			
Respondent Organisation	The Chepstow Society			
Summary of Response	No objection with the methodology or the charges proposed. However, concern that there is no proposal to consult on how the funds would be used and shared with authorities / community bodies. Nor does there seem to be any mechanism proposed to explain why one particular scheme or development is preferred to another. The arbitary use of S106 funds has been controversial in the past and these new regulations do no offer any solution.			
Requested Change	Clarification sought on the issues raised.			
LPA Response	The Regulations set out that 15% of the CIL monies raised in a locality will be allocated to the town or community council in which the development takes place, provided that it meets the requirement to 'support the development of the area'. This is not to say that additional money will not be spent in that town or community council area. The amount to be spent in a locality will depend on the Council's priorities as set out in its Infrastructure Plan, which will be prepared in consultation with local communities. It would be hoped that the County Council and Town and Community Councils would be able to align their priorities to ensure that the best use is made of available resources. A protocol for liaising and consulting with local communities and deciding on spending priorities will be developed as CIL is progressed.			
Recommendation	Prior to the adoption of CIL, develop a protocol for liaising and consulting with local communities and deciding on spending priorities.			

Respondent Number	117Representation Number1
Respondent Name	Rachael Bust
Respondent Organisation	The Coal Authority
Summary of Response	No specific comments.
Requested Change	N/A
LPA Response	Noted.
Recommendation	No change necessary.
Respondent Number	144Representation Number1
Respondent Name	Shirely Rance
Respondent Organisation	HSE
Summary of Response	No comments at this stage.
Requested Change	N/A
LPA Response	Noted.

Respondent Number	148	Representation Number	1	
Respondent Name	David Cummings (Chairman)			
Respondent Organisation	Monmouth and [District Chamber of Trade and Commerce		
Summary of Response	Concern that the proposed CIL rates for commercial development do not cover A3 uses at all (only A1 uses in out-of-centre locations), with specific reference to the proposed Dixton Roundabout development in Monmouth. The Chamber is a business organisation and has no views on the proposed CIL rates for residential development.			
Requested Change	defined town cer	e same rules and levy should apply to A3 u htre retail area. Although this should not a h are an integral part of a new hotel.		
LPA Response	raised in this repu (restaurants, cafe other in out of to Non-Residential <i>i</i> be viable with the therefore seeking for retail develop	opment types have been tested in order to resentation. The new typologies tested A3 es, takeaways etc.), one located in a town own locations. The results of this testing (a Addendum, September 2015) show that A e proposed retail rate for out of centre use g to reclassify the retail CIL charges. The pro- oment out of centre will only apply to A1 a e charging schedule. All other forms of retail.	e units centre and the s set out in the A3 uses would not es and it is roposed CIL rate nd this will be	
Recommendation	No change requir	red.		

Respondent Number	154Representation Number1
Respondent Name	Lisa Bullock
Respondent Organisation	Network Rail
Summary of Response	Response not a 'duly made' representation as received outside the consultation period. The following comments, however, have been noted: Network Rail believes that developments on the railway infrastructure should be exempt from CIL or that its development should at least be classified as payments in-kind. Network Rail would like to seek a clear definition of buildings in the draft charging schedule. Railway stations are open-ended gateways to railway infrastructure and should not be treated as buildings. Likewise lineside infrastructure used to operate the railway (such as sheds, depot buildings etc) should be classed as railway infrastructure and not treated as buildings for the purposes of the charging schedule. Network Rail would like confirmation that its developments over 100sqm undertaken using our Permitted Development Rights will not be CIL chargeable. We consider that imposing a charge on one infrastructure project to pay for another in an inefficient way of securing funding A requirement for development contributions to deliver improvements to the rail network where appropriate. A requirement for Transport Assessments to take cognisance of impacts to existing rail infrastructure to allow any necessary developer contributions towards rail to be calculated. A commitment to consult Network Rail where development may impact on the rail network and may require rail infrastructure improvements. In order to be reasonable these improvements would be restricted to a local level and would be necessary to make the development acceptable. We would not seek contributions towards major enhancement projects which are already programmed as part of Network Rail's remit.
Requested Change	N/A
LPA Response	Comments noted. There is no intention to charge CIL on railway infrastructure buildings. These are 'sui generis' uses not approprate for viability testing. Consultation with Network Rail is carried out on an application by application basis and any implications for its infrastructure etc. taken into account. Network Rail is also a consultee on the Local Development Plan. There is potential for some railway related infrastructure to be funded through CIL as sustainable transport measures (e.g. railway stations, park and ride facilities etc.) and this can be taken into consideration in the preparation of the Regulation 123 List and Infrastructure Plan.
Recommendation	No change necessary.

Respondent Number	196	Representation Number	1
Respondent Name	Sacha Rossi		
Respondent Organisation	NATS Ltd (Safegua	arding Office)	
Summary of Response	No comments.		
Requested Change	N/A		
LPA Response	Noted.		
Recommendation	No change necess	ary.	
Respondent Number	200	Representation Number	1
Respondent Name	Scott Caldwell (Sa	vills)	
Respondent Organisation	Home Builders Fe	deration and Consortium of Housebuilde	rs
Summary of Response	founded on 'appro 211(7a) of the Pla report. Although a notional 1 hecta with delivery of la current practice. T that the maximum maximum figure is to the application density scenarios overall results wit typologies tested suggests that a sig	the viability evidence which has informed to opriate available evidence' as required un nning Act. Disagree with certain assumpt content that for testing purposes it is app re site, the appraisals must consider likel rger site to ensure the assessment adequ rested a number of the notional 1 hectard in level of CIL is each case is approximately dentified within the viability report for ea of any viability buffer. Also concerned th of 40/50 dph in the testing is unrealistic a hin the assessment. Note that 6 of the 7 are unable to support CIL rate of £60per gnificant proportion of development in Se per sq m CIL rate.	ider Section ions in the viability propriate to adopt y costs associated iately reflects e site and consider y half the ich typology prior at adopting higher and 'inflates' the Severnside sq m which
Requested Change		in Severnside needs to be reviewed to en his location can be supported.	nsure that
LPA Response	densities and value types (not in confl includes case stud including the know be higher density densities. In the Jue Severnside small of able to support th only detached how revised viabilty re	ses notional 1 ha sites to explore difference e areas. This testing identifies a range of ict with LDP policy) that would be viable. lies based on the strategic sites identified who costs associated with them. Some dev and therefore it is appropriate to test a ra- ly 2014 testing, the report explained that case studies based on a standard mix of d e PCDS CIL rate, although alternative dwo uses were able to support the proposed C port has identified that sites in Severnsid ange requested by the representor is no l	development Testing also in the LDP, elopment may ange of some wellings were not elling mixes with CIL rates. The e can support a
Recommendation	Consider the findi	ngs of the updated viability report.	

Page 161 Community Infrastructure Levy Preliminary Draft Charging Schedule Draft Report of Consultation - October 2015

Respondent Number	200	Representation Number	2	
Respondent Name	Scott Caldwell (Savills)			
Respondent Organisation	Home Builders Fe	ederation and Consortium of Housebuild	ers	
Summary of Response	Affordable Housing - inconsistent approach between the viability assessment and Draft Affordable Housing SPG which could potentially impact on the outcomes of the viability of the tested scenarios. i.e. the viability reported calculates the value of affordable housing based on a capitalisation of the social rent/intermediate rent receivable whereas the SPG is based on Acceptable Cost Guidance.			
Requested Change				
LPA Response	testing and the p	y between the assumptions used in the in olicies set out in the Draft Affordable Ho evised viabiliy testing has been carried o	using SPG is	
Recommendation	Take into accoun Draft Charging Sc	t the results of the revised viability testir hedule.	ng in preparing the	
Respondent Number	200	Representation Number	3	
Respondent Name	Scott Caldwell (Sa	avills)		
Respondent Organisation	Home Builders Fe	ederation and Consortium of Housebuild	ers	
Summary of Response	broadly represen take place. Howe bedroom detach premium of 25%	Values: Content that the assessment of tative of MV in the locations where deve ever, there is significant value differential ed and 4 bedroom detached dwellings. A to properties with good river views, the al evidence to support this premium e.g.	lopment is likely to between 3 lso question the basis of which is	
Requested Change		t any appropriate mix includes a further 4 ry with a net sales area in the order of 1,		
LPA Response	This has used a g variations in size premium is well of report cited in th conservative inte up lift applied to	e been reviewed as part of the Septembore reater emphasis on £/sq m, which addre within different dwelling types. The princ established, with recent evidence set out e report. The CIL viability testing has use erpretation of this research, with about h 25% of the site. In addition, the asking p Quays waterside site demonstrate a prer	sses the issue of iple of a waterside in the Knight Frank ed a very alf the suggested prices on the	
Recommendation	No change.			

Respondent Number	200	Representation Number	4	
Respondent Name	Scott Caldwell (Sa	avills)		
Respondent Organisation	Home Builders Federation and Consortium of Housebuilders			
Summary of Response	Benchmark Land	Values:		
	and large scale de significant infrast risks/complicatio reflected in land greenfield sites is bringing services, ground treatmen demolition/reme (2) Also consider especially for gre too low as confirm	the viability report does not distinguish be evelopment sites. Developments of scale ructure requirements and greater deliver ns than smaller scale developments and t value. However, distinguishing between be cless appropriate in most circumstances a /infrastructure to greenfield development t are mostly similar in terms of cost to the diation associated with brownfield oppor benchmark land values used in the repor- enfield sites. A multiplier of 20 times agrie med in a recent planning appeal decision. nt land sales to support representor's pos	will have y his will be prownfield and is the costs of ts and dealing with e tunities. t to be low cultural value is Evidence is	
Requested Change	and those smalle values. (2) Market value	guish between large strategic developme r development opportunities in assessing should be used as the basis of benchmark e. Greenfield benchmark land values shou ctare.	benchmark land	
LPA Response	between large an 3 to 450 dwelling considered in det sites. The testing additional openir additional openir sites to reflect th servicing greenfie Extraordinary site requirements are factored into site Pinn Court Farm. specific to the ap stuations. For exa minimum value for study showed that The uplift from ag the benchmarks a	b state that the Viability Report does not a d small sites. The viability testing include s. Larger case studies (representing strat cail and used land value benchmarks appr g of strategic sites case studies includes es ing up costs as well as site specific infrastru- ng up costs are applied to both brownfield e different requirements for different typ eld sites or standard site preparation for k e costs beyond these allowances and outs e expected to be revealed as part of due d specific land price negotiations. The appe Appeals are determined on the basis of t peal and findings do not necessarily apply ample, in that case the Secretary of State or the land concerned, yet the appellants at less than half the amount was consider gricultural values is in line with guidance a also included a review of land values rese	s case studies from egic sites) are opriate for these stimates of acture costs. The d and greenfield es of site i.e. prownfield sites. side s106/policy iligence and al referred to is the evidence v in other suggested a d own viability ed acceptable.	
	benchmark land sound in Caerphil evidence of land housing which we that provided by	ment industry and Land Registry informativalues used for Monmouthshire are higher lly and Merthyr Tydfil. The representor have a series with respect to the series of the	er than those found as provided no affordable ite evidence than fficult to comment	
Page 163 Community Infrastructure Levy Preliminary Draft Charging Schedule				

Community Infrastructure Levy Preliminary Draft Charging Schedule Draft Report of Consultation - October 2015

	Monmouth) but it is not considered this one site should be used to set a local authority wide threshold. Furthermr,e in addition to the 2012 Local Housing Delivery Group guidance on using a premium over existing use, the recent RICS research (Financial Viability Appraisal in Planning Decisions: Theory and Practice, 2015) firmly advises against the use of market value as a mechanism for estimating benchmarks.
Recommendation	No change.
Respondent Number	200 Representation Number 5
Respondent Name	Scott Caldwell (Savills)
Respondent Organisation	Home Builders Federation and Consortium of Housebuilders
Summary of Response	Build Costs:
	(1) Agree with use of BCIS cost data in assessing build costs but costs have increased since July 2014 and information should be updated.
	(2) No allowance for circulation space within flats i.e. additional 17-18% of the GIA to which CIL would be applicable. Also no allowance for garages in either the build costs or floorspace. This is important as CIL is chargeable on GIA which includes garages - failure to include this could result in over- estimation of site's capacity to support CIL.
Requested Change	(1) Update build cost information in the viability report with the latest BCIS cost data.
	(2) Confirm what allowance has been made for circulation space within flats and for the provision of garages.
LPA Response	 (1) Agreed. Retesting has been carried using updated BCIS data. The revised viability testing includes updated BCIS data. Guidance requires the use of current values and costs, with no opportunity to utilise forecasts. (2) The September 2015 refreshed testing also includes circulation for flats at 10%. This is an appropriate proportion for 1-2 storey flats. It should be noted that there is no policy requirement for garages and that there is an expressed preference for car ports instead (MCC, 2013, Domestic Garages SPG). However, the relatively generous build costs provided by BCIS together with the allowance for external works will encompass the cost of providing garages on a proportion of dwellings if developers choose to make this provision.
Recommendation	Take into account the results of the revised viability testing in preparing the Draft Charging Schedule.

Respondent Number	200	Representation Number	6
Respondent Name	Scott Caldwell (S	avills)	
Respondent Organisation	Home Builders F	ederation and Consortium of Housebu	uilders
Summary of Response	sites - not just st utility costs as se Housing Delivery £17-23k per plot per hectare and significantly low	Costs: Opening up costs are applicable rategic sites. Allowance for strategic i et ot in the advice note for planning pr y Group chaired by Sir John Harman is c. Dispute the opening up costs used in 15% allowance on BCIS costs for exter er than is appropriate based on the ev d giving recent evidence of site opening	nfrastructure and actitioners by the Local typically in the order of the report (£100,000 mal works) as being idence provided (A
Requested Change	An allowance of of average open	£500,000 per hectare or £15,000 per ing up costs.	plot is more reflective
LPA Response	items that the vi costs and site sp	p cost""examples provided by the rep ability testing includes within external ecific infrastructure, and therefore a li . Instead the following should be cons	works, opening up ike for like comparison
	For a 'typical' 95 site preparation plots, as well as recognised that £100,000/net ha Taken with the f excess of the sug costs are applied different require or standard site infrastructure w Deri Farm (takin Fairfield Mabey both the standar allowance for ite	des an allowance for external works at sq m dwelling this is c.£14,150. This is and the provision of services within the frontage roads and landscaping etc. Fo additional costs may be incurred and a a re allowed for. At 30 dph this is £3,3 £14,150 above, the combined amount ggested £15,000 per dwelling. The add d to both brownfield and greenfield sit ements for different types of site i.e. se preparation for brownfield sites. In ad as included in the testing such as £17,0 g the total to £33,840/dwelling), £10,3 (taking the total to £27,140/dwelling) rd and strategic sites case studies inclu- ems decribed by the representor as ""o	s to cover standard ne site to the build or larger sites it is additional costs of 300 per dwelling. of c.£17,450 is is in itional opening up es to reflect the ervicing greenfield sites Idition site specific 000/dwelling for SAH1 300/dwelling for SAH3 and so on. Therefore ide a generous opening up costs".
	requirements ar factored into site examples provid demolition/asbe	e costs beyond these allowances and e expected to be revealed as part of de e specific land price negotiations. "Op led by Savills include items such as min estos, which clearly are items to factor t opening up costs.	ue diligence and ening up cost" ne workings and
Recommendation	No change.		

Respondent Number	200	Representation Number	7
Respondent Name	Scott Caldwell (Sa	avills)	
Respondent Organisation	Home Builders Fe	deration and Consortium of Housebuilde	rs
Summary of Response	used in the repor minimum develo	question the developer operating and g t (a range of supporting evidence is provi per margin of 20% of GDV was supported (The Manor, Shinfield, Lydney)	ded). Note that a
Requested Change	20% on GDV plus subject to conside ROCE is particula	evel used within viability testing should b 25% Return on Capital Employed (ROCE) eration of the risk profile of the scheme. rly important on large capital intensive so t rate for site specific appraisal is an Inter 5%.	across all tenures, The reference to hemes - in these
LPA Response	housing were disc discussion also no housing as a state unclear why this s market housing a recent CIL examin 2015. The issue for for the likely risk, than the affordate required return a entirely separate investors. It should contractor return 20% and 6% used have generally be a measure instea forums (e.g. RICS 2015) but has no a corporate finan projects with diffi- form it does not p partly as land prio accepted benchm justification for re- inputs, lack of age impresssion of sp consultation with measure and this more widely und Toolkit used for u includes a discour-	turns of 20% for market housing and 6% cussed in the developer workshop in Mar oted that Savills had agreed 6% return for ement of common ground for the Caerph should be different in Monmouthshire. 2 nd 6% rturn for affordable are commonlations e.g. Wigan August 2015, Southend or profit benchmarks is determining an activity which is why a higher rate is required for le housing, with sale agreed before consigainst risk should not be conflated with t consideration of developers maximising d be noted that BCIS figures for build cost , which in effect pushes up the overall re here. We note that the house builders of en below 20% since before the recession d of profit on GDV has been discussed at seminar on Development Viability Appra t been accepted as the preferred measur ce tool used to compare the attractivene erent timings of investment and return. Forduce a useful output for a residual lan the is a input, not an output. Issues with II harks for acceptable IRR (Savills have prove equiring a 25% IRR), sensitivity to small c reed information on inputs, lack of transp urious accuracy. Three Dragons has und housebuilders in 2012/13 about the use failed to show any compelling case to us erstood return on value. Importantly, the undertaking the viability appraisals in Mon neted cash flow function, and this is alread ger case studies. This explicitly takes accord time within the framework of a residual I	ch 2014. This affordable illy CIL and it is D% return for y accepted at d on Sea April ceptable return market housing truction. This he justifiable but returns for also include a turn beyond the operating returns The use of IRR as a number of isal, September e. Generally, IRR is ss of different n its standard d value appraisal, RR include no rided no hanges in assumed parency and an ertaken separate of IRR as a e it against the Three Dragons imouthshire by used for the ount of investment

Recommendation

No change.

Respondent Number	200	Representation Number	8
Respondent Name	Scott Caldwell (S	avills)	
Respondent Organisation	Home Builders F	ederation and Consortium of Housebuild	lers
Summary of Response	CIL Regulations outline that the offer of relief is discretionary on the charging authority - consider it imperative that MCC make relief available when CIL is adopted. This will ensure that the overall delivery of housing including affordable housing provision is not compromised by CIL		
Requested Change	The Council shout the Regulations.	uld clearly outline its approach to CIL reli	ef in conformity with
LPA Response	give relief from to development for can be offered in afford to pay the deactivated at a it is not intended that a rigorous p rate and if devel	ons make a number of provisions for cha the levy. Some of these exemptions are r r charitable purposes and social housing. n exceptional circumstances where a spe e levy. The powers to offer relief can be a ny point after the charging schedule is ap d to offer exceptional circumstances relie process has been followed in establishing opers disagree with the proposed rates to hallenge them at Examination.	nandatory, including Discretionary relief cific scheme cannot activated and oproved. At present, ef. It is considered the proposed CIL
Recommendation	No change.		
Respondent Number	206	Representation Number	1
Respondent Name	Ross Anthony		
Respondent Organisation	The Theatres Tru	ıst	
Summary of Response	sui generis uses streams to cover	ing of a nil rate for all other uses as many such as theatres, often do not generate s r their costs. Consequently, this type of fa the private sector.	sufficient income
Requested Change	No change.		
LPA Response	Support noted.		
Recommendation	No change neces	ssary.	

Respondent Number	333	Representation Number	1
Respondent Name	Mr John Young		
Respondent Organisation	N/A		
Summary of Response	nothing on how calculation could	ere is only a reference to the charge the number of square metres is calco d potentially affect the density at wh a single and multi-storey building etc.	ulated. The method of ich housing is built, the
Requested Change		calculation should be made explicit v not reliant on antecedent knowledg	_
LPA Response	3.2 to 3.6 of the http://www.mo Note.pdf) offers	h CIL is calculated is set out in the Re Council's CIL Guidance Note (Septen nmouthshire.gov.uk/app/uploads/20 s an explanation. CIL will be charged por area of a development.	nber 2014 at 015/07/CIL-Guidance-
Recommendation	No change.		
Recommendation Respondent Number	No change. 342	Representation Number	1
	-		1
Respondent Number	342	nning Manager)	1
Respondent Number Respondent Name	342 Simon Tofts (Pla Blue Cedar Hom Welcome the pr	nning Manager)	nent housing in the
Respondent Number Respondent Name Respondent Organisation	342 Simon Tofts (Pla Blue Cedar Hom Welcome the pr County. This sho The Council show Cedar Homes at	nning Manager) es oposed zero CIL charge on all retiren	nent housing in the rm of development. tirement housing. Blue
Respondent Number Respondent Name Respondent Organisation Summary of Response	342 Simon Tofts (Pla Blue Cedar Hom Welcome the pr County. This sho The Council sho Cedar Homes at the purchaser to	nning Manager) es oposed zero CIL charge on all retiren ould assist in bringing forward this for uld set out in full the definition of ret tach a restrictive covenant on each h	nent housing in the rm of development. Firement housing. Blue house they sell requiring

Respondent Number	378Representation Number1
Respondent Name	Tim Gent (Savills)
Respondent Organisation	Mabey Bridge
Summary of Response	Concern as to whether or how the development costs information submitted for the Fairfield Mabey site has informed the content of the viability report. Note that further information on development costs can be supplied to the Council.
Requested Change	Clarify how the development costs information has been assessed, accepted and applied, albeit recognising the need for confidentiality. Discuss the implications of the further development costs information.
LPA Response	The original CIL viability study made use of information provided by the developers but was unable to demonstrate how because of confidentiality concerns from the scheme promoters. Discussions have been held with the representor who has provided updated costs information that has been taken into account in the revised viability testing report.
Recommendation	Consider the implications of the revised viability testing for the Draft Charging Schedule.
Respondent Number	378Representation Number2
Respondent Name	Tim Gent (Savills)
Respondent Organisation	Mabey Bridge
Summary of Response	Benchmark land values for urban sites are much too low. A comparison with Merthyr and Caerphilly is not valid given the distance (both geographical and commercial) between these areas. Note that is inappropriate to record in the report that the development industry workshop broadly agreed with the rates / failed to provide alternatives.
Requested Change	
LPA Response	Note that the land value benchmarks are the estimated lowest values that a landowner may sell for, not the highest values that may be achieved.
	Fairfield Mabey site is in industrial use and the testing applies the benchmark for urban sites, which is a premium of more than 60% over the industrial land value benchmark. Premium over existing use value is in line with the guidance in the Local Housing Delivery Group's 2012 "Viability testing local plans". These benchmarks do not preclude the possibility that sites may change hands at higher values than the benchmarks, assuming that the development is able to support it, but recent RICS research (Financial Viability Appraisal in Planning Decisions: Theory and Practice, 2015) firmly advises against the use of market value as a mechanism for estimating benchmarks.

Respondent Number	378	Representation Number	3
Respondent Name	Tim Gent (Savills)	
Respondent Organisation	Mabey Bridge		
Summary of Response	experience of gre	s are very low. £40,000 per acre does not eenfield/brownfield development. Note it on at the development industry workshop	is inappropriate to
Requested Change	Welcome discuss	sion on with the Council on this matter.	
LPA Response	costs is applied t the different req sites or standard "opening up cost includes within e infrastructure, ar	100,000/net ha (£40,470/acre) allowance o both brownfield and greenfield strategi uirements for different types of site i.e. s site preparation for brownfield sites. The " by the repreentor relates to items that xternal works, opening up costs and site nd therefore a like for like comparison can wing should be considered:	c sites to reflect ervicing greenfield reference to the viability testing specific
	For a 'typical' 95 site preparation plots, as well as f recognised that a £100,000/net ha combines to c.£1 included at £10,3 £25,630/dwelling £4,800/dwelling	des an allowance for external works at 15 sq m dwelling this is c.£12,030. This is to and the provision of services within the s frontage roads and landscaping etc. For la additional costs may be incurred and add are allowed for. At 30 dph this is £3,300 5,330/dwelling. In addition site specific in 800/dwelling for SAH3 Fairfield Mabey (ta g), with an additional scenario adding a fu taking the total to £30,430/dwelling. On imately £0.77m and £0.9m/ha respective	cover standard te to the build rger sites it is tional costs of per dwelling. This ifrastructure was king the total to irther an area basis these
	requirements are	e costs beyond these allowances and out e expected to be revealed as part of due o e specific land price negotiations.	
		ns have taken place with the representon Ided in the updated viability testing.	and revised
Recommendation	Consider the imp Charging Schedu	lications of the revised viability testing fo le.	r the Draft

Respondent Number	378Representation Number4
Respondent Name	Tim Gent (Savills)
Respondent Organisation	Mabey Bridge
Summary of Response	Figures used for the average cost of a S106 payment mask substantial variation either looking backwards (towards agreements completed) or forwards to the sites likely to come forward. Question how the £1,000 assumed per unit plus the CIL charge and low costs set out in Annex 1 of the report can add up to the total costs associated with the Fairfield Mabey site.
Requested Change	Welcome discussion on this matter before further progress is made with CIL.
LPA Response	The CIL viability testing has assumed a standard Section 106 contribution of £1k per dwelling, equivalent to the current contribution for provision of children's play space that is generally provided on-site. Other current Section 106 contributions such as adult recreation and education would be expected to be replaced by CIL. It is recognised that the Mabey Bridge site does have additional site specific development requirements that would not fit comfortably into the CIL approach (e.g. the proposed riverside walk that will contribute substantially to adult recreation facilities in Chepstow and is necessary for Green Infrastrucuture/Biodiversity purposes to bring forward development of the site). Following discussions with the representor, the potential Section 106 requirements have been reviewed for the updated viability testing.
Recommendation	Consider the implications of the revised viability testing for the Draft Charging Schedule.
Respondent Number	378Representation Number5
Respondent Name	Tim Gent (Savills)
Respondent Organisation	Mabey Bridge
Summary of Response	Proposal to add a waterside value premium is not support by evidence relied on because: unconventional waterside views; evidence from nearby Severn Quays does not support the premium; all sites have special characteristics and inappropriate to single out Fairfield Mabey.
Requested Change	
LPA Response	The principle of a waterside premium is well established, with recent evidence set out in the Knight Frank report cited in the viability report. The CIL viability testing has used a very conservative interpretation of this research, with about half the suggested up lift applied to 25% of the site. In addition, the asking prices on the adjacent Severn Quays waterside site demonstrate a premium over standard Chepstow values. Discussion with the site promoters suggests that there may be some house price premium although no site specific value assumptions have been made available by the site promoters.
Recommendation	No change.
	Page 171

Respondent Number	378	Representation Number	6
Respondent Name	Tim Gent (Savills)		
Respondent Organisation	Mabey Bridge		
Summary of Response	assumptions mad roundabout sche afforded. Concer delivering specific unspecific /limite Regulation 123 lis schedule of what clear that: a) there will be a could be used for b) the sustainable for highway and t these will therefor c) the site has exe fund for sustaina warranted. d) the scheme wi retail space is pro- will increase e) there is signific Chepstow f) proposals for th (sport and recreat Accordingly, there and the rates to b the right vehicle for	cellent accessibility credentials - contrib ble transport for an otherwise rural aut Il trigger an improvement to the town c oposed on the site and spending / footfa cant capacity within the primary and sec he site will also make substantial provisi	for the High Beach hen zero CIL can be harged with used to fund some c infrastructure. The pansion in the s for the site it is posed and what CIL nfrastructure) ile will not be used d with the scheme - uting to a general hority is not entre. No competing ill in the town centre condary schools in on for open space the concept of CIL hat CIL may not be e unlikely to be
Requested Change	•	a zero rate should be applied to Fairfield CIL could adversely affect the viability of	
LPA Response	£1k per dwelling, children's play sp Section 106 contri- expected to be re- does have addition fit comfortably in will contribute su necessary for Gre- development of to potential Section viability testing. The Welsh Gover road are awaited estimating poten	esting has assumed a standard Section 2 equivalent to the current contribution bace that is generally provided on-site. On ributions such as adult recreation and ex- eplaced by CIL. It is recognised that the N onal site specific development requirem to the CIL approach (e.g. the proposed in obstantially to adult recreation facilities even Infrastrucuture/Biodiversity purpose the site). Following discussions with the 106 requirements have been reviewed nment's requirements for highway work . It is not possible, therefore, to achieve tial transport infrastrucutre costs. Two se sed viablity report - the second including Page 172	for provision of Other current ducation would be Mabey Bridge site ents that would not riverside walk that in Chepstow and is es to bring forward representor, the for the updated ks on the A48 (T) any precision in scenarios have been g the full cost of
16		Community Infrastructure Levy Prelin	inary Draft Charging Sc

	improvements to High Beech roundabout.
Recommendation	Consider the implications of the revised viability testing for the Draft Charging Schedule.
Respondent Number	378Representation Number7
Respondent Name	Tim Gent (Savills)
Respondent Organisation	Mabey Bridge
Summary of Response	A small convenience store could be appropriate at the Fairfield Mabey site. This would not perform like the models tested in the viability report and in the short term at least overall viability may be a key issue.
Requested Change	May be appropriate to waive the charge on A1 out-of-centre stores proposed of (or below) a certain size or which are proposed to be part of the larger strategic sites.
LPA Response	The CIL Regulations exempt development with a gross internal floor area of less than 100 sq. m. from payment of the levy. It is likely, therefore, that a small retail unit of the type referred to would be exempt from a CIL charge.
Recommendation	No change.
Respondent Number	378Representation Number8
Respondent Name	Tim Gent (Savills)
Respondent Organisation	Mabey Bridge
Summary of Response	Concerns that CIL is too blunt a tool generally and if pursued in the manner proposed will negatively affect proposals for the site.
Requested Change	Welcome a meeting to explain this point and to share technical/ commercial information about the site.
LPA Response	The CIL viability testing has assumed a standard Section 106 contribution of £1k per dwelling, equivalent to the current contribution for provision of children's play space that is generally provided on-site. Other current Section 106 contributions such as adult recreation and education would be expected to be replaced by CIL. It is recognised that the Mabey Bridge site does have additional site specific development requirements that would not fit comfortably into the CIL approach (e.g. the proposed riverside walk that will contribute substantially to adult recreation facilities in Chepstow and is necessary for Green Infrastrucuture/Biodiversity purposes to bring forward development of the site). Following discussions with the representor, the potential Section 106 requirements have been reviewed for the updated viability testing.
Recommendation	Consider the implications of the revised viability testing for the Draft Charging Schedule.

Respondent Number	381	Representation Number	1
Respondent Name	Mr D Addams-Wi	illiams	
Respondent Organisation	Llangibby Estate		
Summary of Response	£110 per square	metre charge will discourage new develo	opment.
Requested Change	Category (2) Tabl	e 1 of the PDCS should be broken down	into sub-categories.
LPA Response	explained how it Abergavenny, Ch Monmouthshire) testing has attem discouraged from Villages, as categ	rovided in support of the representation, is felt Category (2) (Non-strategic sites in epstow and Monmouth and the Rural Re should be broken down into sub-catego opted to ensure that residential developm n coming forward. Sites in rural areas in N orised in the LDP, that are required to pr ng are exempt from the CIL charge.	n the Main Towns of est of ries. The viability nent will not be Main and Minor
Recommendation	No change.		
Recommendation Respondent Number	No change. 457	Representation Number	1
	-		1
Respondent Number	457		1
Respondent Number Respondent Name	457 Alistair Macdona Bovis Homes Ltd CIL guidance has	ld (RPS) been updated since February 2014 - accorreviewed and updated in light of the late	ordingly the viability
Respondent Number Respondent Name Respondent Organisation	457 Alistair Macdona Bovis Homes Ltd CIL guidance has report should be guidance (June 20	ld (RPS) been updated since February 2014 - accorreviewed and updated in light of the late	ordingly the viability est version of the
Respondent Number Respondent Name Respondent Organisation Summary of Response	457 Alistair Macdona Bovis Homes Ltd CIL guidance has report should be guidance (June 20 Review / update	ld (RPS) been updated since February 2014 - accorreviewed and updated in light of the late 014).	ordingly the viability est version of the CIL guidance.

Respondent Number	457	Representation Number	2
Respondent Name	Alistair Macdona	ld (RPS)	
Respondent Organisation	Bovis Homes Ltd		
Summary of Response	disputed at the D dismiss these vie forward. Further proposed land va with the experier	es used in the viability report are too low. Development Industry Workshop and it is r ws by saying that no specific alternative la evidence should be gathered by the Coun ilues or identify alternative values which a nee of the development industry represen to assist the Council in this regard.	not sufficient to nd value was put cil to justify its lign more closely
Requested Change	Council to provid identify alternation	e further evidence to justify proposed lan ve land values.	d values or
LPA Response	consultation with has been reviewe Local Developme line with Local He research (Financi	ation (research reports dealing with land w in the development industry and data from ed. Standard benchmark land value found ent Plan examination. Greenfield benchma pusing Delivery Group and HCA guidance. al Viability Appraisal in Planning Decisions wadvises against the use of market values	Land Registry) sound as part of ark developed in April 2015 RICS : Theory and
Recommendation	No change.		

Respondent Number	457	Representation Number	3
Respondent Name	Alistair Macdona	ıld (RPS)	
Respondent Organisation	Bovis Homes Ltd		
Summary of Response	considerably hig value is applied t warehouse, desp redevelopment of greenfield land. residential and n costs for non-res Bovis cannot the viability assessm considered to be	nptions for non-residential develop ther than those for residential develop to both town centre offices and out of bite the likelihood that town centre of for brownfield land and out of town r The Council is therefore inconsistent on-residential development, applyin idential development than compara refore support the assumptions / m ent. The land value figures for reside an understimation of land value, pa he values for non-residential sites.	opment. The same land of centre retail uses would involve retail would likely occupy t in its assumptions for ng higher development able residential sites. ethodology within the retial sites are
Requested Change	residential sites development co	nt approach between land values fo - this will enable a fair comparison b sts of all schemes and their ability to ucture costs through CIL.	etween the
LPA Response		land values for different uses to var is no inconsistency in this approach.	
Recommendation	No change.		

Respondent Number	457	Representation Number	4
Respondent Name	Alistair Macdona	ld (RPS)	
Respondent Organisation	Bovis Homes Ltd		
Summary of Response	PDCS fails to prov	vide sufficient evidence to support the p	proposed CIL rates:
	is clear that 'char aggregate fundin Paragraph 28 of evidence of the i development in t good practice for list and proposed stage to provide bear. There is a la Infrastructure Pla the specific site i is given of the to	ry to government guidance. Paragraph 2 ging authorities should focus on provid g gap that demonsrates the need to pu the guidance advises that the PDCS sho infrastructure needs of the area and the that area to fund that infrastructure in w the charging authority to to publish its I policy for scaling back Section 106 agro clarity on the financial burden that devo ack of evidence on strategic infrastruct an' in Appendix 1 of the Adopted LDP or infrastructure requirements for strategic tal cost of infrastructure that the Coucil the procedural requirements of the Re	ing evidence of an t in place the levy'. uld be based on ability of whole or in part. It is draft infrastructure eements at PDCS elopers can expect to ure needs. The 'Draft nly provides a list of c sites. No indication
	be developer fun Draft Regulation the LDP strategic be funded throug to have consider infrastructure th	rasture Plan' indicates that the majority ided and secured through Section 106 A 123 Schedule confirms that infrastructu sites identified in the Council's Draft In gh Section 106 contributions. The evide ed the viability implications of providing rough Section 106 agreements and the memes to afford the identified CIL rates.	Agreements. The ure assocated with frastructure Plan will nce base appears not g such major ability of
	for CIL. The infra and there is no e gaps in funding c There is no evide strategic infrastr	e of a sound evidence base there is no o structure requirements arising from the vidence to whether the funds would be or whether any funding sources are avai ence that the proposed CIL rates are neo ucture or provide adequate funding to o ned development alongside infrastructu	e LDP are unknown e sufficient meet any lable to the Council. cessary to deliver ensure the timely
Requested Change	more detailed Re	quires thorough re-examination and ex egulation 123 list before any further pro proposals for CIL.	
LPA Response	to be published a 28 of the guidant detail as possible The Council did p the the categorie CIL. Appendix 1 o site specific infra 'place-making' an was provided as	of the guidance does not require detail at PDCS stage, although it is acknowledg ce suggests that it is 'good practice' to p e of infrastructure proposals to accompa- bublish a draft Regulation 123 list with t es of development that it is proposed to of the LDP is not the 'Draft Infrastructure structure for the LDP strategic sites. A nd other proposals by settlements to be Annex 2 of the Draft Infrastructure Plar he LDP process. It is recognised that fur Page 177	ged that paragraph provide as much any the consultation . the PDCS, setting out b be funded through e Plan' and only lists draft list of potential e funded through CIL n produced in July
Community Infrastructure Le	evy Preliminary Dra	0	

	to refine the list and this will be carried out during the production of the Draft Charging Schedule in order to be in a position at Examination to set out 'a draft list of the projects or types of infrastructure that are to be funded in whole or in part by the levy' and 'any site-specific matters for which Section 106 contributions may continue to be sought' (paragraph 17 of guidance).
	(2) As described in answer to (1) above, Appendix 1 of the LDP is not the whole Draft Infrastructure Plan, which is a separate document. It is acknowledged that the majority of the infrastructure provision for strategic sites is identified as being developer funded, although the Schedule will need amendment as it is intended that some items listed will be funded through CIL (e.g. off-site adult recreation). The CIL viability testing has attempted to take into account the exceptional costs associated with the strategic sites (where known) in order to ensure that a CIL rate can be charged that does not adversely affect their viability.
	(3) It is not agreed that there is not a need for CIL, although it is recognised that further work is required on refining the list of infrastructure set out in the Draft Infrastructure Plan (which is not just Appendix 1 of the LDP), establishing the 'funding gap' and identifying the site specific infrastructure that will be funded through Section 106. In this respect, an addendum report will be provided to supplement the Draft Infrastructure Plan produced for the LDP in July 2013.
Recommendation	Carry out further work on refining the list of infrastructure set out in the Draft Infrastructure Plan (July 2013), establishing the 'funding gap' and identifying the site specific infrastructure that will be funded through Section 106.

Respondent Number	457	Representation Number	5
Respondent Name	Alistair Macdona	ld (RPS)	
Respondent Organisation	Bovis Homes Ltd		
Summary of Response	Support separate categorisation of strategic LDP sites and application of lower CIL rate to reflect higher development costs associated with delivery of these sites. However, question whether strategic sites would continue to be viable if CIL is applied at rate of £60 per sqm. The viability testing has been based on gross rather than net density figures - given that some sites will not be capable of development of 100% of the site area, a lower density figure or gross to net density allowance should be applied. In the case of Wonastow Road the development capacity of the site is limited and the overall density of development reduces to 13dph based on the overall site area. Consequently, the site would be unable to support the level of infrastructure costs anticipated by Chart 3.1 even at the lowest density calculation.		
Requested Change	A lower density f	igure or a gross to net density allowance	should be applied.
LPA Response	uses a net develo be developed. W part of the alloca	on may have misunderstood the testing a opment density and then recognises that i /onastow Road gross area (excluding the tion that is in flood plain) is 19.61ha and 60 dwellings which is 27dph net or 22 dph	not all the site will non-developable net is 16.46ha.
Recommendation	No change.		

Respondent Number	457	Representation Number	6
Respondent Name	Alistair Macdona	ld (RPS)	
Respondent Organisation	Bovis Homes Ltd		
Summary of Response	estimates and ar planning and des strategic sites. Gi specific infrastru realistic to apply of Sudbrook Pap landowners to re viability of develo investing in Mon to all strategic sit falls below the lo	nformation on Site specific infra e subject to change as projects sign stages. Additional costs var iven the significant variations in cture costs and existing land var a uniform rate of CIL to all stra er Mill). Need to ensure that CI elease land for development, w opment schemes and will not c mouthshire. If the Council inter- tes a cautious approach must b owest maximum potential CIL a Agree with 30% buffer applied tial CIL figures.	advance through the cy considerably between the development yield, site lues, question whether it is tegic sites (with the exception L wil not remove incentive for ill not adversely affect the lissuade developers from ads to apply a single CIL rate e adopted to ensure the CIL and a buffer is applied to
Requested Change	Review maximur	n potential CIL figures for the r	easons set out above.
LPA Response	where available.	been refreshed, to include new Delivery on strategic sites is in s will be set so that policy comp	nportant to the success of the
Recommendation	No change.		

Respondent Number	457	Representation Number	7
Respondent Name	Alistair Macdona	ld (RPS)	
Respondent Organisation	Bovis Homes Ltd		
Summary of Response	development. Ho extension to a str at Drewen Farm, per sq m which c consideration ne ensure sufficient schedule to allow	ve of the geographical charging zones for owever, question the charging zones in the rategic site. For example, an extension of Monmouth would be subject to a higher overs the rest of rural Monmouthshire. F eds to be given to the practical future app flexibility is allowed within the terms of the rute Council to apply the CIL rate for strate ions to those sites upon the grant of plane	e context of an the site allocation CIL charge of £110 urther blication of CIL to he charging tegic sites to any
Requested Change	Schedule to ensu	clarification on this point within the Draf re such proposals are not penalised throu based on strict application of the geogra	igh the application
LPA Response	additional infrast be future propos onto Drewen Far expected that if p opening up costs The viability testi allocated throug that should any s	e proposed for LDP strategic site allocation ructure costs of bringing these sites forwar als to extend the existing Wonastow Road m land through a departure application the planning permission were to be granted a would have been met in developing the of ng of case study sites can only relate to si n an adopted development plan. It is cons ites come forward outside the development meet the general CIL charge based on the located.	ard. Should there d allocation further nen it would be ny intial additional original allocation. tes that have been idered appropriate ent plan process
Recommendation	No change.		

Respondent Number	457	Representation Number	8
Respondent Name	Alistair Macdon	ald (RPS)	
Respondent Organisation	Bovis Homes Lto	1	
Summary of Response	across Monmou residential deve value is applied warehouse, des redevelopment greenfield land. comparable site inconsistent in i and methodolog to secure strate	oposed application of a zero CIL rate t thshire. Question the land value assur lopment which underpins these findin to both town centre offices and out of pite the likelihood that town centre us of brownfield land and out of town re Non-residential land values are consid values for residential use meaning the ts assumptions. Therefore unable to su gy within the viability assessment. Whe gic infrastructure funding through dev these in full and seek to spread the bu pment.	mptions for non- ags. The same land f centre retail ses would involve tail would likely occupy derably higher than at the Council is upport the assumptions ere opportuities exist relopment, the Council
Requested Change	values to enable	istent approach between non-resident a fair comparison between the devel eir ability to contribute towards the st IL.	opment costs of all
LPA Response	the uses. There for all non-resid proposed for ou other non-resid cases it is the va development, le only the retail u in terms of nega	r land values for different uses to vary is no inconsistency in this approach. T ential development. A CIL rate of £200 at of centre A1 retail uses. In terms of a ential uses, this has little to do with lan lues that are not sufficient to cover th et alone cost of land. Of the 13 non-res ses have a positive residual land value ative residual values is demonstrated in a been little activity in terms of non-re eculative basis.	There is not a zero rate O per sqm is being a zero retail rate for nd values – in most be costs of sidential uses tested e. This viability position n the local market
Recommendation	No change.		

Respondent Number	457Representation Number9
Respondent Name	Alistair Macdonald (RPS)
Respondent Organisation	Bovis Homes Ltd
Summary of Response	(1) Unable to judge whether or not the Council has achieved an acceptable balance between infrastructure funding and economic viability in view of the failure of the Regulation 123 list to define strategic infrastructure requirements and the associated costs which justify CIL.
	(2) Also concern that if development costs are too prohibitive / fail to provide adequate return for developers sites may remain undeveloped.
Requested Change	Review and update the evidence base to enable a fair assessment as to whether the PDCS is appropriately balanced.
LPA Response	(1) It is recognised that further work is required on refining the Regulation 123 list and identifying strategic infrastructure projects.
	(2) The viability testing has been carried out to attempt to ensure that the CIL rate does not prevent development coming forward in the County. The 'balance' has been achieved through a thorough review of viability across a range of site types. Where necessary, the testing is being updated and refined to meet some of the concerns raised.
Recommendation	Carry out further work on refining the list of infrastructure set out in the Draft Infrastructure Plan (July 2013), establishing the 'funding gap' and identifying the site specific infrastructure that will be funded through Section 106.
Respondent Number	458 Representation Number 1
Respondent Name	Huw Jones (Turley)
Respondent Organisation	ALDI Stores Ltd
Summary of Response	The application of CIL and the evidence base underpinning the Draft Charging Schedule should be in accordance with Government guidance and statutory provisions including PPW and CIL Regulations. We trust that the LPA has considered all relevant guidance in preparing their PDCS. It is important that the implemented Charging Schedule provides robust, clear and concise guidance.
Requested Change	No change requested.
LPA Response	Comment noted. It is considered that the CIL proposals have been prepared in accordance with the appropriate regulations, guidance etc.
Recommendation	No change.

Respondent Number	458	Representation Number	2
Respondent Name	Huw Jones (Turle	у)	
Respondent Organisation	ALDI Stores Ltd		
Summary of Response	sq m) and the use do not all operate charges are not r Plymouth CC CIL levels of effiency high CIL rate cou investment resul County. If the LPA categories of reta	ng the proposed A1 out of centre retail le e of five specific retail typologies. Nationa e the same business models - at present t eflective of this (reference made to Exam Charging Schedule). ALDI operate a mode and low overheads, providing accessible Id impact on the viability of the business a ting in a loss of key discount retail provision A does not make a distinction between diff ail development, the CIL change must be r a particular retail use, irrespective of the s	I food operators he proposed ination of the I based on high low-cost goods. A and deter future on within the ferent sizes and nade viable so as
Requested Change		on is required regarding the proposed retains and approach.	ail levy in terms of
LPA Response	as this would pro contrary to regul have been consid different location many larger Aldi operator and mo forward within N provide values for some degree the account (as set o Therefore it is co	not be set according to a specific operator vide a competitive advantage and would ation and state aid rules. However, differed lered (small convenience store and small ns. The small supermarket example is a version stores and is therefore representative of re importantly of the type of stores most fonmouthshire over the Plan period. The r supermarkets is across all operators and rental values and yields for Aldi are also a ut in the Non-Residential Addendum, Sep nsidered that an appropriate range of reta- that the evidence that supports the rate is	therefore be ent sizes of store supermarket) in ry similar size to this particular likely to come evidence used to d therefore to already taken into tember 2015). ail typologies have
Recommendation	No change.		

Respondent Number	458	Representation Number	3
Respondent Name	Huw Jones (Turle	ey)	
Respondent Organisation	ALDI Stores Ltd		
Summary of Response		y Review: Trigger points whereby a review the evidence presented. This is importan to investors.	-
Requested Change	Provide trigger p	oints to indicate when a review of CIL wo	uld be required.
LPA Response	The CIL Guidance states that: 'Charging authorities must keep their chargin schedules under review and should ensure that levy charges remain appropriate over time. For example charging schedules should take accour of changes in market conditions, and remain relevant to the funding gap for the infrastructure needed to support the development of the area.' Government does not prescribe when reviews should take place. However in addition to taking account of market conditions and infrastructure need charging authorities should also consider linking a review of their charging schedule to any substantive review of the evidence base for the relevant Plan. It seems, therefore, that it would be appropriate to carry out a review of CIL at the same time as the LDP is reviewed (generally to commence fou years after adoption unless there are exceptional circumstances). It is difficult to see how precise 'trigger points' could be established for review the CIL charge (and none are prescribed in government guidance) although land values and build costs will be kept under regular review. The LDP Ann Monitoring Report provides a vehicle for this and an annual report is also required on how CIL is spent.		es remain ould take account ne funding gap for the area.' e place. However, rastructure needs, of their charging or the relevant carry out a review o commence four cances). It is ished for reviewing idance) although ew. The LDP Annual
Recommendation	No change.		

Respondent NameHuw Jones (Turley)Respondent OrganisationALDI Stores LtdSummary of ResponseLack of clarity on what basis additional S106 contributions would be sought for retail development following the adoption of CIL.Requested ChangeClarify what basis additional S106 contributions would be sought for retail development following adoption of CIL.LPA ResponseSection 106 contributions will be established on a case by case basis depending on the infrastructure necessary to bring a development forward. The Draft Regulation 123 List indicates that sustainable transport improvements and town centre improvements (two items that commonly require contributions will no longer be required for such items. The viability testing has included a sufficient buffer (greater than 50% for both supermarkets and retail warehouses) to ensure that viability is not adversely impacted by the properties (Licharge.Respondent Number458 Representation Number	Respondent Number	458Representation Number4
Summary of ResponseLack of clarity on what basis additional S106 contributions would be sought for retail development following the adoption of CIL.Requested ChangeClarify what basis additional S106 contributions would be sought for retail development following adoption of CIL.LPA ResponseSection 106 contributions will be established on a case by case basis depending on the infrastructure necessary to bring a development forward. The Draft Regulation 123 List indicates that sustainable transport improvements and town centre improvements (two items that commonly require contributions from retail developments) will be funded through CIL.RecommendationNo change required.Respondent YumberMathematication <th< td=""><td>Respondent Name</td><td>ıw Jones (Turley)</td></th<>	Respondent Name	ıw Jones (Turley)
Instructionfor retail development following the adoption of CL.Requested ChangeClarify what basis additional S106 contributions would be sought for retail development following adoption of CL.LPA ResponseSection 106 contributions will be established on a case by case basis depending on the infrastructure necessary to bring a development forward. The Draft Regulation 123 List indicates that sustainable transport improvements and town centre improvements (two items that commonly require contributions from retail developments) will be funded through CL. If this is carried through to final Regulation 123 List then Section 106 contributions will no longer be required for such items. The viability testing has included a sufficient buffer (greater than 50% for both supermarkets and retail warehouses) to ensure that viability is not adversely impacted by the propsed CLL charge.RecommendationNo change required.Mespondent Number458Respondent Number458	Respondent Organisation	.DI Stores Ltd
development following adoption of CIL.LPA ResponseSection 106 contributions will be established on a case by case basis depending on the infrastructure necessary to bring a development forward. The Draft Regulation 123 List indicates that sustainable transport improvements and town centre improvements (two items that commonly require contributions from retail developments) will be funded through CIL. If this is carried through to final Regulation 123 List then Section 106 contributions will no longer be required for such items. The viability testing has included a sufficient buffer (greater than 50% for both supermarkets and retail warehouses) to ensure that viability is not adversely impacted by the propsed CIL charge.RecommendationNo change required.Merspondent Number458Respondent Number5	Summary of Response	
depending on the infrastructure necessary to bring a development forward. The Draft Regulation 123 List indicates that sustainable transport improvements and town centre improvements (two items that commonly require contributions from retail developments) will be funded through CLL. If this is carried through to final Regulation 123 List then Section 106 contributions will no longer be required for such items. The viability testing has included a sufficient buffer (greater than 50% for both supermarkets and retail warehouses) to ensure that viability is not adversely impacted by the propsed CLL charge.Recommendation458Representation Number5	Requested Change	
Respondent Number458Representation Number5	LPA Response	pending on the infrastructure necessary to bring a development forward. The Draft Regulation 123 List indicates that sustainable transport provements and town centre improvements (two items that commonly quire contributions from retail developments) will be funded through CIL. this is carried through to final Regulation 123 List then Section 106 ntributions will no longer be required for such items. The viability testing is included a sufficient buffer (greater than 50% for both supermarkets and tail warehouses) to ensure that viability is not adversely impacted by the
	Recommendation	change required.
Respondent Name Huw Jones (Turley)	Respondent Number	458 Representation Number 5
Respondent Warne naw Jones (raney)	Respondent Name	uw Jones (Turley)
Respondent Organisation ALDI Stores Ltd	Respondent Organisation	DI Stores Ltd
Summary of Response Lack of detail on the intended administrative costs and processes.	Summary of Response	ck of detail on the intended administrative costs and processes.
Requested Change Helpful if the LPA could outline within the PDCS the intended adminstrative costs and processes.	Requested Change	
LPA Response The CIL Regulations indicate that a charging authority can spend up to 5% of the total levy receipts on adminstrative expenses. The precise arrangements for administrating CIL remain to be determined and it is not considered necessary to establish them at this stage. Charging authorites are required to publish an annual report on how CIL money has been spent. That would be the opportunity for scrutiny of any administrative costs that arise and it not considered necessary or appropriate to publish intended costs at the present time. Similarly, precise administrative processes have not yet been established. The amount to be spent in a locality will depend on the Council's priorities as set out in its Infrastructure Plan, which will be prepared in consultation with local communities. It would be hoped that the County Council and Town and Councils would be able to align their priorities to ensure that the best use is made of available resources. A protocol for liasing and consulting with local communities and deciding on spending priorites will be developed as CIL is progressed.	LPA Response	e total levy receipts on adminstrative expenses. The precise arrangements r administrating CIL remain to be determined and it is not considered cessary to establish them at this stage. Charging authorites are required to ablish an annual report on how CIL money has been spent. That would be e opportunity for scrutiny of any administrative costs that arise and it not nsidered necessary or appropriate to publish intended costs at the present ne. Similarly, precise administrative processes have not yet been tablished. The amount to be spent in a locality will depend on the Council's iorities as set out in its Infrastructure Plan, which will be prepared in nsultation with local communities. It would be hoped that the County puncil and Town and Councils would be able to align their priorities to asure that the best use is made of available resources. A protocol for liasing ad consulting with local communities and deciding on spending priorites
Recommendation Prior to the adoption of CIL, develop a protocol for liasing and consulting with local communities and deciding on spending priorites.	Recommendation	

Respondent Number	459	Representation Number	1
Respondent Name	Mrs Jeana Hall		
Respondent Organisation	N/A		
Summary of Response	No to wind turbi	nes - uneconomical to build/run.	
Requested Change	No change.		
LPA Response	Comment noted.	This is not a matter for the CIL process.	
Recommendation	No change neces	sary.	
Respondent Number	459	Representation Number	2
Respondent Name	Mrs Jeana Hall		
Respondent Organisation	N/A		
Summary of Response		hat just 15% of CIL money will go to the c too low and very open ended.	ommunity
Requested Change	No change reque	sted.	
LPA Response	community coun Regulations. This town or commun depend on the C	15% of the CIL monies raised in a locality cil in which the development takes place is not to say that additional money will n ity council area. The amount to spent in a puncil's priorities as set out in its Infrastru in consultation with local communities.	is set out in the ot be spent in that a locality will
Recommendation	No change neces	sary.	
Respondent Number	460	Representation Number	1
Respondent Name	Glenn Evans (Stra	ategic Support Manager)	
Respondent Organisation	Aneurin Bevan H	ealth Board	
Summary of Response	Supports the pro	posals set out in the PDCS.	
Requested Change	N/A		
LPA Response	Support noted.		
Recommendation	No change neces	sary.	

This page is intentionally left blank

MONMOUTHSHIRE COUNTY COUNCIL – CIL VIABILITY ASSESSMENT

Updated viability evidence for development of a Community Infrastructure Levy Charging Schedule

Three Dragons December 2015

Final Report



This report is not a formal land valuation or scheme appraisal and should not be relied upon as such. The report has been prepared using the Three Dragons residential toolkit and is based on local authority level data supplied by Monmouthshire County Council, consultations and quoted published data sources. The models used provide a review of the development economics of illustrative schemes and the results depend on the data inputs provided. This analysis should not be used for individual scheme appraisal. No responsibility whatsoever is accepted to any third party who may seek to rely on the content of the report unless previously agreed.

CONTENTS

CONTENTS

EXE	CUTIVE SUMMARY		5
1	Introduction		7
2	Viability testing – residential development		16
3	Viability Testing – notional 1 ha tile	·····	25
	Residential viability testing – Case Study Sites		
5	Residential Viability Conclusions		48

ANNEXES

- 1. Benchmark Land Values
- 2. Testing Assumptions
- 3. Case study profiles
- 4. Development Industry Workshops 18th March notes
- 5. 1 ha Notional Sites Results
- 6. Case Study Results

EXECUTIVE SUMMARY

- 1. The Monmouthshire County Council Viability Assessment update provides the Council with evidence to assist it in drawing up a draft Community Infrastructure Levy (CIL) charging schedule for examination. This update builds upon the July 2014 Viability Study used to inform the CIL Preliminary Draft Charging Schedule (PDCS) published in February 2015 and takes account of the changes in costs and values affecting development in Monmouthshire generally, as well as changes to specific infrastructure requirements for strategic sites. It also undertakes the viability testing on the affordable housing components on the same basis as the November 2014 Monmouthshire Affordable Housing SPG, which has been published in draft since the last viability study was undertaken.
- 2. This report should be read in conjunction with the separate viability testing update for nonresidential uses undertaken by Peter Brett Associates.
- 3. Residential development has been tested through notional 1 ha tiles and through case studies representative of the development planned to take place in Monmouthshire. The notional 1 ha tiles are used to test development on a common basis, which allows the effects of different market areas and different densities to become apparent. The case studies include the seven strategic sites identified in the Local Development Plan as well as other sites, including those planned to provide high proportions of affordable housing.

Development	Recommended CIL rates
SAH1 Deri Farm, Abergavenny	£60
SAH2 Crick Road, Portskewett	£80
SAH3 Fairfield Mabey, Chepstow	£0
SAH4 Wonastow Road, Monmouth	£80
SAH5 Rockfield Farm, Undy	£80
SAH6 Vinegar Hill, Undy	£80
SAH7 Sudbrook Paper Mill	£80
Sites of less than 3 dwellings anywhere in	£0
Monmouthshire	
Non-strategic development of 3 or more	£80
dwellings in Severnside	
Non-strategic development of 3 or more	£100
dwellings in Monmouth	
Other non-strategic development of 3 or more	£120
dwellings elsewhere in Monmouthshire	
Main and minor village affordable housing-led	£0
schemes	
Retirement housing	£0

4. Including a 30% 'buffer', the potential residential development CIL rates that the Council may now like to consider are:

- 5. These rates provide a simple framework of charges and preserve a substantial buffer for the majority of strategic sites, which will help to ensure delivery. The proposed rates means the majority of development will be able to proceed.
- 6. On a 'typical' 85 sq m market 3 bed semi the proposed charges would be £6,800 where the £80/sq m rate applies and £10,200 where the £120/sq m rate applies. The equivalents will be £10,400 and £15,600 respectively for a 130 sq m four bed detached house. This would be in addition to the typical £1,000/dwelling residual s106 and any of the obligations affecting development on the strategic sites. This compares to the current typical s106 payments of £6,000-£7,000 per dwelling, indicating much of the development in Monmouthshire will be paying more under CIL than s106, particularly non-strategic development in higher value areas. Sites of less than 3 dwellings will be unaffected by CIL.
- CIL will remain a small part of the development costs and value e.g. Case study 70 with 10 dwellings in Abergavenny will have a CIL of £120/sq m totalling approximately £85,320 which is 5.2% of total scheme development cost (excluding land purchase) and 4.3% of gross development value.

1 INTRODUCTION

- 1.1 Three Dragons was commissioned by Monmouthshire County Council in 2015 to produce this updated CIL Viability Assessment. This document should be read in conjunction with the Council's forthcoming Infrastructure Plan and regulation 123 list, which will specify the funding gap that CIL will go towards and the type of infrastructure to be funded by CIL. The forthcoming planning obligations SPG will provide further detail on the residual s106/278 requirements.
- 1.2 This report should also be read with the separate Peter Brett Associates report on non-residential viability, which provides recommendations for non-residential CIL rates¹.

Purpose of the Economic Viability Assessment

- 1.3 The viability evidence provided in this report is to assist Monmouthshire County Council in determining a proposed Community Infrastructure Levy (CIL) charging schedule for residential and non-residential uses.
- 1.4 The viability testing for this report has been designed to assess:
 - The amount of CIL that residential development can afford.
 - Whether there are differences in viability across the county, sufficient to justify different CIL rates.
- 1.5 The current viability assessment builds on a suite of earlier viability studies. There was an Affordable Housing/Strategic Viability Study in 2010, with additional analysis of the then identified strategic sites in 2011 and a further update in 2012. These formed part of the evidence base in setting the housing policies in the Local Development Plan and have been through the examination process. In July 2014, Three Dragons and Peter Brett Associates undertook residential and non-residential viability testing² and this was used to inform the Monmouthshire Preliminary Draft Charging Schedule (PDCS).
- 1.6 This updated viability evidence takes account of changes in values and costs since 2014 as well as the draft Affordable Housing SPG, which provides direction about the value of affordable housing to mixed tenure schemes.

The Community Infrastructure Levy (CIL)

1.7 The CIL regulations allow charging authorities to set different rates set out in £s per sq metre (or £/sq m) of net additional floorspace for different uses and for different zones – provided these can be clearly identified geographically³. CIL is set out as £s /sq m for developments of 1

¹ PBA, 2015, Monmouthshire County Council Community Infrastructure Levy Viability Assessment Addendum – Update of Non-residential Viability Assessment.

² Three Dragons and Peter Brett Associates, 2014, Viability Evidence for development of a Community Infrastructure Levy Charging Schedule

³ Regulation 13

dwelling or more, or over 100 sq m additional non-residential floorspace. Exemptions include affordable housing, self-build and charities.

- 1.8 DCLG has provided Guidance for the Community Infrastructure Levy⁴, which was added to Planning Practice Guidance in June 2014. This guidance is applicable in Wales and England and explains that charging authorities should not set the rate at the margins of viability. A charging authority's proposed rate or rates should be reasonable, but there is no requirement for a proposed rate to exactly mirror the evidence (para 19). The Guidance has formalised the concept of a viability 'buffer' although it is not quantified (para 19).
- 1.9 The Guidance requires an area-based approach using a 'broad test of viability' using 'appropriate available' evidence (para 19). The testing should include an appropriate range of types of sites across its area, including strategic sites (para 19), with appropriate costs (para 20).
- 1.10 The CIL Guidance explains that the regulations allow charging authorities to apply differential rates for the Levy by geographic zones, development type and scale of development, provided this is justified by the viability evidence (para 21). Undue complexity and state aid should be avoided (para 21)
- 1.11 There will still be s106 contributions in order to make the development acceptable in planning terms. These will have to meet the three tests: \checkmark
 - Necessary to make the development acceptable in planning terms
 - Directly related to the development/
 - Fairly and reasonably related in scale and kind to the development
- 1.12 An allowance for residual s106 contributions have been included within the viability assessments.

Guidance on plan viability testing

1.13 Guidance has also been published to assist practitioners in undertaking viability studies for policy making purposes – "Viability Testing Local Plans - Advice for planning practitioners"⁵ (the Harman Guide)⁻ The approach to viability testing in the Viability Assessment follows the principles set out in the advice. The advice re-iterates that:

"The approach to assessing plan viability should recognise that it can only provide high level assurance."

1.14 The Advice also comments on how viability testing should deal with potential future changes in market conditions and other costs and values and states that:

"The most straightforward way to assess plan policies for the first five years is to work on the basis of current costs and values". (page 26) but that:

⁴ Department for Communities and Local Government (DCLG) , February 2014, Community Infrastructure Levy Guidance,

⁵ The guide was published in June 2012 and is the work of the Local Housing Delivery Group, which is a cross-industry group, supported by the Local Government Association and the Home Builders Federation.

"The one exception to the use of current costs and current values should be recognition of significant national regulatory changes to be implemented......." (page 26)

1.15 This viability assessment has been undertaken in compliance with the CIL regulations and guidance.

Local Plan Policies

- 1.16 The Council adopted the Local Development Plan in 2014. This will guide the future development of Monmouthshire up to 2021. This plan was examined in 2013 and contains current information which is pertinent to this viability assessment and policies that may affect viability. These policies have been reviewed as part of this work and taken into account as part of the viability assessments.
- 1.17 The relevant policies are described in brief in this section of the report. The adjustments to the viability testing in response to the policies are set out in the testing assumptions section.
 - Policy S1 sets out the spatial distribution of new housing provision. This has been used to inform the case studies used for the viability testing.
 - Policy S4 states that the affordable housing requirement is 35% except in Sevenside where 25% is required; main villages where 60% is required for 3 or more dwellings; minor villages where 75% is required for 4 dwellings and 66% is required for 3 dwellings. These requirements have been included within the testing. In the locations where 25% and 35% affordable housing is required, developments of below 5 dwellings may provide a commuted sum for offsite provision; and for developments of 5 or more dwellings the onsite affordable housing is rounded to the nearest unit⁶. Therefore the impacts of rounding are included in the modelling.
 - Policy S7 describes the obligation for development to make appropriate on or offsite provision of infrastructure; and that if there are viability issues, provision of affordable housing will generally take precedence over other infrastructure obligations. The narrative following Policy S7 states that "*It is considered that the LDP strategic sites can be delivered without the need for CIL as each site has specific infrastructure requirements that can be dealt with through a standard Section 106 Legal Agreement.*" Viability testing has therefore used policy compliant affordable housing proportions and has included known site-specific infrastructure requirements as well as a more general allowance for bringing the strategic sites forward for development.
 - Policy S12 requires new development to demonstrate sustainable and efficient resource use. We have used build costs that will include current requirements.
 - Policy CRF2 Outdoor Recreation/Public Open Space/Allotments describes the standards sought by the Council: outdoor playing space of 2.4 hectares per 1,000 population and 0.4 hectares of public open space per 1,000 population; 0.25 hectares of allotment space per 1,000 population (strategic sites and 50+ dwellings only) – i.e. 3.05 ha/1,000 people for

⁶ 0.5 of a unit and above round up, otherwise round down.

larger sites and 2.8 ha/1,000 for smaller sites. With an average household size of 2.35 in Monmouthshire, 1,000 people is equivalent to 425 households – indicating that approximately 0.7 ha of open space is required per 100 dwellings.

- Policy SD4 states that development will include Sustainable Urban Drainage Systems (SUDS). This is part of normal development good practice.
- Policy MV1 states that development that is likely to have a significant transport impact must have a Transport Assessment with a Transport Implementation Strategy. If there will be a significant additional traffic then highway improvements or traffic mitigation will be required.
- Policy MV2 states that development will include appropriate sustainable transport links, including public transport, walking and cycling.
- Allocated sites there are seven strategic sites in the County, which are planned to take approximately 2,000 dwellings out of the 3,349 planned dwellings yet to be completed. The importance of these sites to delivery of the Plan means that they will need to be specifically included within any viability modelling. They are described in detail in the following policies:
 - Policy SAH1 deals with the Deri Farm strategic site and requires that electricity pylons are removed and lines undergrounded; sustainable transport links are provided to Abergavenny centre and that there is a landscape buffer along the northern edge of the site. This is accounted for in the site specific costs and the gross to net developable land area.
 - Policy SAH2 deals with the Crick Road strategic site and requires that 1 hectare of employment land is provided and that there is pedestrian access to Portskewett and Caldicot.
 - Policy SAH3 deals with the Fairfield Mabey strategic site and requires that 3 hectares of employment land is provided (with four starter units financed by an adjacent development), that necessary offsite highway and pedestrian works are undertaken, that there will be a riverside path and that there will be a buffer strip along the River Wye.
 - Policy SAH4 deals with the Wonastow Road strategic site and requires that 6.5 hectares of employment land is provided and that necessary offsite highway works are undertaken.
 - Policy SAH5 deals with the Rockfield Farm strategic site and requires that 2 hectares of employment land is provided, that the masterplan takes account of the SINC on site, that necessary offsite highway works through Magor and Undy are undertaken and that there are contributions to community facilities.
 - Policy SAH6 deals with the Vinegar Hill strategic site and requires that necessary offsite highway works are undertaken and that there are contributions to community facilities.
 - Policy SAH7 Sudbrook Paper Mill deals with the Sudbrook strategic site. There are no specific requirements beyond the housing numbers.

1.18 In addition to these policies, the Council has advised that Rockfield Farm and Vinegar Hill may be required to provide sections of the Magor-Undy bypass (subject to the M4 relief road) and this has been included as part of the assessment.

Affordable Housing SPG

- 1.19 Monmouthshire County Council produced a draft Affordable Housing SPG in November 2014. This includes requirements that affordable housing floor areas meet DQR standards and that the provision of affordable housing through s106 on mixed schemes is undertaken at 42% of the Welsh Governments Acceptable Cost Guidance (ACG) values⁷. The viability testing takes this into account:
 - Although there are no explicit space standards for DQR, Monmouthshire County Council has provided floor areas for DQR-compliant affordable housing; and these floor areas have been used in the testing.
 - The affordable housing values used in the testing use 42% of the values set out in the 2015 ACG, based on the appropriate ACG geography band. The ACG bands are not coterminous with the value zones used in the rest of the testing and so where a value zone spans more than one ACG band, the lower ACG band is used.

Preliminary Draft Charging Schedule

1.20 The Monmouth CIL Preliminary Draft Charging Schedule was published in September 2014. This proposed the following CIL rates.

Category	Geographical Area	CIL rate per square metre
(1)	 Strategic LDP Sites* Deri Farm, Abergavenny (SAH1) Crick Road, Portskewett (SAH2) Fairfield Mabey, Chepstow (SAH3) Wonastow Road, Monmouth (SAH4) Rockfield Road, Undy (SAH5) Vinegar Hill, Undy (SAH6) 	£60
(2)	Non-strategic sites in the Main Towns of Abergavenny, Chepstow and Monmouth and the Rural Rest of Monmouthshire ^{**} except for Category (5) sites.	£110
(3)	Non-strategic sites in Severnside settlements***	£60
(4)	Sudbrook Paper Mill Strategic Site (SAH7)	£0

⁷ http://gov.wales/docs/desh/publications/150401-acceptable-cost-guidance-en.pdf

Category	Geographical Area	CIL rate per square metre
(5)	Sites in Main and Minor Villages, including those identified in Policy SAH11, that are required to provide above 35% affordable housing	£0
(6)	Retirement Housing	£0

Preliminary Draft Charging Schedule Representations

- 1.21 Monmouthshire County Council consulted on the CIL Preliminary Draft Charging Schedule in 2015. Representations mainly focused on aspects of the viability evidence and included:
 - Concern that land value benchmarks are inconsistent or too low.
 - Agreement with a 30% viability buffer.
 - Viability testing inconsistent with the affordable housing value requirements in the Affordable Housing SPG.
 - Concern that CIL rates are too high, with strategic sites and Severnside highlighted.
 - Questioning the premium value attached to riverside housing in Chepstow.
 - The need to include circulation space for flats and garages for houses.
 - Opening up costs should be increased.
 - Developer profit should be higher and internal rate of return (IRR) used as the profit measure.
 - Use of the strategic site specific costs within the testing.
 - Residual s106/278 of £1,000/dwelling is too low.
 - CIL exemptions and lack of detail in the draft Regulation 123 list
- 1.22 This updated Viability Study responds to these representations as follows.

Land Value Benchmarks

1.23 The viability assessment continues to use a premium over existing use as the basis for establishing land value benchmarks, set within the context of appropriate comparables where these are available. It is important to note that the benchmarks represent the *lowest* price that land owners will release land for development, not the highest price (which is typically represented by unfiltered market values). Representations provide evidence of land values in Newport and for schemes with no affordable housing which we do not consider provide more appropriate evidence than that provided by Land Registry for Monmouthshire. Further discussion about the issues around setting a land value benchmark and the evidence used can be found in Section 2 of this report and in Annex 1.

Viability Buffer

1.24 The comment is noted and the buffer retained.

Affordable Housing SPG

1.25 The implications of the new SPG have been discussed with the Council and the updated testing includes values at 42% of ACG and DQR compliant affordable housing space standards, as in the SPG.

CIL rate recommendations

1.26 The basis of the comments about recommended CIL rates included some confusion about gross and net development areas, as well as an emphasis on whether a limited set of development typologies were viable in Severnside. However, the comments about CIL rates are noted and considered in the updated viability appraisals.

Waterside Premium in Chepstow

1.27 Further work has been undertaken in relation to asking prices on the Severn Quays waterside site. This indicates that there is a premium over 'standard' Chepstow values. Therefore the appraisals have continued to use a conservative uplift assumption (equivalent to a 6% uplift) for the Chepstow strategic waterside site (SAH3).

Circulation Space for Flats, and Garages

- 1.28 Updated testing includes 10% circulation for 1-2 story flats.
- 1.29 In relation to garages it should be noted that there is no policy requirement for garages and that there is an expressed preference for car ports instead (MCC, 2013, Domestic Garages SPG). However, the relatively generous build costs provided by BCIS together with the allowance for external works will encompass the cost of providing garages on a proportion of dwellings if developers choose to make this provision. Therefore no changes have been made in the appraisals in relation to garages.

Opening Up Costs

1.30 The allowances used for opening up costs are based on experience and review of scheme costs elsewhere, and discussed as part of the 2014 developer workshop. It is clear that the opening up costs referred to in the representations have a broader definition and also include costs already allowed for in the viability testing, such as external works, residual s106 and site specific infrastructure allowances. Taken together, these allowances are more generous than the amounts suggested in the representations. Therefore no changes have been made in the appraisals for opening up costs (except for some updated information on site specific infrastructure received from some scheme promoters).

Developer Return

1.31 In the representations Savills have argued for higher developer returns including a 20% return for affordable housing. The developer returns of 20% for market housing and 6% for affordable housing were discussed in the developer workshop in March 2014. This discussion also noted that Savills had agreed 20% for market housing and 6% return for affordable housing as a

statement of common ground for the Caerphilly CIL and it is unclear why this should be different in Monmouthshire.

- 1.32 A 20% return for market housing and 6% return are commonly accepted at recent CIL examinations⁸. The issue for profit benchmarks is determining an acceptable return for the likely risk, which is why a higher rate is required for market housing than the affordable housing, with lower risks resulting from sale agreed before construction. This required return against risk should not be conflated with the justifiable but entirely separate consideration of developers maximising returns for investors.
- 1.33 It should be noted that BCIS figures for build cost also include a contractor return, which in effect pushes up the overall return beyond the 20% and 6% used here. We note that the house builders' operating returns have generally been below 20% since before the recession.
- 1.34 The use of IRR⁹ as a measure instead of profit on GDV (as put forward in one representation on the PDCS) may have been discussed informally by practitioners forums but has not been accepted as the preferred measure either in the Local Housing Delivery Group Guidance, the Planning Practice Guidance, or in relation to CIL nor at recent examinations we are aware of.
- 1.35 Importantly, the Three Dragons Toolkit used for undertaking the viability appraisals in Monmouthshire includes a discounted cash flow function, and this is already used for the testing of the larger case studies. This explicitly takes account of investment and returns over time within the framework of a residual land appraisal.

Residual s106/278

1.36 The £1,000/dwelling estimate of the residual s106/278 has been provided by the Council as being a typical sum used to provide on-site children's' play and other minor requirements. This is based upon recent experience. Other items (such as education and sustainable transport) will be funded through CIL and therefore will not form part of s106/278.

Exemptions and R123 List

1.37 The decision to offer exemptions from CIL is up to the Council. The R123 list is outside the scope of this report and is being addressed separately by the Council.

Research evidence

1.38 The research which underpins the original and updated viability assessments includes:

⁸ e.g. Wigan August 2015, Southend on Sea April 2015

⁹ Generally, IRR is a corporate finance tool used to compare the attractiveness of different projects with different timings of investment and return. In its standard form it does not produce a useful output for a residual land value appraisal, partly as the amount available to pay for land is an input, not an output. Issues with IRR include no accepted benchmarks for acceptable IRR, sensitivity to small changes in assumed inputs, lack of agreed information on inputs, lack of transparency and therefore an impression of spurious accuracy when applied as part of an area wide viability analysis. Three Dragons has undertaken separate consultation with housebuilders in 2012/13 about the use of IRR as a measure and this failed to show any compelling case to use it against the more widely understood return on value.

- An analysis of publicly available data to identify the range of values and costs needed for the viability assessment. This includes land registry price data up to April 2015 and build costs from BCIS in September 2015;
- Discussions with council officers from planning, estates and housing departments;
- Analysis of information held by the authority, including a review of historic planning permissions, land sales and information on the strategic sites for development;
- A workshop held in March 2014 with developers, land owners, their agents and representatives from a selection of registered providers in the area. 13 organisations were invited and seven organisations were represented at the workshop, in addition to the Council. A follow on note regarding land values and house prices was then circulated to the 13 organisations originally invited, with one comment received. Annex 5 provides a note of the workshop;
- Subsequent communication via the Council with landowners, developers and their agents of the strategic sites in Monmouthshire, used to collect information about specific costs associated with the sites;
- Further consultation on house prices in August/September 2015. March 2014 workshop attendees were contacted with updated house prices and telephone interviews were undertaken with estate agents active in Monmouthshire.
- Use of the Three Dragons Toolkit, adapted for Monmouthshire to analyse scheme viability for residential development.

2 VIABILITY TESTING – RESIDENTIAL DEVELOPMENT

Principles

2.1 The viability testing uses a residual value approach, the principles of which are set out in the figure below.

Figure 2.1	Residual Value Approach
------------	-------------------------

Total development value (market and affordable) Minus	
Development costs (incl. build costs and return to developer)	
=	
Gross residual value	
Minus	
CIL + planning obligations (including AH)	
=	/
Net residual value (available to pay for land)	

- 2.2 To assess viability, the residual value generated by a scheme is compared with a benchmark value, which reflects a competitive return for a landowner. If the residual value is higher than the benchmark land value, the scheme is considered viable. This is considered through the testing of notional 1 ha tiles (used to test development on a common basis, which allows the effects of different market areas and different densities to become apparent) and through case studies representative of the development planned to take place in Monmouthshire.
- 2.3 Establishing suitable land value benchmarks is an important part of any viability testing. Welsh Government guidance¹⁰states that viability is a key factor in striking the balance between collecting revenue and not setting rates too high (para 2.2); and that viability studies should concentrate on sites where the imposition of CIL may have an impact on viability (para 2.18). It is noted that land values across an area may already result in development becoming unviable or marginal and this needs to be considered (para 2.20). Land value benchmarks used in this study take account of the benchmarks used in the Local Development Plan evidence base, existing use values, Land Registry transaction evidence of local land transactions, recent transactions and the development industry feedback.
- 2.4 The setting of benchmark land values in Monmouthshire takes account of the existing or former uses of the sites. Where the notional site is within an urban area or on a brownfield site outside an urban area the threshold land value uses a premium over industrial land values (as this is the likely former or alternative use) and where the site is a greenfield allocation the

¹⁰ Welsh Government, 2011, Community Infrastructure Levy Preparation of a Charging Schedule,

threshold land value use a premium over agricultural land values. The benchmark land values used in this study are:

- £650,000 per gross ha for urban sites. This figure is 60% over the estimated industrial land value (a premium of 30% is normally considered a suitable incentive), has been discussed at the development industry workshop and is in line with the evidence base for the recently adopted Local Development Plan. This benchmark is also supported by the land transaction evidence although it is noted sale prices are either side of this value. This benchmark is above the comparables in lower value Caerphilly and Merthyr Tydfil¹¹ (up to £500,000/ha used in the CIL viability assessments).
- £250,000 per gross ha for strategic greenfield sites. This is 15-20 times agricultural values, which is in the higher end of the range expected to incentivise greenfield land owners. In addition we assess the impact of a slightly higher benchmark at £300,000 per hectare.
- 2.5 The benchmarks are applicable across Monmouthshire as there is no clear evidence to vary them by location and the development industry indicated that a single set of benchmarks was appropriate.
- 2.6 Further detail on the information used to set the benchmark land values can be found in Annex 1.

Testing Assumptions

2.7 The key assumptions used in the analysis of residual values for both the 1 hectare and case study sites are presented below. These have been discussed as part of the development industry workshop in March 2014, with more recent discussion about house prices in August/September 2015 as part of the updating process. The updating process has also taken into account further information now available for the strategic sites, as well updated build costs based on BCIS.

Item	Rate	Notes
Build costs - Flats (1-2	£1,097/sq m	Includes 15% for external works. BCIS with
storeys)		Gwent location weighting ¹² , 5 year median
Build costs - Houses (2	£981/sq m	Includes 15% for external works. BCIS with
storeys)		Gwent location weighting, 5 year median
Build costs - Bungalows	£1,125/sq m	Includes 15% for external works. BCIS with
		Gwent location weighting, 5 year median

Table 2-1	Development Costs
	Development costs

¹¹ DCLG Live Table 581 states q3 2013 average house prices in Monmouthshire were £208,610 compared to £117,596 in Caerphilly and £103,066 in Merthyr Tydfil.

¹² Building Cost Information Service (BCIS) applies weightings to reflect varying build costs in different parts of the UK and continues to use Gwent as a defined area. The development industry workshop agreed that Gwent costs were suitable for Monmouthshire and other parts of South Wales

Item	Rate	Notes
 Small sites build cost¹³ 2-3 dwellings – houses 2-3 dwellings – flats 2-3 dwellings - bungalows Single dwellings - house 	£1,079/sq m £1,208/sq m (2 storey) £1,238/sq m £1,607/sq m	Single dwelling development costs based on the BCIS values for 'one-off developments'; 2 and 3 dwelling developments based on standard BCIS build costs + 10%. A 15% allowance for external works has been added.
Retirement housing	£1,168	Based on BCIS 5 year median 2 storey sheltered housing; includes 15% for external works.
Professional fees	12% of build costs for 1-3 dwellings; 10% of build costs for 4-50 dwellings 8% of build costs for 51+ dwellings	
Finance	6% of development costs	
Marketing fees	3% of market GDV	
Developer return (market)	20% of market GDV	For market housing
Contractor return (AH)	6% of build costs	For affordable housing
Stamp Duty Land Tax	Variable	Depends on land value
Agents/legal costs	2.5% of residual value	
Sprinklers	£3,075 houses, £879 flats	Source Welsh Government. Not required until Jan 2016
Base residual s106	£1,000 per dwelling	To cover play only, based on the MCC Interim Policy Guidance costs of public open space and children's' play.

2.8 In addition to these costs, an additional allowance has been made for development on the larger sites to reflect additional costs for site specific infrastructure (opening up costs). As discussed at the development industry workshop, this is £100,000 per hectare. This is in addition to the 15% allowance for external works to cover standard site preparation and the

¹³ FSB published a report on build costs for small sites (BCIS, 2015, Housing development: the economics of small sites). Three Dragons has reviewed this work and has agreed with BCIS that the build cost issues with smaller sites primarily relate to single dwelling developments and that 2-5 dwelling developments have costs close to the overall average build costs. Therefore single dwelling build costs are based upon the 'One off development' build costs provided by BCIS while 2 and 3 dwelling developments use 10% above standard build costs, which is the approach used in the 2014 Viability Study.

provision of services within the site to the build plots, as well as frontage roads and landscaping etc.

- 2.9 Expressed on a per dwelling basis, for a 'typical' 95 sq m dwelling the external works is c.£11,880¹⁴, and at 30 dph the opening up costs are £3,300 per dwelling¹⁵, producing a combined total of £15,180/dwelling for costs on larger sites. Added to this will be the site specific infrastructure costs for development on the strategic sites. This will vary depending on the information made available about the sites.
- 2.10 The costs in Table 2.1 above refer to a base residual s106 payment of £1,000 per dwelling, which will be for onsite open space and children's play (and is in addition to the build costs, external works and, where applicable, opening up costs). This compares to the current typical s106 contribution of £6,000-£7,000 per dwelling, which also includes contributions for adult recreation, sustainable transport and education. While the Council has yet to formally determine its approach to the use of CIL through a regulation 123 list, the Council has advised that the current intention is for adult recreation, strategic highways and education to be funded through CIL and that the £1,000 per dwelling will be the typical post-CIL s106 requirement for each household. In addition to this base residual s106 payment, the different strategic sites have their own specific s106 requirements and the cost of these¹⁶ have been included within the modelling for each of the sites.
- 2.11 In the analysis of the case studies (see chapter 4), we include additional costs for certain sites that the Council expects to be directly funded by the development through a s106 agreement.
- 2.12 In addition to having a separate build cost, retirement housing has 6% marketing costs and £120,000 empty property costs, sales are spread over three years and 25% of the GIA is communal space (i.e. non saleable). Affordable housing assumptions are the same as for general housing i.e. 42% of ACG. Retirement housing is assumed to have 18 months until first sale, with sales then spread over the next three years.
- 2.13 The general build cost figures from BCIS have decreased slightly since the 2014 viability testing (except for the single dwelling sites). This confirms anecdotal evidence from around England and Wales that the immediate peak in build costs has passed.

Development Values

Market Housing Values

2.14 House prices vary within Monmouthshire and this viability study uses the value areas identified as part of the 2010 Affordable Housing Viability Study (AHVS) and accepted as being robust at the examination into the Council's Local Development Plan. These value areas were again discussed as part of the development industry workshop held in March 2014 and the house

¹⁴ The external works allowance is £125/dwelling sq m, multiplied by 95 sq m

¹⁵ £100,000 divided by 30

¹⁶ Estimates based upon contact with developers, discussions with Council Officers and reference to the costs used in the Schedule of Infrastructure Provision for Strategic Sites appended to the Local Development Plan.

price analysis undertaken in 2014 and now in 2015 confirms that there are value variations between these areas.

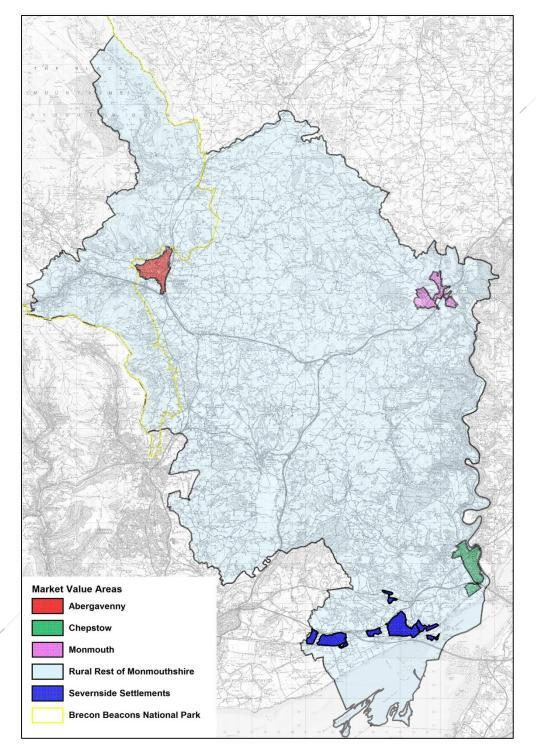


Figure 2.2 House Price Areas in Monmouthshire

Contains Ordinance Survey data © Crown copyright and database right 2014

Severnside settlements are identified in Local Development Plan Policy S1 – Caerwent, Caldicot, Magor, Portskewett, Rogiet, Sudbrook and Undy. The 'Rural Rest of Monmouthshire' includes the main and minor villages and the rural secondary settlements (identified in Local Development Plan Policy S1) and open countryside.

- 2.15 The house prices used for this 2015 update take into account the values used in 2014 and assess recent data to determine whether they need to change. The process included the following tasks:
 - Review of Land Registry price paid data for new build development in 2014 and 2015, plus 2013 for some locations where there was a particular paucity of data. The values were reviewed both at their original values and taking into account subsequent changes in the market (Land Registry's House price index records an increase of 7% between January 2013 and June 2015, and an increase of 3% from June 2014 to June 2015).
 - The Land Registry data was also assessed on a £/sq m basis in order to ensure that difference in dwelling sizes did not skew the estimates.
 - House prices for new build dwellings currently for sale in Monmouthshire were reviewed against the data from Land Registry. Taking into account a discount from asking to achieved prices (estimated at 4%), this provides an up to date indication about prices as well as extending the range of data.
 - The development industry was consulted about the proposed house prices to be used in the assessments. This process included circulation of a briefing paper to attendees of the 2014 workshop and telephone interviews with agents active in Monmouthshire¹⁷. Adjustments were made to the prices in response to the feedback about new build values.
- 2.16 Therefore the house prices used in this viability study update are based upon professional judgement informed by recent achieved new build prices, current new build dwellings for sale and the views of property professionals active in the area. The house price estimates are presented below. Clearly, individual dwellings may sell above or below these averages depending on their size and specific location.

Revised					Rural rest of
Dwelling Prices	Abergavenny	Chepstow	Monmouth	Severnside	Monmouthshire
1 bed flat	£115,000	£125,000	£125,000	£100,000	£115,000
2 bed flat	£130,000	£146,000	£140,000	£120,000	£130,000
2 bed terrace	£170,000	£175,000	£165,000	£140,000	£179,000
3 bed terrace	£195,000	£210,000	£195,000	£170,000	£200,000
3 bed semi	£210,000	£215,000	£200,000	£194,000	£210,000
3 bed detached	£215,000	£220,000	£210,000	£200,000	£224,000
4 bed detached	£310,000	£315,000	£302,000	£290,000	£343,000

Table 2-2a House prices for Monmouthshire Value Areas – per dwelling

¹⁷ Responses were received from 7 agents active in Monmouthshire

Revised					Rural rest of
Dwelling Prices	Abergavenny	Chepstow	Monmouth	Severnside	Monmouthshire
5 bed detached	£375,000	£380,000	£333,000	£325,000	£395,000

Source Three Dragons analysis based on Land Registry Price Paid data for new build, current asking prices (with discount) price per sq m and industry consultation.

					Rural rest of
£/sq m	Abergavenny	Chepstow	Monmouth	Severnside	Monmouthshire
1 bed flat	£2,556	£2,778	£2,778	£2,222	£2,556
2 bed flat	£2,364	£2,655	£2,545	£2,182	£2,364
2 bed terrace	£2,615	£2,692	£2,538	£2,154	£2,754
3 bed terrace	£2,438	£2,625	£2,438	£2,125	£2,500
3 bed semi	£2,471	£2,529	£2,353	£2,282	£2,471
3 bed detached	£2,529	£2,588	£2,471	£2,353	£2,635
4 bed detached	£2,385	£2,423	£2,323	£2,231	£2,638
5 bed detached	£2,419	£2,452	£2,148	£2,097	£2,548

Table 2-2b House prices for Monmouthshire Value Areas – £/sq m

Source Three Dragons analysis based on Land Registry Price Paid data for new build, current asking prices (with discount) price per sq m and industry consultation.

- 2.17 Compared to the values used in 2014, house prices have generally increased slightly, which also accords with the rise in the overall Land Registry house price index for Monmouthshire. The increase is not uniform and will apply to different dwelling types in different areas. Some dwelling types have seen no change and a minority have decreased in price.
- 2.18 Waterfront developments are known to create higher than average values. 2012 research¹⁸ states that prime UK waterfront properties have a 56% premium over inland equivalents, with estuary locations providing 85% premium, harbour locations 78%, coastal locations 52%, river locations 47% and lakeside 28%. While it is unclear to what extent these prime property uplifts will apply in Monmouthshire, it is likely that there will be increased values in water front sites in locations such as Chepstow. A conservative 25% premium (just under half of the average uplift suggested in the research) has been applied to a subset (25%) of dwellings assumed to have good river views for the Fairfield Mabey case study site, which is on the banks of the River Wye in Chepstow. The asking prices for the adjacent Severn Quays waterside site have been reviewed and these also indicate a premium over 'standard' Chepstow values. The Sudbrook Paper Mill case study site is also waterfront, but its location at the foot of the second Severn Crossing makes it a less likely candidate for this kind of uplift.
- 2.19 Small scale "one-off" developments (up to three dwellings) are also known to support higher values, related to the bespoke nature of this scale of development. While some one-off developments with special design and space standards will produce very high values, this viability assessment has sought to model dwellings that are similar to the types of dwellings

¹⁸ Knight Frank, 2012, How do waterfront locations affect prices?

that may also be built as part of larger developments. Based on experience, it has been assumed that these dwellings will command a 10% premium over their estate counterparts. The single dwelling development has also been sensitivity tested at 20% premium, recognising that many single dwellings are bespoke developments able to benefit from a mature environment.

2.20 The values used for modelling the retirement housing are in Table 2.3 below. These have been estimated using the guidance provided by the Retirement Housing Group¹⁹ as there is little current evidence.

	Abergavenny	Chepstow	Monmouth	Severnside	Rural rest of Monmouthshire
1 bed flat	£157,500	£161,250	£150,000	£145,500	£157,500
2 bed flat	£210,000	£215,000	£200,000	£194,000	£210,000

Table 2.3 Retirement Housing Values

Affordable Housing

- 2.21 Policy S4 of the Local Development Plan sets out the requirement for affordable housing to be provided. The policy provides targets for affordable housing for the main settlements and for villages. The following extract shows the policy for the main settlements.
 - In Main Towns and Rural Secondary Settlements as identified in Policy S1 development sites with a capacity for 5 or more dwellings will make provision (subject to appropriate viability assessment) for 35% of the total number of dwellings on the site to be affordable.
 - In the Severnside settlements identified in Policy S1 development sites with a capacity for 5 or more dwellings will make provision (subject to appropriate viability assessment) for 25% of the total number of dwellings on the site to be affordable.

Source Policy S4 Local Development Plan

- 2.22 These affordable housing targets are used for testing the notional 1 ha tile (in chapter 3) and testing a range of case study sites (in chapter 4). There are further policies for provision of affordable housing in the Main and Minor Villages which we deal with in detail through a selection of case studies in chapter 4.
- 2.23 The affordable housing is modelled using 42% of the values in the Welsh Government's Acceptable Cost Guidance²⁰, in line with Monmouthshire County Council's draft Affordable Housing SPG. The Acceptable Cost Guidance figures used are presented in Table 2.4 below.

¹⁹ Retirement Housing Group, 2013, Community Infrastructure Levy and Sheltered Housing/Extra Care Developments briefing note

²⁰ Welsh Government, 2015, Acceptable Cost Guidance/On Costs for use with Social Housing Grant Funded Housing in Wales.

	Abergavenny, Severnside, Rural	Monmouth, Chepstow
Unit Type	Band 4	Band 5
2P1B Flat	£101,900	£108,000
3P2B Flat	£126,600	£133,500
3P2B Bungalow	£157,700	£174700
4P2B House	£161,600	£175,500
5P3B House	£179,400	£194,200
6P4B House	£209,000	£226,000

Table 2-4 Acceptable Cost Guidance 2015.

Source Welsh Government.

Types of testing

- 2.24 Two types of testing have been undertaken for the assessment:
 - A notional 1 hectare site (at a range of densities from 30dph to 50dph); tested in the different value areas in Monmouthshire. This is used to explore the differences in viability between different locations and different densities of development, on a common basis.
 - A series of 45 case studies ranging in size from 1 to 450 dwellings.
- 2.25 Results from the Notional 1 ha tile are reported in chapter 3 and results for the case studies, in chapter 4.

3 VIABILITY TESTING – NOTIONAL 1 HA TILE

Introduction

- 3.1 This section of the report sets out the viability assessments for the 1 ha notional tiles, which are used to explore the underlying viability trends across the county.
- 3.2 The residual value of the notional 1 ha site is calculated using the Three Dragons Toolkit and then compared with the benchmark land value for the area, to estimate the surplus residual value potentially available for CIL.
- 3.3 We model the 1 ha tile in each of the value areas i.e. Severnside, Monmouth, Chepstow, Abergavenny and rural rest of Monmouthshire. The tile is tested for three different densities of development, as agreed with the Council and discussed at the industry development workshop. The three densities are 30 dwellings per hectare (dph), 40 dph and 50 dph. The dwelling mixes for the market housing reflect feedback from the development industry workshop and an analysis of development profiles from a sample of recent planning permissions provided by the Council.
- 3.4 For the affordable housing, the Council advised on the type of dwelling for the different affordable tenures, based on the mix at a recent scheme. These do not vary with scheme density. In practice the mix may vary depending on local circumstances.

	30 dph	40 dph	50 dph
	%s	%s	%s
1 bed flat			
2 bed flat		5%	10%
2 bed terrace		10%	15%
3 bed terrace	10%	25%	40%
3 bed semi	15%	35%	15%
3 bed detached	5%	5%	
4 bed detached	60%	20%	20%
5 bed detached	10%		

Table 3.1a Dwelling mixes for the market units – at different development densities

Table 3.1bDwelling mixes for the affordable housing – as %s of total Affordable units –
same for all densities

	Proportion of affordable dwellings
1 bed flat	22%
2 bed bungalow	3%
2 bed terrace	45%
3 bed terrace	25%
4 bed terrace	5%
Total	100%

Results for the notional 1 hectare tile

- 3.5 We tested at affordable housing policy percentages i.e. 35% in all value areas except Severnside, which was tested at 25% affordable housing. All testing was undertaken with a residual s106 requirement of £1,000 per dwelling, allowance for external works, and allowed for the provision of sprinklers - £879/flat and £3,075 per house.
- 3.6 To arrive at the maximum potential CIL we:
 - Identify the residual value of the scheme being tested;
 - Deduct the land value benchmark to identify the 'surplus' value available for CIL;
 - Divide the surplus by the area of the market dwellings (in £s per sq m)
- 3.7 Results for each value area are shown in chart 3.1 below, which assumes the standard urban sites land value benchmark of £650,000 per hectare (detailed results are shown in Annex 6).
- 3.8 Note that the figures presented are the *theoretical maximum CIL* that might be supported. In practice a buffer will need to be included, as required by the CIL guidance.

Chart 3-1: Maximum potential CIL for the 1 ha tile at 30 dph, 40 dph and 50 dph



3.9 Commentary:

- Residual values vary with the value area and density of development and hence there is considerable variation in the potential for CIL.
- Chepstow and the rural rest of Monmouthshire value area have the strongest viability with a CIL in excess of £300 per sq m potentially available for at least one development density.

- The potential for CIL is lower in the Monmouth and Abergavenny value area but even here, there is at least one development density in each value area that shows a potential CIL of over £200 per sq m.
- Severnside value area (which already has a lower affordable housing requirement at 25%) shows a reduced potential for CIL. At most, this is £170 per sq m with the 30 dph development mix.
- 3.10 The PDCS proposed CIL rates for non-strategic sites of £110/sq m in Abergavenny, Chepstow and Monmouth and the Rural Rest of Monmouthshire (with the exception of development proposing over 35% affordable housing or retirement housing). It also proposes a CIL rate of £60/sq m for non-strategic sites in Severnside settlements. On the basis of this updated 1ha tile testing, both these rates remain sound and there is arguably some scope to increase them, subject to an appropriate buffer and the evidence of infrastructure funding requirements. However it is important to consider the other case studies before coming to a final view on this issue.

4 **RESIDENTIAL VIABILITY TESTING – CASE STUDY SITES**

Introduction

- 4.1 The Council has identified 45 case studies, varying in size from 1 to 450 dwellings, which reflect typical sites likely to be brought forward in Monmouthshire over the plan period. The selection of sites draws on the policies set out in the LDP.
- 4.2 Understanding the role of different site typologies is useful in assessing the importance of the viability results. The following is an extract from the LDP which highlights for dwellings yet to be built or otherwise committed:
 - The significant contribution from new site allocations (about 73% of total dwellings).
 - That windfall sites will make a larger contribution in the main towns of Abergavenny, Chepstow and Monmouth than in the Severnside settlements but in neither are they to be the main source of future supply.
 - Windfall sites are relatively important in the rural rest of Monmouthshire, particularly small windfall sites of less than 10 dwellings (59% of total dwellings in Rural Secondary Settlements and other rural areas excluding those built or with planning permission at 1 April 2013).

Table 4-1 Extract from Monmouthshire County Council Local Development Plan

Policy S2 – Housing Provision

Provision will be made to meet a requirement for 4,500 residential units in the plan period 2011-2021. This need will be met by identifying opportunities for around 4,950 dwellings to enable a 10% flexibility allowance as follows:

-	-		-			
Settlements	a)	b)	c)	d)	e)	Total
	Committed	Completions	Large Site	Small	New Site	
	1/4/2013	2011 - 2013	Windfall	Site	Allocations	
				Windfall		
Abergavenny	97	19	65	75	310	566
Chepstow	220	29	30	46	350	675
Monmouth	197	86	11	46	485	825
MAIN TOWNS	514	134	106	167	1145	2066
Caldicot	67	119	0	24	0	210
Portskewett	8	19	0	12	285	324
Magor/Undy	53	61	0	22	495	631
Caerwent	54	79	0	19	0	152
Rogiet	8	15	25	5	0	53
Sudbrook	3	4	46	1	190	244
SEVERNSIDE	193	297	71	83	970	1614
SETTLEMENTS	195	257	/1	05	370	1014
Usk	5	11	0	17	20	53
Raglan	11	3	0	16	45	75
Penperlleni	8	1	45	3	65	122
Llanfoist	63	77	102	3	0	245
RURAL						
SECONDARY	87	92	147	39	130	495
SETTLEMENTS						
RURAL	218	73	14	277	200	782
TOTAL	1012	596	338	566	2445	4,957

4.3 We have divided the case studies into two groups – larger (allocated) strategic sites and small case studies and report on them separately below while Annexes 2 and 3 provide details of the assumptions used for the testing.

Larger strategic sites (Case Studies 1 to 7)

- 4.4 The larger strategic case studies mirror the strategic sites allocated in the LDP. They are:
 - i. SAH1 Deri Farm Abergavenny
 - ii. SAH2 Crick Road Portskewett
 - iii. SAH3 Fairfield Mabey Chepstow
 - iv. SAH4 Wonastow Road Monmouth
 - v. SAH5 Rockfield Farm Undy

- vi. SAH6 Vinegar Hill Undy
- vii. SAH7 Paper Mill Sudbrook
- 4.5 In modelling larger schemes, there are a number of additional factors that have to be taken into account (and are referred to in the Advice for Planning Practitioners):
 - The Advice for Planning Practitioners indicates that large scale schemes incur additional development costs that do not apply to smaller sites. We have already included a 15% uplift on build costs (identified by BCIS) for external works (local roads, pavements etc.). As discussed earlier this approximates to just over £12,000 per dwelling or in the order of £360,000 per hectare for a 30 dph scheme. We make a further allowance to cover items such as ground remodeling and bringing utilities to the site. We have made a standard allowance for these costs but recognise the figure used is an estimate and actual costs will vary from site to site. The additional costs are at £100,000 per net hectare. At a density of 30 dph this is about £3,300 per dwelling, which added to the £12,000 above takes the total cost per dwelling to well over £15,000.
 - In other studies we have undertaken with strategic sites of 1,000 dwellings or more, we use a higher cost but for strategic sites of this scale and location (in relation to existing services), we consider the figure of £100,000 to be adequate. Two of the strategic sites (at SAH3 Fairfield Mabey and the SAH7 Paper Mill Sudbrook) are brownfield sites. In these cases the £100,000 per hectare is for site clearance etc. rather than bringing in new services etc.
 - The developable area will sometimes be less than the gross area of the allocated site. The percentages used have been discussed with the Council and reflect site characteristics and how requirements for open space will be met. For Rockfield Farm and Vinegar Hill an allowance has been made on the advice of the Council for the land take for a Magor-Undy bypass.
 - Completion of the schemes will take a number of years and this is reflected in the modeling process. Residual values have been calculated using the discounted cash flow facility within the Three Dragons Toolkit, using an appropriate discount rate. Amongst other factors, this takes account of rates of sale and the timings of costs and revenues.
- 4.6 Each strategic site has a series of requirements set out in the LDP which are to be funded through site-specific s106 agreements (and not through CIL). Where an issue is required by policy we have included it within the viability appraisal, such as the undergrounding of power cables in Deri Farm. Some sites have costs associated with making the site suitable for development (e.g. decontamination of brownfield land) and where these might reasonably be judged to form part of any due diligence we have assumed that they will feature in any negotiations about purchasing the land and the price adjusted accordingly i.e. a cost to the landowner not a cost to the development or the community. For example this would include decontamination and site clearance costs for the brownfield strategic sites at Sudbrook Mill and Fairfield Mabey.

- 4.7 To obtain the best estimates for all these requirements we have consulted the Council who, in turn, wrote to all the scheme promoters following the development industry workshop in 2014 and more recently as part of this update in 2015. Where we have not been provided with up to date information, we have used information from the previous report that assessed the strategic sites (Affordable Housing/Strategic Viability Study 2011 update) and our own information sources. Costs include items such as transport, community facilities, moving power cables, specific greenspace requirements etc. It is not possible to itemise costs as some information has been provided on a confidential basis. In all cases, the costs shown are best estimates and will be subject to change when schemes are further advanced in design and planning terms. This is important when considering the use of a buffer in setting the CIL rate.
- 4.8 The Council has advised on changes to the costs borne by some strategic sites:
 - SAH1 Deri Farm requires undergrounding/moving the overhead power lines across the site. Costs for undertaking this have increased from the £4m estimated in 2014 to £5m in this work.
 - SAH3 Fairfield Mabey has been tested without and with the £1.7m cost of High Beech roundabout improvements, in addition to the other LDP requirements. These are *Scenario 1* and *Scenario 2* respectively. The Council has advised that it is *probable* that the roundabout improvements will not be required and therefore this is a sensitivity test rather than the anticipated outcome. The other site specific costs for Fairfield Mabey have increased to reflect the transfer of a cost item from CIL to s106 and increased cost estimates for other items.
 - SAH5 Rockfield Farm and the adjacent SAH6 Vinegar Hill continue to be tested with different Magor bypass scenarios in addition to the other LDP requirements:
 - Non-frontage distributor road c.£1.3m for Rockfield Farm and c.£1.5m for Vinegar Hill. This is Scenario 1 for both of these sites.
 - By-pass standard road c.£1.6m for Rock Field Farm and c.£1.9m for Vinegar Hill. This is *Scenario 2* for both of these sites.
 - Route safeguarded adjustment to gross to net only and no direct cost for road construction. This is *Scenario 3* for both of these sites.

The Council has advised that it is probable that a by-pass will not be required (as the M4 relief road consultation is now taking place) and so a non-frontage road is the most likely requirement (Scenario 1).

- There have been minor changes to the cost of the ecology infrastructure required for SAH7 Sudbrook Mill.
- 4.9 SAH4 Wonastow Road is now partly consented. However it is not clear how the infrastructure costs are split between the consented and unconsented sections of the site and so the whole site is tested, with the assumption that the overall site will continue to provide the 450 dwellings set out in the LDP.
- 4.10 The following table summarises the key information we have used for the larger case studies, all the other assumptions are as for the notional 1 hectare scheme.

Dwgs	gross ha	net ha	gross to net	dph	What mix?	market value area	% AH	BLV	delivery pa (starting 2015/16	Opening up costs	Strategic Sites specific costs
250	8.7	7.7	89%	32	30 dph	Abergavenny	35%	£250,000	20pa in yr 1, 40 pa after	£100,000/net ha	£5,250,000
285	9.95	7.7	77%	37	40 dph	Severnside	25%	£250,000	55pa	£100,000/net ha	£120,000
350	13.1	9.50	73%	37	40 dph	Chepstow	35%	£650,000	45pa in yr 1, 90 pa after	£100,000/net ha	Two scenarios £5.55m/ £7.24m
450	19.61	16.46	84%	31	30 dph	Monmouth	35%	£250,000	62pa in yr 1, 100 pa after	£100,000/net ha	£420,000
270	9	8.20	91%	33	30 dph	Severnside	25%	£250,000	55pa	£100,000/net ha	Three scenarios £1.7m/£1.97m /£0.4m
225	7.81	7.81	100%	29	30 dph	Severnside	25%	£250,000	50pa	£100,000/net ha	Three scenarios £2.0m/£2.32m /£0.45m
190	6.6	6.6	100%	29	30 dph	Severnside	25%	£650,000	50pa	£100,000/net ha	£34,200
	250 285 350 450 270 225	ha 250 8.7 285 9.95 350 13.1 450 19.61 270 9 225 7.81	haha2508.72508.72859.957.735013.19.5045019.6116.4627098.202257.817.81	hahato net2508.77.789%2859.957.777%35013.19.5073%45019.6116.4684%27098.2091%2257.817.81100%	hahato net2508.77.789%322859.957.777%3735013.19.5073%3745019.6116.4684%3127098.2091%332257.817.81100%29	b ha ha to net mix? 250 8.7 7.7 89% 32 30 dph 285 9.95 7.7 77% 37 40 dph 350 13.1 9.50 73% 37 40 dph 450 19.61 16.46 84% 31 30 dph 270 9 8.20 91% 33 30 dph 225 7.81 7.81 100% 29 30 dph	ha ha to net mix? area 250 8.7 7.7 89% 32 30 dph Abergavenny 285 9.95 7.7 77% 37 40 dph Severnside 350 13.1 9.50 73% 37 40 dph Chepstow 450 19.61 16.46 84% 31 30 dph Monmouth 270 9 8.20 91% 33 30 dph Severnside 225 7.81 7.81 100% 29 30 dph Severnside	ha ha to net mix? area AH 250 8.7 7.7 89% 32 30 dph Abergavenny 35% 285 9.95 7.7 77% 37 40 dph Severnside 25% 350 13.1 9.50 73% 37 40 dph Chepstow 35% 450 19.61 16.46 84% 31 30 dph Monmouth 35% 270 9 8.20 91% 33 30 dph Severnside 25% 225 7.81 7.81 100% 29 30 dph Severnside 25%	na ha to net nix? area AH 250 8.7 7.7 89% 32 30 dph Abergavenny 35% £250,000 285 9.95 7.7 77% 37 40 dph Severnside 25% £250,000 350 13.1 9.50 73% 37 40 dph Chepstow 35% £650,000 450 19.61 16.46 84% 31 30 dph Monmouth 35% £250,000 270 9 8.20 91% 33 30 dph Severnside 25% £250,000 225 7.81 7.81 100% 29 30 dph Severnside 25% £250,000	D D D TO net T mix? area AH pa (starting 2015/16) 250 8.7 7.7 89% 32 30 dph Abergavenny 35% £250,000 20pa in yr 1, 40 pa after 285 9.95 7.7 77% 37 40 dph Severnside 25% £250,000 55pa 350 13.1 9.50 73% 37 40 dph Severnside 25% £250,000 55pa 350 13.1 9.50 73% 37 40 dph Chepstow 35% £650,000 45pa in yr 1, 90 pa after 450 19.61 16.46 84% 31 30 dph Monmouth 35% £250,000 62pa in yr 1, 100 pa after 270 9 8.20 91% 33 30 dph Severnside 25% £250,000 55pa 225 7.81 7.81 100% 29 30 dph Severnside 25% £250,000 50pa <td>ha ha to net . mix? area AH pa (starting 2015/16 costs 250 8.7 7.7 89% 32 30 dph Abergavenny 35% £250,000 20pa in yr 1, 40 pa after £100,000/net ha 285 9.95 7.7 77% 37 40 dph Severnside 25% £250,000 55pa £100,000/net ha 350 13.1 9.50 7.3% 37 40 dph Chepstow 35% £650,000 \$5pa in yr 1, 90 pa after £100,000/net ha 450 19.61 16.46 84% 31 30 dph Monmouth 35% £250,000 62pa in yr 1, 100 pa after £100,000/net ha 270 9 8.20 91% 33 30 dph Severnside 25% £250,000 55pa £100,000/net ha 225 7.81 7.81 100% 29 30 dph Severnside 25% £250,000 50pa £100,000/net ha 190 6.6 6.6</td>	ha ha to net . mix? area AH pa (starting 2015/16 costs 250 8.7 7.7 89% 32 30 dph Abergavenny 35% £250,000 20pa in yr 1, 40 pa after £100,000/net ha 285 9.95 7.7 77% 37 40 dph Severnside 25% £250,000 55pa £100,000/net ha 350 13.1 9.50 7.3% 37 40 dph Chepstow 35% £650,000 \$5pa in yr 1, 90 pa after £100,000/net ha 450 19.61 16.46 84% 31 30 dph Monmouth 35% £250,000 62pa in yr 1, 100 pa after £100,000/net ha 270 9 8.20 91% 33 30 dph Severnside 25% £250,000 55pa £100,000/net ha 225 7.81 7.81 100% 29 30 dph Severnside 25% £250,000 50pa £100,000/net ha 190 6.6 6.6

Table 4 – 2 Large Strategic Case Studies Characteristics

- 4.11 The testing results for the large strategic case studies are summarised below. The results show the maximum potential CIL with the upper and lower benchmark land values for strategic greenfield land, while the brownfield sites have a single standard benchmark land value. In all cases the modelling has taken into account a residual s106 allowance of £1,000 per dwelling and an allowance for sprinklers of £879 per flat and £3,075 per house.
- 4.12 Again we model sites in Severnside with a lower affordable housing requirement than elsewhere (25% compared to 35%).
- 4.13 To calculate the maximum potential CIL, we take the residual value per gross hectare, deduct the upper or lower benchmark value and then divide by the market floor area per gross hectare of the scheme. The upper benchmark value will generate a lower potential CIL rate than the lower benchmark value. Where a scheme is located within an urban area, a benchmark of £650,000 per hectare is applied, whilst large greenfield sites are measured against an upper benchmark of £300,000 and a lower benchmark of £250,000 per gross hectare. Again, it is important to note that the figures presented are the *theoretical maximum CIL* that might be supported.

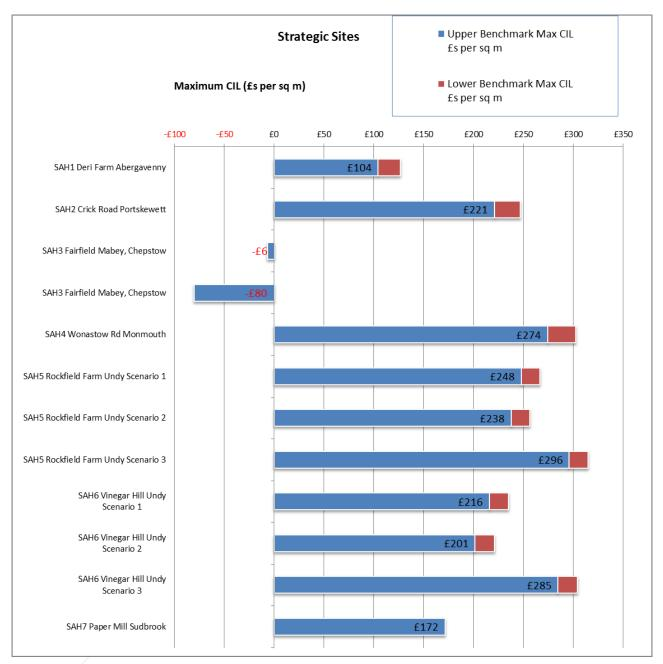


Figure 4-1 Large Strategic Case Studies – Maximum Potential CIL

- 4.14 All the strategic sites except SAH3 Fairfield Mabey produce a residual value above the benchmark land value and therefore there is potential to charge a CIL but there are significant differences between the economic viability of the sites:
 - i. SAH4 Wonastow Road generates the highest potential CIL of £274/sq m against the higher greenfield land benchmark.

- SAH2 Crick Road, SAH5 Rockfield Farm (scenario 1 non-frontage road) and SAH6 Vinegar Hill (scenario 1 non-frontage road) all have a potential maximum CIL of between £216-£248/sq m against the higher land value.
- iii. SAH3 Fairfield Mabey Chepstow is measured against the urban benchmark of £650,000 per gross hectare (because it has a previous use as an industrial site). The testing includes significant additional costs and as a result the site is marginally viable and unable to support a CIL. If the development also has to fund High Beech Roundabout improvements then the residual value will fall significantly below the benchmark.
- iv. SAH7 Sudbrook Paper Mill is also measured against the urban benchmark of £650,000 per gross hectare (again because it has a previous use as an industrial site) and generates a maximum potential CIL of £172 / sq m. When Sudbrook Mill was tested in 2014 the viability was not strong enough to support a CIL, even though relatively little site specific infrastructure was required as part of policy SAH7²¹ and the site provides less affordable housing than the other strategic sites. However, the values are now estimated to have risen in Severnside and this has strengthened the viability to the extent that it is able to support a CIL.
- v. SAH1 Deri Farm is able to support a potential maximum CIL of £104/sq m against the higher land value.
- 4.15 The PDCS proposed CIL rates for strategic sites of £60/sq m except for Sudbrook Mill, which was proposed to have a CIL of £0. On the basis of this updated strategic site testing, the rates will require some amendment:
 - Significant additional costs have been identified for Fairfield Mabey and as a result this site will no longer be able to support a CIL. Some of the additional costs result from infrastructure being paid for by s106 rather than CIL, as agreed with Monmouthshire County Council.
 - The general cost and value changes for Sudbrook Mill has meant that the site can now support a CIL, with a theoretical maximum comparable to other strategic sites.
 - The £60/sq m rate proposed in the PDCS remains achievable for the other strategic sites and there is some scope to increase it, subject to an appropriate buffer and the evidence of infrastructure funding requirements. However, it should be noted that the viability at Deri Farm is less strong in relative terms (as a result of the additional undergrounding costs) and for this site the scope for increases is limited.

Small Case Study Sites (Case Studies 8 - 85)

4.16 The smaller case studies are hypothetical schemes representative of future development in Monmouthshire (away from the strategic sites). They are based on information about sites allocated in the LDP but should also be representative of windfall developments. The small

²¹ Only ecological mitigation totalling £34,700 for the whole site.

case studies vary in size from 1 to 35 dwellings. The choice of small case studies reflects a number of factors:

- Build costs vary between single dwelling developments and developments of two/three dwellings. Build costs also vary between developments of two/three dwellings and four of more dwellings²².
- Values differ between 1-3 dwelling developments and 4 or more dwellings²³.
- Policy S4 requires that on developments of 5 or more dwellings where 35%/25% affordable housing is required, the number of units is rounded, with ½ unit rounding up. In practice this means that the affordable housing requirement will vary around the 35%/25% headline rates. The effect is most pronounced for the smaller sites (below 25 dwellings). Above 30 dwellings the effect is de minimis and has been ignored for 35 dwelling case study testing.

Case Studies 8-76

- 4.17 The first group of small case studies are of developments that will provide the 'normal' policy level of affordable housing i.e. 25% in Severnside and 35% elsewhere. These case studies range from single dwellings to 35 dwellings in the market towns and Severnside. Different development sizes are tested in Severnside and in the market towns to ensure that the testing takes account of the instances where the requirement is above the headline rate because of rounding up of affordable units.
- 4.18 For these small case studies, we assume that development occurs within one year and we follow a similar approach to that used for the other testing, with the benchmark land value deducted from the residual value to estimate the additional value available for a CIL charge.
- 4.19 Tables 4-3 and 4-4 below set out the key characteristics of the small case studies, all other assumptions are as for the notional 1 ha scheme including an assumption that all dwellings have to meet a residual \$106 payment of £1,000 per dwelling and there is an additional cost to provide sprinklers.
- 4.20 The 1, 2 and 3 dwelling case studies are tested using higher build costs, as referred to above and discussed in section 2. The impact of these higher build costs are particularly evident for the single dwelling developments²⁴. These smaller sites are also tested with 10% higher values, reflecting the likely premium over estate housing. The single dwelling case study is also tested at 20% premium as a sensitivity test.
- 4.21 Tables 4-3 and 4-4 also note the unrounded affordable dwellings required by the headline policy and the rounded figures used for the testing.

²² See section 2 for the details of build costs used

²³ See section 2 for details of the dwelling values used

²⁴ Although this does not preclude the possibility that single development may come forward at costs similar to the 2 and 3 dwelling developments.

Dwgs	Gross ha	Policy target AH dwgs	Rounded AH dwgs used for testing	Actual AH %	Dwelling Mix
35	1.17	8.75	8.75	25.00%	30 dph blended mix of terrace/semi/detached
34	1.14	8.50	9.00	26.47%	30 dph blended mix of terrace/semi/detached
30	1.03	7.50	8.00	26.67%	30 dph blended mix of terrace/semi/detached
26	0.87	6.50	7.00	26.92%	30 dph blended mix of terrace/semi/detached
23	0.77	5.75	6.00	26.09%	30 dph blended mix of terrace/semi/detached
22	0.74	5.50	6.00	27.27%	30 dph blended mix of terrace/semi/detached
19	0.64	4.75	5.00	26.32%	30 dph blended mix of terrace/semi/detached
18	0.60	4.50	5.00	27.78%	30 dph blended mix of terrace/semi/detached
15	0.50	3.75	4.00	26.67%	30 dph blended mix of terrace/semi/detached
14	0.47	3.50	4.00	28.57%	30 dph blended mix of terrace/semi/detached
11	0.37	2.75	3.00	27.27%	30 dph blended mix of terrace/semi/detached
10	0.33	2.50	3.00	30.00%	30 dph blended mix of terrace/semi/detached
7	0.23	1.75	2.00	28.57%	30 dph blended mix of terrace/semi/detached
6	0.20	1.50	2.00	33.33%	30 dph blended mix of terrace/semi/detached
4	0.13	1.00	1.00	25.00%	30 dph blended mix of terrace/semi/detached
3	0.10	0.75	0.75	25.00%	30 dph blended mix of terrace/semi/detached
2	0.07	0.50	0.50	25.00%	Two 4 bed detached houses
1	0.03	0.25	0.25	25.00%	One 4 bed detached house

 Table 4-3
 Severnside Small Case Study Characteristics

Table 4-4 Market Towns Small Case Study Characteristics

Dwgs	Gross ha	Policy target AH dwgs	Rounded AH dwgs used for testing	АН %	Dwelling Mix
35	1.17	12.25	12.25	35.00%	30 dph blended mix of terrace/semi/detached
33	1.10	11.55	12.00	36.36%	30 dph blended mix of terrace/semi/detached
30	1.00	10.50	11.00	36.67%	30 dph blended mix of terrace/semi/detached
25	0.84	8.75	9.00	36.00%	30 dph blended mix of terrace/semi/detached
22	0.74	7.70	8.00	36.36%	30 dph blended mix of terrace/semi/detached
19	0.64	6.65	7.00	36.84%	30 dph blended mix of terrace/semi/detached

Dwgs	Gross ha	Policy target AH dwgs	Rounded AH dwgs used for testing	АН %	Dwelling Mix
16	0.54	5.60	6.00	37.50%	30 dph blended mix of terrace/semi/detached
13	0.44	4.55	5.00	38.46%	30 dph blended mix of terrace/semi/detached
11	0.37	3.85	4.00	36.36%	30 dph blended mix of terrace/semi/detached
10	0.33	3.50	4.00	40.00%	30 dph blended mix of terrace/semi/detached
8	0.26	2.80	3.00	37.50%	30 dph blended mix of terrace/semi/detached
5	0.17	1.75	2.00	40.00%	30 dph blended mix of terrace/semi/detached
4	0.13	1.40	1.40	35.00%	30 dph blended mix of terrace/semi/detached
3	0.10	1.05	1.05	35.00%	30 dph blended mix of terrace/semi/detached
2	0.07	0.70	0.70	35.00%	Two 4 bed detached houses
1	0.03	0.35	0.35	35.00%	One 4 bed detached house

4.22 The results of the viability testing for the small case studies are set out in the following charts.

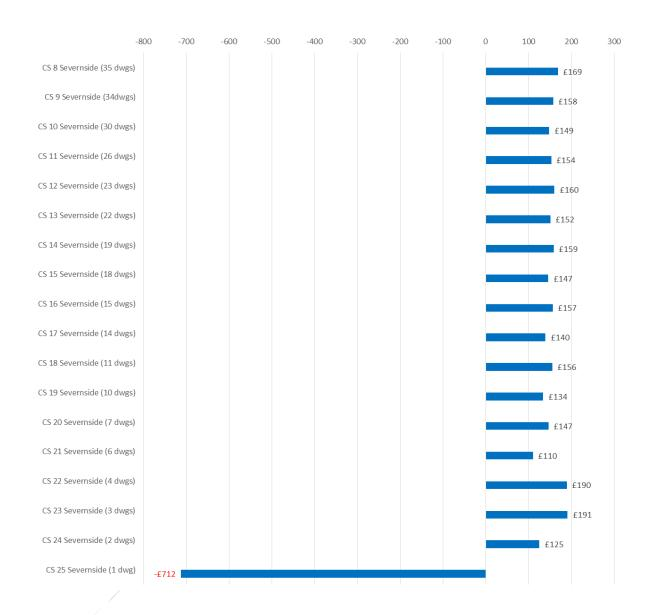
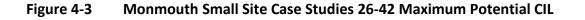
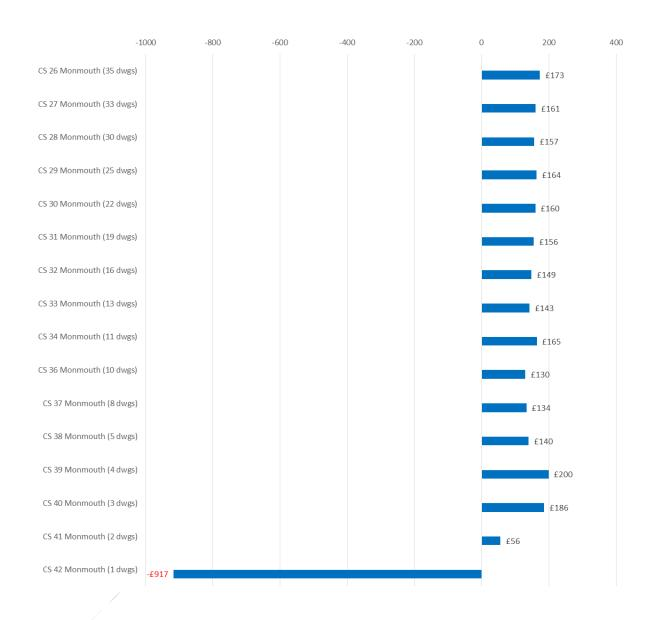
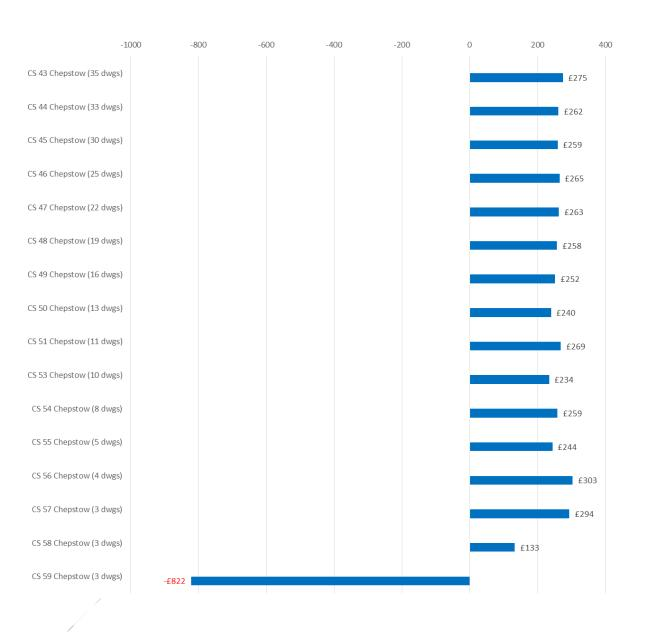


Figure 4-2 Severnside Small Site Case Studies 8 - 25 Maximum Potential CIL

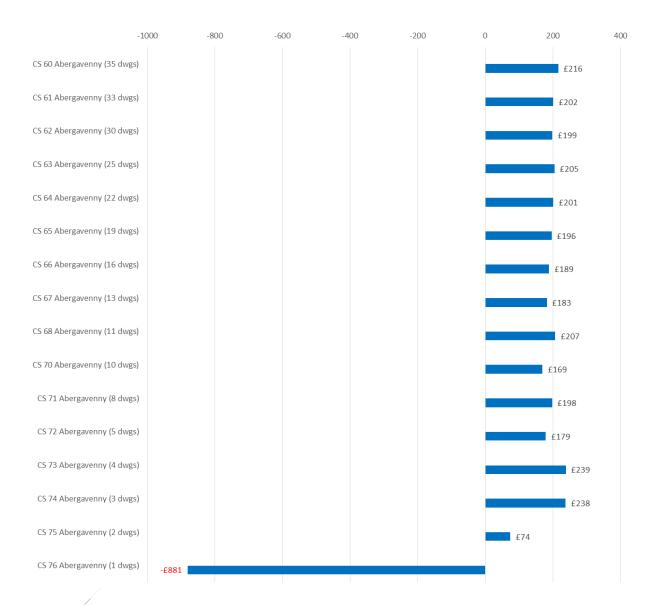












- 4.23 Most of the case studies 8 to 76 all generate residual values over the land value benchmark and therefore can potentially make some level of CIL payment. The main issue with these smaller case studies is the single dwelling sites, where despite the value premium, the considerably higher build costs result in much poorer viability.
- 4.24 The two dwelling case studies comprise two 4-bed houses and these are viable, although at a lower maximum potential CIL. Along with the poor viability for the single dwelling sites, the relatively weak viability for the two dwelling sites is the main difference between the various case studies and is apparent across the different value areas tested. The three dwelling case studies (which use the standard 30 dph mix of house types) are more viable, and demonstrate similar viability to the rest of the case studies. This suggests that while a pair of four bed

detached houses on a site is very plausible, other dwelling mixes may provide better viability where the site is suitable²⁵.

- 4.25 There is relatively little difference between the viability of the larger of these small case studies within each value zone. The differences between value zones reflect the lower values in Severnside and the higher values in Chepstow, with Abergavenny and Monmouth falling between them. Note that the extent of the difference in value zones between Severnside and the market towns is masked by the lower proportions of affordable housing built into the Severnside modelling.
- 4.26 The single dwelling schemes have also been modelled with a 20% premium in values as a sensitivity test as single dwellings may attract considerably higher values than estate housing in some circumstances. While this strengthened the viability, it still failed to compensate for the higher build costs²⁶. Therefore, even with this premium single dwelling developments are unable to support a CIL.
- 4.27 The conclusions about the CIL that might be supported by these types of site are:
 - Single dwelling sites have little ability to pay CIL
 - Other small sites of two or three dwellings can support a CIL payment. The detail of the dwelling mix will have an impact on viability and the two dwelling sites modelled have a poorer viability than the three dwelling sites. The two dwelling sites can support a theoretical maximum CIL of between £56/sq m and £115/sq m; and the three dwelling case studies can support a theoretical maximum CIL of between £186/sq m to £294/sq m.
 - Four to 35 dwelling sites may be able to support a theoretical maximum CIL of between £110/sq m and £303/sq m, depending on the value area.
- 4.28 The PCDS proposed a CIL of £60/sq m for non-strategic sites in Severnside and £110/sq m for non-strategic sites elsewhere (except for developments providing more than 35% affordable housing). The findings from these small sites case studies suggests that this needs to change, with single dwelling sites not able to pay CIL and some two dwelling developments only able to support a lower CIL. Apart from that, the other proposed charges of £60/sq m for non-strategic sites in Severnside and £110/sq m for non-strategic sites elsewhere can be supported and if necessary, increased. However, this would result in some two dwelling sites being unviable if they were included in these CIL charges.

Case Studies 77-85

4.29 The adopted LDP includes a policy which allows some residential development in villages but only when this achieves a high proportion of affordable housing. The relevant extract from the LDP is shown below.

²⁵ Sensitivity testing with alternative dwelling mixes for the 2 dwelling case studies added 13% to the residual value in Severnside and 42% to the residual value in Abergavenny.

²⁶ The additional values sensitivity tests added c.£200/sq m on the residual values.

Figure 4-3 Extract from Monmouthshire County Council Local Development Plan – Policy S4

	Main Villages identified in Policy S1: Development sites with a capacity for 3 or more dwellings will make provision for at least 60% of the total number of dwellings on the site to be affordable.
	Minor Villages identified in Policy S1 where there is compliance
with F	Policy H3:
0	Development sites with a capacity for 4 dwellings will make provision for 3 dwellings to be affordable.

• Development sites with a capacity for 3 dwellings will make provision for 2 dwellings to be affordable.

- 4.30 We have tested this policy but only in the rural rest of Monmouthshire value area. There is no specific land value benchmark that can be easily identified for these sites as they are not available for other forms of development. However, it is highly unlikely that they would be brought forward if the residual value did not at least exceed agricultural land value.
- 4.31 The following table sets out the characteristics of the sites, which includes one larger scheme at 15 dwellings and different schemes of 1, 2, 3 or 4 dwellings. All assumptions are as for the 1 ha tile. However, we have considered the composition of the small case studies in more detail and have taken advice from the Council on the make-up of the 15 dwelling scheme. Case studies 78-82 relate to the *Main Villages* and case studies 83 to 86 relate to the *Minor Villages*.

-						
Case Study	Scheme	MVA	Gross ha	Development Period	Market %	АН %
Study	Scheme	IVIVA	11a	Fellou	70	AII /0
77	Main villages (4 dwgs)	Rural	0.13	1 year	40%	60%
78	Main villages (3 dwgs)	Rural	0.10	1 year	40%	60%
79	Main villages (2 dwgs)	Rural	0.07	1 year	40%	60%
80	/Main villages (1 dwgs)	Rural	0.03	1 year	40%	60%
81	Main Villages (15dwgs)	Rural	0.50	1 year	40%	60%
82	Minor Village (4 dwgs)	Rural	0.13	1 year	25%	75%
83	Minor Village (3 dwgs)	Rural	0.10	1 year	33%	67%

Table 4-4Details of Case Studies 77 to 85

Case Study	Scheme	MVA	Gross ha	Development Period	Market %	AH %
84	Minor Village Small (2 dwgs)	Rural	0.07	1 year	33%	67%
85	Minor Village Small (1 dwg)	Rural	0.03	1 year	33%	67%

- 4.32 The residual values generated by the schemes are set out in Table 4.5 below. This demonstrates that the *Main Village* three and four dwelling case studies and 15 dwelling schemes generate a value well in excess of agricultural land values at 60% affordable housing (although less than the standard urban benchmark), while the *Main Village* two and single dwelling schemes are not viable. Again, the higher build costs (especially for the single dwelling scheme) and the impact of the dwelling mix are the main reasons for the poorer viability for the single and two dwelling schemes compared to the larger exception sites.
- 4.33 At higher proportions of affordable housing in *Minor villages* viability is weaker although the three and four dwelling schemes are stronger than the single and two dwelling schemes. The relative lack of viability means that most of these schemes are only likely to proceed if values are higher or costs lower than those modelled here.
- 4.34 Delivery of the Local Development Plan is not dependent on these affordable-led schemes and the Council acknowledges that they will only proceed where the specific format of a scheme and local circumstances generate sufficient value above the costs of development. It is clear that overall the emphasis for these sites is providing affordable housing and there is no opportunity to charge CIL on these exception sites.

Case			АН	Residual	Residual Value/gross	Residual
Study	Scheme	MVA	%	Value	ha	Value/plot
77	Main villages (4 dwgs)	Rural	60%	£72,000	£553,846	£18,000
78	Main villages (3 dwgs)	Rural	60%	£46,000	£460,000	£15,333
79	Main villages (2 dwgs)	Rural	60%	-£12,000	-£179,104	-£6,000
80	Main villages (1 dwgs)	Rural	60%	-£89,000	-£2,696,970	-£89,000
81	Main Villages (15dwgs)	Rural	60%	£263,000	£526,000	£17,533
82	Minor Village (4 dwgs)	Rural	75%	-£5,000	-£38,462	-£1,250
83	Minor Village (3 dwgs)	Rural	67%	£17,000	£170,000	£5,667
84	Minor Village (2 dwgs)	Rural	67%	-£41,000	-£611,940	-£20,500
85	Minor Village (1 dwg)	Rural	67%	-£105,000	-£3,181,818	-£105,000

Table 4-5	Residual Value for Case Studies 77 to 85 – Exception Sites
-----------	--

Case studies 86-90 Retirement Housing

4.35 The testing has also included a retirement housing scheme of 50 units on a 0.5ha plot, located in each of the value areas at the relevant affordable housing percentage. The retirement schemes were not viable in any of the value zones at policy compliant affordable housing. It remains possible that retirement schemes will come forward, perhaps on the basis of negotiated affordable housing. However, it would be prudent to exempt all retirement housing from CIL.

Other Housing

- 4.36 Care homes are considered under the separate non-residential viability testing.
- 4.37 The Council has advised that there is no market for student accommodation in Monmouthshire and therefore there is no purpose in testing its viability nor any evidence on which to base any testing.

Summary

4.38 The CIL rates in the PCDS will need to be amended to take account of the updated costs and values tested for the current study. This includes changes to the specific costs associated with

the strategic sites as well as the general costs and values. The higher build costs associated with smaller sites sites has had an impact on the CIL that may be raised from this scale of development although, build costs for schemes of 2 or 3 dwellings are less than for single dwelling developments.

- 4.39 The potential CIL from the strategic sites varies, with the cost of site-specific infrastructure having more of an impact than location. Apart from the Wonastow Road site which is potentially able to support a CIL of over £274/sq m, the majority of the rest of the strategic sites are able to support a theoretical maximum CIL of between £170/sq m to £238/sq m. The clear exception to this is SAH3 Fairfield Mabey which is marginal and unable to support any CIL, and also SAH1 Deri Farm which has to bear relatively high infrastructure costs and can only support a theoretical maximum CIL of £104/sq m.
- 4.40 Small sites in the market towns and Severnside show relatively strong viability, with theoretical maximum CIL rates of £110/sq m to £303/sq m except for the smallest sites.
 - The two dwelling schemes modelled are less viable than developments with three or more dwellings.
 - Single dwellings are modelled using particularly high build costs in line with BCIS. These are not viable at this level of cost, even with premium values. They are not able to support any CIL.
- 4.41 All the above rates are theoretical maximum rates and should take into account the need to introduce a viability buffer.
- 4.42 Village schemes required to provide a high percentage of affordable housing are very varied in the residual values they generate. It is unlikely that they can make any CIL payments and remain viable.
- 4.43 Retirement housing is unable to support a CIL.

5 RESIDENTIAL VIABILITY CONCLUSIONS

Introduction

- 5.1 This viability study has been undertaken to update the viability findings in order to consider whether the CIL rates proposed in the PDCS remain sound or need to be changed.
- 5.2 The process for developing potential CIL rates is a set of structured qualitative judgements which takes account of the type of development being tested and the role of this development in delivering the adopted Local Development Plan.
- 5.3 Comparing the results from the current viability study with those of a year ago, the strengthening market and payment for affordable housing based on ACGs has had a bigger impact on the residual values calculated than the changes in build costs and use of DQR for the affordable housing over the same period. For some of the strategic sites, the changes in the site specific infrastructure required have also changed the viability. The variations in the viability demonstrate the impact of changes in the testing assumptions, and it would be prudent to take a conservative view about the potential changes to CIL.
- 5.4 However the difference in values in different parts of Monmouthshire remains, with values in Severnside remaining lower than other parts of the area. Set against this in terms of setting a CIL rate is the lower affordable housing proportion required in Severnside.
- 5.5 The testing using the 1ha tiles and the smaller case studies shows that the PDCS proposed £60/sq m for non-strategic development in Severnside and £110/sq m for non-strategic development in the main towns and rural Monmouthshire remains broadly sound, with the proviso that single dwelling development's could be set at £0 CIL as a precaution against the higher build costs. Some two dwelling schemes are below this level, and it may be necessary to set a lower or £0 CIL for these. However other schemes are able to support a significantly higher CIL charge. As discussed in section 4, the village affordable-led schemes and the retirement housing schemes are not able to support a CIL.
- 5.6 For the strategic sites, Sudbrook Mill is now able to support a CIL while Fairfield Mabey is no longer able to support CIL. Apart from Fairfield Mabey, all of the strategic sites can support the £60/sq m in the PCDS and apart from Deri Farm and Fairfield Mabey, most of the strategic sites could afford considerably more. Taking this into account, the revised CIL rates in Table 5-1 are proposed.
- 5.7 These rates take account of a 30% buffer applied to the theoretical maximum CIL rates discussed earlier, as well as reflecting the CIL guidance preference for simplicity. This also preserves a substantial buffer for the majority of strategic sites, which will help to ensure delivery is less susceptible to future adverse cost or value changes.
- 5.8 Non-strategic development in Monmouth is able to meet the proposed £120/sq m rate although the buffer is considerably less than 30% in some cases. Therefore the £100/sq m rate is proposed in order to maintain a suitable buffer in this location.
- 5.9 The proposed rate of £120/sq m for non-strategic development (£80/sq m in Severnside) may render some two dwelling sites unviable, although it is likely that different dwelling mixes will

improve viability for some development. However on a precautionary basis a zero rate is recommended for two dwelling developments.

Development	Recommended CIL rates
SAH1 Deri Farm, Abergavenny	£60
SAH2 Crick Road, Portskewett	£80
SAH3 Fairfield Mabey, Chepstow	£0
SAH4 Wonastow Road, Monmouth	£80
SAH5 Rockfield Farm, Undy	£80
SAH6 Vinegar Hill, Undy	£80
SAH7 Sudbrook Paper Mill	£80
Sites of less than 3 dwellings anywhere in	£0
Monmouthshire	
Non-strategic development of 3 or more	£80
dwellings in Severnside	
Non-strategic development of 3 or more	£100
dwellings in Monmouth	
Other non-strategic development of 3 or more	£120
dwellings elsewhere in Monmouthshire	
Main and minor village affordable housing-led	£0
schemes	/
Retirement housing	£0

Table 5-1 Recommended CIL Rates

- 5.10 On a 'typical' 85 sq m market 3 bed semi the proposed charges would be £6,800 where the £80/sq m rate applies and £10,200 where the £120/sq m rate applies. The equivalents will be £10,400 and £15,600 respectively for a 130 sq m four bed detached house. This would be in addition to the typical £1,000/dwelling residual s106 and any of the obligations affecting development on the strategic sites. This compares to the current typical s106 payments of £6,000-£7,000 per dwelling, indicating much of the development in Monmouthshire will be paying more under CIL than s106, particularly non-strategic development in higher value areas. Sites of less than 3 dwellings will be unaffected by CIL. CIL will remain a small part of the development costs and value e.g. Case study 70 with 10 dwellings in Abergavenny will have a CIL of £120/sq m totalling approximately £85,320 which is 5.2% of total scheme development cost (excluding land purchase) and 4.3% of gross development value.
- 5.11 It is likely that most of the single dwelling developments will be classified as custom or selfbuild, which are exempt from CIL. As a result having a £0 CIL rate for single dwellings will probably not make much difference to the CIL revenue available to pay for infrastructure.

This page is intentionally left blank



Monmouthshire County Council Community Infrastructure Levy Viability Assessment

Addendum – Update of Non-Residential Viability Assessment

On behalf of Monmouthshire County Council

Project Ref: 29225 | Rev: AA | Date: September 2015



Office Address: 10 Queen Square, Bristol, BS1 4NT T: +44 (0)117 928 1560 E: bristol@peterbrett.com Page 239



Document Control Sheet

Project Name:	Monmouthshire County Council
Project Ref:	Community Infrastructure Levy
Report Title:	Further viability advice
Doc Ref:	Addendum Report
Date:	September 2015

	Name	Position	Signature	Date
Prepared by:	Tom Marshall	Graduate	ТМ	September 2015
Reviewed by:	Mark Felgate	Associate	MF	September 2015
Approved by:	John Baker	Partner	JB	September 2015
For and on behalf of Peter Brett Associates LLP				

Revision	Date	Description	Prepared	Reviewed	Approved
01	September 2015	Final Report	TM	MF	JB

Peter Brett Associates LLP disclaims any responsibility to the Client and others in respect of any matters outside the scope of this report. This report has been prepared with reasonable skill, care and diligence within the terms of the Contract with the Client and generally in accordance with the appropriate ACE Agreement and taking account of the manpower, resources, investigations and testing devoted to it by agreement with the Client. This report is confidential to the Client and Peter Brett Associates LLP accepts no responsibility of whatsoever nature to third parties to whom this report or any part thereof is made known. Any such party relies upon the report at their own risk.

© Peter Brett Associates LLP 2015



Contents

1	Introdu	iction	1
	1.1	Introduction and requirement for further testing	1
2	Non-Re	esidential Assumptions	2
	2.1	Typologies	2
	2.2	Build Costs	2
	2.3	Sales values and Yields	3
	2.4	Land Values	
	2.5	Other assumptions used	4
3	Result	s of Non-Residential Assessment	6
	3.1	Introduction	
4	Recom	mendations	
	4.1	Scope for CIL	8
	4.2	Sensitivity testing	9
	4.3	Results of sensitivity testing	9

Tables

Table 2.1: Typologies, Gross Internal area (GIA) and Site area (hectares)	2
Table 2.2: Build Costs (per square metre)	
Table 2.3: Rental values (per square metre per annum) and yields used	
Table 2.4: Land Values (per net hectare)	4
Table 2.5: Other assumptions used	
Table 3.1: Non Residential viability results – B-class uses	6
Table 3.2: Non Residential viability results – Retail uses	6
Table 3.3: Non Residential viability results – A3 uses	7
Table 3.4: Non Residential viability results – Hotel	7
Table 3.5: Non Residential viability results – Care homes	7
Table 4.1: Sensitivity testing: 1 year1	0
Table 4.2: Sensitivity testing: 2 year 1	1

Appendices

Appendix A Evidence of rents and yields used



1 Introduction

1.1 Introduction and requirement for further testing

- 1.1.1 In May 2014, Three Dragons and Peter Brett Associates were jointly commissioned to undertake an Economic Viability Assessment of development within Monmouthshire County Council to provide the Council with evidence to assist in drawing up a Community Infrastructure Levy (CIL).
- 1.1.2 Residential developments were analysed by Three Dragons whilst the Non Residential uses were analysed by Peter Brett Associates. The results of which were set out in the document titled **Monmouthshire County Council Community Infrastructure Levy Viability Assessment**.
- 1.1.3 In order to provide information regarding these decisions it is important, and set out in planning guidance, that relevant, up-to-date costs and values are used as part of the testing.
- 1.1.4 The purpose of this addendum report is to update the cost and value assumptions as set out in the original report (**Monmouthshire County Council – Community Infrastructure Levy Viability Assessment**) for non-residential uses. It is intended that this addendum is read in conjunction with the original report as the same approach to testing has been undertaken and many of the assumptions used in testing are also the same. Where a different approach is taken it will be highlighted in following chapters.
- 1.1.5 The remainder of the document is separated into 4 sections:
 - Non-Residential Assumptions
 - Results of Non-Residential assessments
 - Recommendations
 - Appendices



2 Non-Residential Assumptions

2.1 Typologies

2.1.1 PBA re-consulted with Monmouthshire County Council in order to determine whether there was a requirement to test any further development types. It was decided that the typologies tested in the original study remained representative of the type of development expected. However, as a result of previous consultation, it was also requested that the viability assessment included two extra typologies. The new typologies test A3 units (restaurants, café's etc), one located in a town centre and the other in an out of town locations, and are numbered 12 and 13 respectively in table 2.1 below. To be clear about the retail typologies, a definition is included within Appendix B. In terms of setting any CIL rates it is recommended that the Charging Authority include definitions within the schedule to make clear as to how any charges will be applied. Table 2.1 also identifies the gross internal area (in square metres) of each typology and overall site area (in hectares) for each of the developments, which are unchanged since the previous report.

Туре	GIA sq.m	Site Area
1: Town Centre Office	500	0.04
2: Business Park	2,000	0.29
3: Industrial	1,000	0.20
4: Warehouse	2,000	0.40
5: Local Store - Out of centre (Convenience)	200	0.02
6: Supermarket (Convenience)	1,200	0.24
7: Out of centre Retail Warehouse (Comparison)	1,000	0.20
8: Town Centre Retail (Comparison)	200	0.02
9: Hotel	800	0.10
10: Carehomes	2,600	0.33
11: Town Centre Retail (Convenience)	250	0.03
12: Restaurant and Café uses (A3) In Centre	500	0.05
13: Restaurant and Café uses (A3) Out of Centre	500	0.05

Table 2.1: Typologies, Gross Internal area (GIA) and Site area (hectares)

2.2 Build Costs

2.2.1 It is well documented that non-residential build costs have gone up over recent years, including since the last report in May 2014. Whilst there is a suggestion that these costs may fall again, the guidance requires the use of current costs and values. In addition to the costs in the Table 2.2, we also apply an increase of 10% to allow for externals.



Table 2.2: Build Costs (per square metre)

Туре	Build cost (per sq.m)
1: Town Centre Office	£1,281
2: Business Park	£1,332
3: Industrial	£733
4: Warehouse	£534
5: Local Store - Out of centre (Convenience)	£1,041
6: Supermarket (Convenience)	£1,325
7: Out of centre Retail Warehouse (Comparison)	£619
8: Town Centre Retail (Comparison)	£1,130
9: Hotel	£1,177
10: Carehomes	£1,192
11: Town Centre Retail (Convenience)	£1,183
12: Restaurant and Café uses (A3) In Centre	£1,412
13: Restaurant and Café uses (A3) Out of Centre	£1,412

2.3 Sales values and Yields

- 2.3.1 PBA have conducted further research in order to ensure that the most up to date rent and yield values are used for this study. Similar to the original report these are taken from
 - Analysis of COSTAR data and EGI, which are databases containing transactions for commercial properties;
 - Data of units currently advertised through websites such as Estates Gazette, Completely Retail and RightMove. Examples of which are set out in Appendix A.
 - Discussions with the local development industry.
- 2.3.2 Following this research PBA have arrived at the rental values and yields set out in Table 2.3.

Table 2.3: Rental values (per square metre per annum) and yields used

Туре	Rent	Yield
1: Town Centre Office	£95	8.00%
2: Business Park	£90	8.00%
3: Industrial	£55	12.00%
4: Warehouse	£40	12.00%
5: Local Store - Out of centre (Convenience)	£145	7.50%
6: Supermarket (Convenience)	£185	5.50%
7: Out of centre Retail Warehouse (Comparison)	£140	7.50%



8: Town Centre Retail (Comparison)	£165	8.00%
9: Hotel	£140	7.25%
10: Carehomes	£3,700	7.00%
11: Town Centre Retail (Convenience)	£165	7.50%
12: Restaurant and Café uses (A3) In Centre	£175	7.00%
13: Restaurant and Café uses (A3) Out of Centre	£155	7.00%

2.4 Land Values

2.4.1 Through analysis of sites such as Right Move, Focus Costar and EGI, along with consultation with various agents, PBA have updated the land values used in the assessment, as outlined in table 2.4.

Table 2.4: Land Values (per net hectare)

Туре	Land Values (£ per hectare)
1: Town Centre Office	£800,000
2: Business Park	£600,000
3: Industrial	£400,000
4: Warehouse	£400,000
5: Local Store - Out of centre (Convenience)	£800,000
6: Supermarket (Convenience)	£1,200,000
7: Out of centre Retail Warehouse (Comparison)	£1,000,000
8: Town Centre Retail (Comparison)	£1,000,000
9: Hotel	£800,000
10: Carehomes	£500,000
11: Town Centre Retail (Convenience)	£1,000,000
12: Restaurant and Café uses (A3) In Centre	£1,000,000
13: Restaurant and Café uses (A3) Out of Centre	£800,000

2.5 Other assumptions used

2.5.1 Table 2.5 sets out the assumptions that are used in the assessment. The majority of the assumptions used in the study are identical to the ones used in the original, with the exception of the assumption for the consideration of S106/S278 costs. Although it is acknowledged that developer contributions have an impact on the viability of a project, rather than including a specific figure within the appraisal, a larger buffer is used to take into account any scope for S106/S278.



Table 2.5: Other assumptions used

Cost	Description	% used in appraisal
Allowance for externals	These covers external build costs for site preparation and includes items such as internal access roads, car parking, landscaping, drainage, utilities and services within the site.	10% calculated as a percentage of build costs
Professional fees	In this particular study professional fees are based upon that used previously to be consistent but it is acknowledged that these are highly conservative in the current market and could be lower.	12% calculated as a percentage of build costs.
Contingency	Contingency is based upon the risk associated with each site	5% calculated as a percentage of construction cost.
Sale costs	This is an allowance for legal, surveyor and marketing fees and based on industry accepted scales.	4% Calculated as a percentage of gross development value
Finance costs	Based upon the likely cost of development finance we have used current market rates of interest.	6.5%
Profit	Gross development profit (includes overheads)	20% as a percentage of total development costs
Professional fees on land purchase	This input represents the fees associated with the lands purchase and are based upon the following industry standards	1% for surveyors and 0.75% for legal costs as a percentage of the Residual land value
Stamp duty	A Stamp Duty Land Tax is payable by a developer when acquiring development land.	Standard variable rates set out by HMRC (0% – 4%) depending on size of the Residual land value



3 Results of Non-Residential Assessment

3.1 Introduction

- 3.1.1 This section sets out the assessment of non-residential development viability and also summarises the effect on viability of changes in values and costs, and how this might have an impact on the level of developer contribution. The tables below summarise the detailed assessments, and represent the residual value per square metres after values and costs, including land have been calculated.
- 3.1.2 It is important to note that the analysis considers development that might be built for subsequent sale or rent to a commercial tenant. However there will also be development that is undertaken for specific commercial operators either as owners or pre-lets.

B-class uses

3.1.3 Consistent with the findings from the original report, and in line with findings from analysis of other locations in both England and Wales, commercial B-class development remains unviable. The four typologies associated with B-class uses, town centre offices, business parks, industrial units and warehouses all demonstrated low rental values, and as such were unable to generate sufficient value to justify a CIL charge.

Table 3.1: Non Residential viability results – B-class uses

	1: Town Centre Office	2: Business Park	3: Industrial	4: Warehouse
B class				
uses	-£798	-£935	-£671	-£511

Retail

- 3.1.4 As identified in the original report, there remains a clear difference in viability between the uses with supermarkets and retail warehouses compared to the rest, demonstrating scope for a levy for these types of developments. These sectors continue to perform the best both locally and at the national level.
- 3.1.5 In terms of the other three typologies; Town centre retail (convenience), Town centre (comparison) and Local store (convenience) whilst all considered viable (albeit to a much smaller degree than supermarkets and retail warehouses), the overall picture is noticeably varied. Convenience retail, both in and out of centre, is considered more viable than town centre comparison units where viability is only seen as marginal. As the appraisal does not account for s106 costs it is advisable that little or no levy is considered for small scale convenience (5 and 11) and in centre comparison (8).

	5: Local Store - Out of centre (Convenience)	6: Supermarket (Convenience)	7: Out of centre Retail Warehouse (Comparison)	8: Town Centre Retail (Comparison)	11: Town Centre Retail (Convenience)
Retail					
uses	£57	£605	£415	£31	£43

Table 3.2: Non Residential viability results – Retail uses



A3 uses

3.1.6 PBA's viability testing shows a clear difference between A3 units located within the centre and out of the centre. Despite this, both have considerable build costs involved and neither generate sufficient revenue to charge a levy.

Table 3.3: Non Residential viability results - A3 uses

	12: Restaurant and Café uses (A3) In centre	13: Restaurant and Café uses (A3) Out of centre
A3 uses	£5	-£197

Hotel development

3.1.7 As discussed in the original report, the hotel market within Monmouthshire still does not realise sufficient residual value to warrant a positive levy charge.

Table 3.4: Non Residential viability results - Hotel

	9: Hotel
Hotel	-£140

Care homes

3.1.8 Similarly, care homes continue to struggle with in Monmouthshire in viability terms. These developments often have considerably high build costs, and coupled with relatively low development values, fail to generate a headroom in which to charge a levy.

Table 3.5: Non Residential viability results – Care homes

	10: Carehomes
Care	
homes	-£939



4 **Recommendations**

4.1 Scope for CIL

- 4.1.1 Figure 4.1 illustrates the maximum headroom available to charge on each scheme. As discussed in the previous section there is scope to charge CIL for Supermarkets and Retail warehouses. In terms of supermarkets, the testing identifies a headroom of £605 for supermarkets and a maximum headroom of £415 for retail warehouses.
- 4.1.2 The evidence suggests that aside from these uses there is little or no scope to charge a rate.

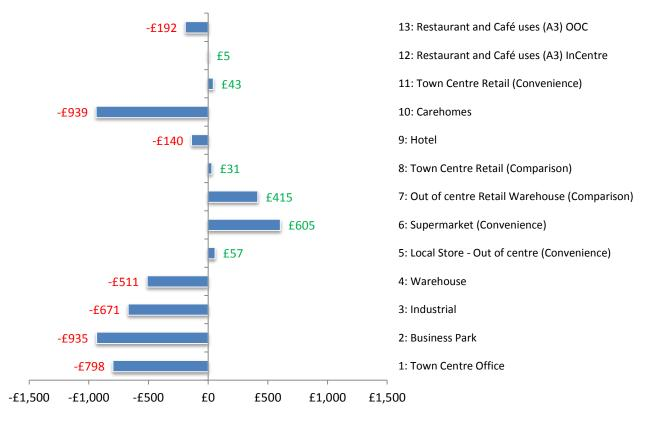


Figure 4.1: Summary of headroom for each use - maximum CIL per sq m

- 4.1.3 PBA would therefore advise that the rate's set out below remain applicable in this instance:
 - £200 per square metre for out of centre comparison uses
 - £200 per square metres for convenience retail over 280 sq. m
 - o £0 for all other non-residential development
- 4.1.4 It is considered that at this level a sufficient buffer is present (greater than 50% for both supermarkets and retail warehouses) to ensure viability is not adversely impacted. A considerable buffer has been implemented, in order to take into consideration the fact that S106/S278 costs were not included in the appraisal.



4.2 Sensitivity testing

- 4.2.1 In order to inform the council's decision making on the levy, PBA have also conducted sensitivity testing in order to show how various changes in the development climate affect the headroom available for CIL.
- 4.2.2 The two key factors that have in recent years had considerable effects on the viability are changes in build costs and changes in sales values. It is important that these forecasts act as a guide to show what would happen at various rental increases rather than relied on as fact. Rental and build costs are open to a number of factors and, as with many forecasts, the actual rental values may differ significantly. As such, the purpose of the testing is for this to act as a signal whereby the local authority may wish to review the viability evidence if there are concerns that costs have increased greater than sales values.

Changes in build costs

4.2.3 In addition to providing current build costs per square metre, BCIS also provides a forecast of these figures for future years. For the Monmouthshire region, BCIS estimate that build costs may increase by 4.7% in the next year and 9.8% in the next two years.

Changes in sales values

- 4.2.4 Forecasts for likely changes in rental values in the commercial market are significantly harder to determine. Rental values are considered as much more dependent on very localised characteristics, and as such very few commentators have published forecasts for likely future changes.
- 4.2.5 The Investment Property Forum published research in February 2015 that provided five year forecasts (between 2015 and 2019) of all-property rental increase of 2.6% per annum. We have therefore based our sensitivity analysis on a rental increase of 2.6% in this year and by 5.27% in the next two years.

4.3 Results of sensitivity testing

1 year forecast

- 4.3.1 Table 4.1 shows the results of the appraisal set out previously, alongside the effects of various changes in assumptions, namely, when build costs increase by 4.7%, sales values increase by 2.6% and finally when both build costs and sales values increase by 4.7% and 2.6% respectively.
- 4.3.2 The sensitivity suggests:
 - B class uses remain unviable at any of these changes.
 - Similarly, Hotel, Care homes and A3 uses remain unviable.
 - There is sufficient headroom for both Supermarket and Out of town Retail Warehouse typologies to accommodate a £200 CIL Levy, even when build costs increase and sales values remain constant.
 - For small scale out of centre convenience stores and town centre convenience stores, an increase in sales values accompanied with constant build costs would provide greater scope for charging a levy.



Table 4.1: Sensitivity testing: 1 year

	Current	Build costs 1 year increase (4.7%)	Sales Values 1 year increase (2.6%)	Build costs 1 year increase (4.7%) and Sales Values 1 year increase (2.6%)
1: Town Centre Office	-£798	-£876	-£774	-£852
2: Business Park	-£935	-£1,016	-£913	-£993
3: Industrial	-£671	-£716	-£662	-£706
4: Warehouse	-£511	-£544	-£504	-£537
5: Local Store - Out of centre (Convenience)	£57	-£5	£95	£33
6: Supermarket (Convenience)	£605	£526	£670	£591
7: Out of centre Retail Warehouse (Comparison)	£415	£379	£451	£415
8: Town Centre Retail (Comparison)	£31	-£36	£72	£4
9: Hotel	-£140	-£210	-£102	-£172
10: Carehomes	-£939	-£1,011	-£921	-£993
11: Town Centre Retail (Convenience)	£43	-£26	£85	£16
12: Restaurant and Café uses (A3) In centre	£5	-£79	£55	-£30
13: Restaurant and Café uses (A3) Out of centre	-£192	-£277	-£148	-£233

2 year forecast

- 4.3.3 In terms of a 2 year forecast, Table 4.2 shows what the likely results would be given an increase in build costs increase by 9.8%, sales values increase by 5.27% and finally when both build costs and sales values increase by 9.8% and 5.27% respectively.
- 4.3.4 The sensitivity suggests:
 - Again, B class uses remain unviable at any of these changes. Similarly, so do Hotel and Care homes.
 - A3 uses in the centre may be viable if sales values increase (by greater than 5%) if build costs remain the same. However, it would be unlikely that the headroom would be sufficient to charge a levy.
 - There is sufficient headroom for both Supermarket and Out of town Retail Warehouse typologies to accommodate a £200 CIL Levy, even when build costs increase significantly and sales values remain constant. The 2 year forecast of a 9.8% increase in build costs suggest that even if sales values remained the same, there would still be a buffer of 55% for Supermarkets and 41% for Retail Warehouses.



 An increase in sales values of 5.27% with no increase in build costs would provide scope for a CIL charge on both out of centre and town centre convenience stores, and Town centre retail comparison stores.

Table 4.2: Sensitivity testing: 2 year

	Current	Build costs 2 year increase (9.8%)	Sales Values 2 year increase (5.27%)	Build costs 2 year increase (9.8%) Sales Values 2 year increase (5.27%)
1: Town Centre Office	-£798	-£960	-£750	-£911
2: Business Park	-£935	-£1,103	-£890	-£1,058
3: Industrial	-£671	-£764	-£653	-£745
4: Warehouse	-£511	-£579	-£498	-£565
5: Local Store - Out of centre (Convenience)	£57	-£72	£135	£5
6: Supermarket (Convenience)	£605	£441	£737	£573
7: Out of centre Retail Warehouse (Comparison)	£415	£339	£489	£412
8: Town Centre Retail (Comparison)	£31	-£109	£114	-£27
9: Hotel	-£140	-£286	-£64	-£209
10: Carehomes	-£939	-£1,089	-£904	-£1,054
11: Town Centre Retail (Convenience)	£43	-£101	£129	-£16
12: Restaurant and Café uses (A3) In centre	£5	-£171	£105	-£70
13: Restaurant and Café uses (A3) Out of centre	-£192	-£369	-£103	-£280



Appendix A Evidence of rents and yields used

Research on High Street stores, Local centre retail units, A3 units and Retail Parks

Scheme	Location	Size	Rent (p.a.) per sq.m
High Street units	Cibi Walk Shopping centre	245	£176
High Street units	Cross Street, Abergavenny	126	£139
High Street units	Monnow Street, Monmouth	192	£226
High Street units	Baker Street Abergavenny	83	£145
High Street units	Thomas Street Arcade, Chepstow (Convenience unit)	1,917	£146
High Street units	Frogmore Street	111	£206
High Street units	Monnow Street, Monmouth	111	£215
Out of centre A3	Newport Rd	418	£89
In centre A3	The Oldway centre, Monmouth	141	£152
In centre A3	Beaufort square, Chepstow	171	£181
In centre A3	Church Street, Monmouth	56	£134
Out of town retail parks	Usk Way, Newport	1,700	£70
Out of town retail parks	Discovery Retail Park, Newport (Unit 1)	2,653	£129
Out of town retail parks	Discovery Retail Park, Newport (Unit 2)	1,159	£138

Research on Supermarkets

Store Operator	Location	Rent (sqm)	Yield	New store Date?	Date ??
Morrisons	South Shields	£137	5.25%	Jun-10	Morrisons
Waitrose	Rickmansworth	£211	4%	Oct-10	Waitrose
M&S Simply Food	Maldon	£197	5.58%	Jun-08	M&S Simply Food
Waitrose	Hornchurch	£186	4.43%	Unknown	Waitrose
Sainsbury's	Tooting	£253	4.50%	Mar-11	Sainsbury's



Tesco	Welling	£232	4.75%	Nov-10	Tesco
Waitrose	Clerkenwell	£226	4.20%	Nov-09	Waitrose
ASDA	Bangor	£204	5%	Jun-11	ASDA
Tesco Extra	Coventry	£168	4.11%	Unknown	Tesco Extra
Waitrose	Crowborough	£192	5.04%	Unknown	Waitrose
Waitrose	Wantage	£172	4.50%	Unknown	Waitrose
Tesco	Wembley	£317	5.50%	Sep-12	Tesco
Tesco	Congleton	-	4.90%	Jun-12	Tesco
Tesco	Glastonbury	-	4.50%	Apr-12	Tesco
Tesco	St Ives	-	4.90%	Jan-12	Tesco
Tesco	Tiptree	£236	4.90%	Jan-12	Tesco
Tesco	Coventry	-	4.57%	Sep-11	Tesco
Tesco	Keynsham	-	4.96%	Aug-11	Tesco
Tesco	Ruthin	£161	4.96%	Aug-11	Tesco
Tesco	Welling	-	5%	Jul-11	Tesco
Tesco	Cardiff	-	4.50%	Feb-11	Tesco
Tesco	Chatteris	-	5%	Sep-12	Tesco
Tesco	Gosport	£215	5%	Apr-12	Tesco
Tesco	Corby	£215	4.60%	Oct-11	Tesco
Tesco	Welling	£232	4.75%	Jun-11	Tesco
Sainsbury's	Putney	£273	4%	Current	Sainsbury's
Sainsbury's	Sale	£242	4.10%	Aug-13	Sainsbury's
Sainsbury's	Hythe	£226	4.10%	Aug-03	Sainsbury's
Sainsbury's	Ashford	£248	4.10%	Aug-13	Sainsbury's
Morrisons	Milton Keynes	£242	4.25%	Jul-13	Morrisons
Morrisons	Edgware Road, London	£286	4.60%	Jan-13	Morrisons
Sainsbury's	Harrow Manor Way, London	£237	4.50%	Jan-13	Sainsbury's
Sainsbury's	March	£194	4.76%	Jul-13	Sainsbury's
Morrisons	Aldershot	£224	4.25%	Apr-13	Morrisons



Sainsbury's	Hayes	£331	4.19%	Apr-13	Sainsbury's
Tesco	Oldham	£181	5.28%	Current	Tesco
Tesco	Bedford	£54	-	Jul-11	Tesco
Waitrose	North Walsham	£161	-	Oct-12	Waitrose
Sainsbury's	Ballymena	£172	-	Feb-13	Sainsbury's
Sainsbury's	Londonderry	£172	-	Jun-12	Sainsbury's
Tesco Plc	Newry	£183	-	May-13	Tesco Plc
Waitrose Ltd	Worcester	£192	-	Dec-14	Waitrose Ltd
Tesco Plc	Lisburn	£194	-	Mar-12	Tesco Plc
Waitrose	Alton	£215	-	Apr-12	Waitrose
Asda	Isleworth	£221	-	Jul-10	Asda
Tesco	Derby	£236	-	Feb-12	Tesco
Tesco	Stroud	£270	-	Mar-13	Tesco
Waitrose	New Malden	£315	-	Nov-13	Waitrose
Waitrose	South Croydon	-	4.23%	Jan-11	Waitrose
Waitrose	York	-	4.45%	Dec-10	Waitrose
Tesco	Braintree	-	4.85%	Jan-12	Tesco
Tesco	St Ives	-	4.90%	Jan-12	Tesco
Tesco	Keynsham	-	4.96%	Aug-11	Tesco
Tesco	Keynsham	-	5.30%	Oct-10	Tesco
Tesco	Bristol	-	6.62%	Sep-11	Tesco
	I	1		1	1

Research on Smaller Supermarkets (rents)

Broad Location	Tenant	Achieved rent per sqm	Transaction date
Bath	Tesco	140	2014
West Midlands	Aldi Ltd	147	2013
Merseyside	Aldi	152	2011
London	Lidl Ltd	161	2008
Nottinghamshire	ALDI, Inc.	171	2006
Suffolk	ALDI, Inc.	175	2013



Cheshire	Aldi Stores Ltd	191	2009
Essex	Lidl Ltd	191	2008
Preston	Sainsbury's	160	2014
Market Harborough	Tesco	156	2011
Guildford	Morrisons	173	2013
Twickenham	Tesco	310	2012
Hampshire	Lidl Ltd	279	2010

Research on Smaller Supermarkets (yields)

Broad Location	Tenant	Yield (%)
Middlesex	Lidl	4.15
Worcestershire	Lidl	4.56
London	Lidl	5.5
Cumbria	Lidl	5
Staffordshire	Lidl	5.2
Hampshire	Lidl	6.9
West Glamorgan	Lidl	5.76
Avon	Lidl	5.75
Not disclosed	Lidl	6.5
Somerset	Aldi	5.4
Lancashire	Aldi	6.25
West Yorkshire	Aldi	4.31
Co Durham	Aldi	6.3
Various	Tesco	4.9
Newcastle	Waitrose	4.75
Hornchurch	Waitrose	4.43



Research on Small, local Convenience retailers - Rents

Broad Location	Tenant	Size (sq.m)	Rent (per sq.m)
Wantage	Waitrose Ltd	250	£161
Oakham	Somerfield Stores	640	£246
Malvern Wells	Tesco	372	£122
Leicester	Со-Ор	n/a	£133
Alcester Road, West Midlands	Tesco	371	£175

Research on small local Convenience retailers - Yields

Broad Location	Tenant	Yield
Wantage	Waitrose	4.5
Oakham	Co-operative Group	5
Coventry	Tesco	4.57
Leicester	Co-operative Group	4.76
Malvern Wells	Tesco	5.75
Wantage	J Sainsbury	4.5
Wootton Bassett	J Sainsbury	6.6
Cheltenham	J Sainsbury	4.9
Oxford	Tesco	4.89
Tetbury	N/A	4.27
Birmingham	The Co-operative Group	5.25
Halesowen	The Co-operative Group	5.25
Stourbridge	N/A	5.79
Milton Keynes	N/A	6.5

Research on Office and Industrial units

Туре	Scheme	Rent per sq.m
Town Centre unit	14a Monnow Street, Monmouth	£176



Town Centre unit	1 Maryport Street, Usk	£100
Town Centre unit	113a Monnow Street, Monmouth	£114
Town Centre unit	White Swan Court, Priory Street, Monmouth	£108
Town Centre unit	Wesley Buildings, Newport Road, Caldicot	£65
Town Centre unit	Church Street, Monmouth	£112
Business Park	1st Floor, Unit 1b, Beaufort Park Way	£86
Business Park	Newport Road, Business Park, Magor	£167
Business Park	Beaufort Park Way, Chepstow	£140
Business Park	Unit 4B, Castlegate Business Park	£81
Business Park	Unit 9 (1), Castlegate Business Park	£96
Business Park	Unit 9 (2), Castlegate Business Park	£97
Industrial / Warehouse	Unit 3, Newport, NP20 5NS	£32
Industrial / Warehouse	Unit 14E, Severn Bridge Industrial Estate,	£38
Industrial / Warehouse	Unit 14C, Severn Bridge Industrial Estate,	£38
Industrial / Warehouse	Techway, Wonastow Road Industrial Estate (West), Monmouth	£49
Industrial / Warehouse	Hadnock Road Industrial Estate, Hadnock Road, Monmouth	£59



Appendix B Retail definitions

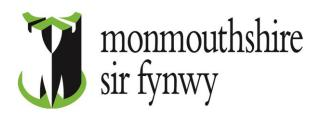
Supermarket (convenience) (Typology 6) – this is a retail store over 280 sq. m where over 50% of the net (sales) floorspace is allocated for convenience goods (e.g. food).

Local store out of centre (convenience) (Typology 5) /town centre retail (convenience) (Typology 11) – this is a retail store under 280 sq. m where over 50% of the net (sales) floorspace is allocated for convenience goods

Out of centre retail (comparison) (Typology 7) – this is a retail store which is located outside the identified town centre shopping boundaries, where over 50% of the net (sales) floorspace is allocated for comparison goods

Town centre retail (comparison) (Typology 8) - this is a retail store which is located inside the identified town centre shopping boundaries, where over 50% of the net (sales) floorspace is allocated for comparison goods

This page is intentionally left blank



Monmouthshire County Council

Community Infrastructure Levy Draft Charging Schedule and Draft Regulation 123 List THIRD DRAFT

Planning Policy Service February 2016

Draft Charging Schedule

1 Introduction

1.1 The purpose of this document is to set out Monmouthshire County Council's Draft Charging Schedule for the Community Infrastructure Levy (CIL) in its area. The finance generated from the CIL will be used to secure infrastructure that would support development in accordance with the Monmouthshire Local Development Plan. This charging schedule has been prepared in accordance with the requirements of the Community Infrastructure Levy Regulations 2010 (as amended).

2 Community Infrastructure Levy Rates

- 2.1 Monmouthshire County Council is the charging and collecting authority for the purposes of charging and collecting the Monmouthshire Community Infrastructure Levy respectively. The CIL charge will not apply to that part of Monmouthshire that lies within the Brecon Beacons National Park. The responsibility for setting and collecting the levy in this area will rest with the National Park Authority.
- 2.2 Reflecting the findings of the CIL viability studies¹, the Council intends to charge CIL at the rates, expressed as pounds per square metre, as set out in tables 1 and 2 below.

Residential Development Rates

2.3 The CIL rate for residential development will be charged at different rates across the County. Maps showing the location and boundaries of the areas in which differential rates will be charged are attached at Appendix 1 (maps 1-5).

¹ MCC CIL Viability Assessment – Viability Evidence for Development of a CIL Charging Schedule (Three Dragons with Peter Brett Associates, July 2014) ; Updated Viability Evidence for development of a CIL Charging Schedule (Three Dragons December 2015 Revised Final Report); Addendum – Update of Non-Residential Viability Assessment (Peter Brett, September 2015).

Table 1: Residential Development CIL Rates
--

Category	Geographical Area	CIL rate per square metre
(1)	 Strategic LDP Sites* Crick Road, Portskewett (SAH2) Wonastow Road, Monmouth (SAH4) Rockfield Farm, Undy (SAH5) Vinegar Hill, Undy (SAH6) Sudbrook Paper Mill (SAH7) 	£80
(2)	Non-strategic sites of 3 dwellings or more in the Main Towns of Abergavenny and Chepstow and the Rural Rest of Monmouthshire** except for Category (7) sites.	£120
(3)	Non-strategic sites of 3 dwellings or more in Severnside settlements***	£80
(4)	Non-strategic sites of 3 dwellings or more in Monmouth	£100
(5)	Deri Farm, Abergavenny, Strategic Site (SAH1)	£60
(6)	Fairfield Mabey, Chepstow, Strategic Site (SAH3)	£0
(7)	 Affordable housing lead schemes: Sites in Main Villages identified in Policy SAH11 providing 60% affordable housing. Sites in Minor Villages that comply with Policy H3 that have a capacity of 4 or 3 dwellings and are providing, respectively, 3 or 2 affordable dwellings Sites that comply with Policy H7, Rural Exceptions, and are providing 100% affordable housing 	£0
(8)	Sites of less than 3 dwellings	£0
(9)	Retirement Housing****	£0

*This excludes the strategic site in Category (5): Deri Farm, Abergavenny (SAH1) and the strategic site in Category (6): Fairfield Mabey, Chepstow (SAH3)

**The 'Rural Rest of Monmouthshire' includes the Rural Secondary Settlements and the Main and Minor Villages identified in LDP Policy S1, together with all open countryside ('open countryside' being the area outside the named settlements in LDP Policy S1').

***Severnside Settlements are identified in LDP Policy S1 as Caerwent, Caldicot, Magor, Portskewett, Rogiet, Sudbrook and Undy

****Retirement housing is defined as 'self-contained residential accommodation designed and managed for older people , with age restricted occupancy and usually with communal facilities'.

Commercial Development Rates

2.4 The CIL rate for A1 out-of-centre comparison retail and in- and out-of-centre supermarkets will be charged at a single rate across the County as set out in Table 2. A zero CIL charge will apply to all other non-residential uses across Monmouthshire. Maps showing the County's Central Shopping Areas where a zero CIL charge will apply for retail (except for supermarkets) are attached at Appendix 1 (maps 6-12) - in areas outside the Central Shopping Areas a CIL rate of £200 per square metre will apply to out-of-centre retail warehouses and supermarkets.

Type of Development	CIL rate per square metre
A1 Out-of-Centre Comparison Retail*	£200
A1 Supermarkets In- and Out-of-Centre**	£200
All other non-residential development	£0

Table 2: Commercial Development CIL Rates

* A retail store which is located outside the identified town centre boundaries, where over 50% of the net (sales) floor space is allocated for comparison goods.

** A retail store over 280 square metres where over 50% of the net (sales) floor space is allocated for convenience goods (e.g. food).

3 Spending CIL

- 3.1 In accordance with the CIL Regulations, the Council must apply CIL receipts to funding infrastructure to support the development of its area.
- 3.2 As part of the Local Development Plan process the Council considered the infrastructure requirements of the County which are set out in the Draft Infrastructure Plan (2013). The document set out the infrastructure necessary to deliver the LDP strategic sites, to be funded through S106 agreements, together with an initial list of potential 'place-making' and other infrastructure projects by settlement, which could be funded through CIL. Information was provided in respect of the cost of infrastructure, funding sources and responsibility for delivery, where known. CIL is intended to fill the gaps between existing sources of funding (to the extent that they are known) and the costs of providing infrastructure. The Infrastructure Plan has been updated and revised in an Addendum to the 2013 Infrastructure Plan that accompanies this Draft Charging Schedule.

- 3.3 The Council's draft Regulation 123 List provided at Appendix 2 has been prepared in support of the Draft Charging Schedule and sets out the categories of infrastructure that will be eligible to be funded through CIL. The infrastructure listed cannot then be funded through planning obligations.
- 3.4 It is improbable that CIL could ever raise sufficient levels of funding to provide all of the infrastructure items that the Council would wish to see delivered. Consequently, the inclusion of an infrastructure item on the Regulation 123 List will not constitute a commitment by the Council to fund that infrastructure through CIL. Decisions on what infrastructure will be delivered through CIL rests with the Council and will be influenced by its priorities and the amount of CIL funding available. Following adoption of the CIL, the Council will seek to review the list on a regular basis as part of the monitoring of the levy.

4 Next Steps in the CIL Process

4.1 The anticipated timetable for delivering the Monmouthshire Community Infrastructure Levy is set out in Table 3 below.

Stage	Timescale
Finalisation of Draft Charging Schedule	February 2016
Consultation on Draft Charging Schedule	March/April 2016
Submission for Examination	May 2016
Examination	July 2016
Examiner's Report	September 2016
Implementation of CIL	October 2016
Annual Monitoring Report	October 2017

Table 3: Anticipated CIL Delivery Timetable

APPENDIX ONE

CIL CHARGING ZONE MAPS

APPENDIX TWO

Draft Regulation 123 List

The categories of infrastructure listed below will be eligible to be funded, wholly or in part, through CIL.

Phys	Physical Infrastructure			
•	Sustainable transport improvements (including sustainable transport, walking/cycling and strategic highway improvements)			
•	Public realm / town centre enhancements			
•	Broadband (upgrade/provision)			
•	Strategic flood defences			
•	Recycling and waste facility enhancements			
Social Infrastructure				
•	Education			
•	Community facilities			
•	Sports and recreation facilities			
Gree	Green Infrastructure			
•	Strategic green infrastructure			

Exclusions from the Draft Regulation 123 List

The following types of infrastructure will be excluded from the Draft Reg. 123 List and will be funded through S106 planning obligations where they meet the statutory tests set out in CIL Regulation 122:

- Affordable housing
- On-site play provision
- Site specific biodiversity mitigation and enhancement
- Site specific green infrastructure
- Site specific infrastructure requirements necessary to overcome obstacles to the development of a site, including the requirements set out in LDP site allocation policies SAH1 to SAH6.

APPENDIX THREE

MCC CIL Evidence Base

The following documents support the Draft Charging Schedule and the Draft Regulation 123 List. The documents are available to view on the Council's website and at Planning Reception, County Hall, Rhadyr, Usk NP15 1GA.

• Monmouthshire Local Development Plan 2011-2021

This is the adopted development plan for Monmouthshire (excluding that part of the County within the Brecon Beacons National Park) which sets out the development framework for the County until 2021.

- Monmouthshire County Council CIL Viability Assessment Viability Evidence for Development of a Community Infrastructure Levy Charging Schedule (Three Dragons with Peter Brett Associates, July 2014) This is a comprehensive viability assessment which has provided the Council with evidence to inform the Preliminary Draft Charging Schedule.
- Monmouthshire County Council CIL Viability Assessment Updated Viability Evidence for Development of a Community Infrastructure Levy Charging Schedule (Three Dragons, December 2015, Revised Final Report).

This report updated the 2014 CIL Viability Assessment and has provided evidence to inform the Draft Charging Schedule.

 Monmouthshire County Council CIL Viability Assessment - Addendum – Update of Non-Residential Viability Assessment (Peter Brett, September 2015).

This report updated the 2014 CIL Viability Assessment and has provided evidence to inform the Draft Charging Schedule.

• Monmouthshire Draft Infrastructure Plan (March 2013)

This sets out the requirements, phasing and costs and funding of infrastructure necessary to support the delivery of the LDP. It lists the infrastructure necessary for delivering the LDP strategic sites (annex 1) together with potential 'place-making' and other infrastructure projects by settlement (annex 2).

• Monmouthshire Infrastructure Plan – Addendum November 2015

This provides an updated indicative list of infrastructure schemes that fall within the Regulation 123 List categories, that would support development proposed in the Monmouthshire LDP and which could be funded, wholly or partly, through CIL.

Monmouthshire County Council

Adopted Local Development Plan

2011-2021

Infrastructure Plan Addendum

November 2015

Planning Policy Service Enterprise Directorate Monmouthshire County Council County Hall Usk NP15 1GA Tel: 01633 644644 Email: planningpolicy@monmouthshire.gov.uk

Contents Page

		Page
1.	Introduction: Purpose of the Infrastructure Plan Addendum	2
2.	Infrastructure Categories	4
	Physical	5
	Social and Community	9
	Green Infrastructure	12
	Recommendations – Draft Regulation 123 List	13
3.	CIL Eligible Infrastructure Schemes	15
4.	Conclusion	32
	Appendix A: Overview of CIL Eligible Infrastructure	33
	Appendix B: Additional Potential CIL Eligible Walking/Cycling and Green Infrastructure Schemes	35

1 Introduction: Purpose of the Monmouthshire Infrastructure Plan Addendum

- 1.1 The Monmouthshire Infrastructure Plan (IP) (2013) considered those items of infrastructure that were necessary to deliver the levels of growth and site allocations put forward in the LDP. It set out specific infrastructure requirements associated with the LDP strategic sites as well as an initial list of general 'place-making' infrastructure requirements. The IP also enabled the Council to consider possible mechanisms for delivering the infrastructure identified.
- 1.2 At the time of preparation of the 2013 IP the Council was considering whether to progress with the Community Infrastructure Levy (CIL). The Council has subsequently determined to progress with the CIL and is currently working towards the preparation of the Draft Charging Schedule. For CIL purposes, Councils are advised to 'use the infrastructure planning that underpinned their development plan to identify a selection of indicative infrastructure projects or types of infrastructure that are likely to be funded by the levy'¹. Accordingly, to satisfy CIL requirements there is a need to update the IP to identify what infrastructure types and schemes are eligible for CIL funding. There is also a need to give further consideration to infrastructure costs and potential sources of funding in order to demonstrate an aggregate funding gap for infrastructure across the County to support the implementation of CIL. This will provide evidence to support the CIL and will assist in the preparation of the Draft Charging Schedule and Regulation 123 List. This addendum therefore supports and updates the Council's 2013 IP.
- 1.3 The purpose of the IP addendum is three-fold:
 - To update the Council's Infrastructure Plan (IP) (2013) by providing an overview of what categories/types of infrastructure identified in the IP fall within the remit of CIL and what infrastructure will continue to be addressed through other funding sources, including S106 planning obligations. This is considered in Section 2 of this report.
 - To recommend which categories of infrastructure will be included in the Regulation 123 List (paragraph 2.41). The Regulation 123 List is a list of infrastructure categories/schemes which the Council intends to fund, wholly or partly, through CIL. It can be published and revised at any time after the Council has adopted CIL. If an infrastructure category/scheme is included in the Reg 123 List a S106 cannot be negotiated to contribute towards that infrastructure. If an infrastructure category/scheme is not included in

¹ CIL Overview, paragraph 24 (DCLG, 2011)

the Reg 123 List, up to five S106 planning obligations entered into since April 2010 may be pooled to contribute towards its cost. This is to ensure that double charging of developers for infrastructure through using both CIL and S106 is avoided. The Council's Reg 123 List will be published alongside the CIL Draft Charging Schedule. The recommendations also set out those site-specific infrastructure categories where S106 contributions are likely to be the funding mechanism in order to provide transparency on those matters where S106 contributions will continue to be sought (paragraph 2.43).

• To provide an updated list of indicative infrastructure schemes (based on the most up-to-date information available) that would support development proposed in the LDP that could be funded, partly or wholly, through CIL². The timing/phasing, estimated costs, delivery/funding sources, available funding and subsequent funding gap is identified for each scheme where possible. The draft list of CIL eligible infrastructure schemes which fall within the Regulation 123 List categories is set out in Section 3.

² Infrastructure schemes that fall outside of the remit of CIL, such as health and utility provision, are not included in the list of Draft Infrastructure Schemes. These are, however, included in the 2013 IP which should be referred to accordingly.

2 Infrastructure Categories

- 2.1 The Planning Act 2008³ provides a broad definition of the infrastructure that can be funded by CIL and includes:
 - Roads and other transport facilities
 - Schools and other education facilities
 - Open spaces
 - Sporting and recreational facilities
 - Flood defences
- 2.2 This non-exhaustive list provides flexibility and enables the Council to determine the types of infrastructure that will be funded through CIL and to prioritise infrastructure delivery. Of note, CIL cannot be used to fund affordable housing this will continue to be provided through planning obligations.
- 2.3 This section provides an overview of the types of infrastructure that fall within the remit of CIL and could, therefore, be funded in whole or in part through the Levy, and those infrastructure types which will be funded through other funding sources, including S106 planning obligations. In addition to CIL and S106 contributions, it is recognised that there are many other mechanisms for the funding and provision of infrastructure. These include WG funds/grants, Local Transport Funds, prudential borrowing and community budgets. This section subsequently recommends which categories of infrastructure will be included in the CIL Regulation 123 List.
- 2.4 The report follows the structure of the 2013 IP so that each category of infrastructure is considered in turn. It includes all types of infrastructure that would support the LDP objectives and covers three broad categories of development: physical, social/community and green. This addendum does not repeat the detail contained in the IP rather it clarifies which infrastructure categories fall within the remit of CIL and provides updates on infrastructure provision where relevant. The 2013 IP should be referred to accordingly for further detail. The table at Appendix A provides a quick glance overview of the infrastructure categories that are considered to be eligible for CIL funding.

³ Planning Act 2008 S216(2) as amended

PHYSICAL INFRASTRUCTURE

Transportation

2.5 Since the publication of the 2013 IP, the 2015 Monmouthshire Local Transport Plan (LTP) has replaced the 2010 South East Wales Regional Transport Plan (RTP) as the Council's statutory local transport plan. The LTP is an update of schemes and priorities identified in the RTP. The transport schemes identified in LDP Policy MV10 are therefore carried forward to the Monmouthshire LTP and those that are eligible for CIL funding are set out in Table 1 of Section 3.

Improved Public Transport

Bus Service and Network

- 2.6 The Monmouthshire LTP and LDP identify a range of bus service/network improvements across the County over the Plan period and those relevant are included in the Draft List of Infrastructure Schemes (Table 1). It is anticipated that the following types of schemes will be eligible for CIL funding:
 - Strategic improvement schemes such as town centre bus station improvements/interchanges
 - Bus service/corridor improvements such new services and bus stop upgrades

Rail Service and Network

- 2.7 The LTP and LDP identify a range of rail station improvements at Severn Tunnel Junction, Abergavenny and Chepstow stations as well as service improvements on the Abergavenny and Chepstow lines, with relevant schemes included in Table 1. It is anticipated that the following types of schemes will be eligible for CIL funding:
 - Rail station improvements such as access, parking and interchange upgrades
 - Provision of new rail stations.

It is not expected that such schemes will be completely funded through CIL, however, it is considered that CIL could be used as one of the funding mechanisms to deliver such strategic public transport infrastructure.

Walking and Cycling

- 2.8 The Active Travel (Wales) Act 2013 requires local authorities in Wales to produce active travel maps and deliver year on year improvements in active travel routes and facilities. It requires highways authorities in Wales to make enhancements to routes and facilities for pedestrians and cyclists in all new road schemes and to have regard to the needs of walkers and cyclists in a range of other highway authority functions.
- 2.9 In accordance with the Active Travel (Wales) Act 2013, the LTP identifies Active Travel Network schemes for each of the County's towns. These propose the development and implementation of active travel plans for these areas which may include the following schemes:
 - New/improved cycle lanes/paths/contraflows
 - New/improved footpaths
 - Junction/crossing facilities
 - Cycle parking/storage
 - Route signage

It is anticipated that Active Travel Network schemes, as well as those cycling and pedestrian schemes identified in the LDP (Policy MV10) will be eligible for CIL funding. These are listed in Table 1 Draft CIL Eligible Infrastructure Schemes.

Highway Improvements

- 2.10 The LTP and LDP identify a number of highway schemes to improve the functioning of the highway network in Monmouthshire. It is not expected that such schemes will be completely funded through CIL, however, it is considered that CIL could be used as one of the funding mechanisms to deliver such strategic highway infrastructure. CIL eligible highway schemes are set out in Table 1.
- 2.11 S106 planning obligations will continue to be used where local transport infrastructure is necessary to remove site specific obstacles to planned development, including highway infrastructure associated with the LDP Strategic Sites. Such matters as also covered by Section 278 of the Highways Act (1980).

Utilities

2.12 As utility companies have a duty to fund and provide strategic infrastructure to serve new development, the funding of any improvements to utilities will not be dependent on CIL funding. Local connections will be funded and provided by developers on a site-by-site basis.

Surface Water and Flood Risk Mitigation

- 2.13 Surface water drainage is an integral part of new development schemes and as such will be provided directly by the developer. Off-site drainage works which are necessary as a consequence of new development schemes, will continue to be funded by S106 obligations. Accordingly, it is not anticipated that work to the strategic drainage network will be funded through CIL.
- 2.14 Similarly, flood risk mitigation measures are the responsibility of the developer and will be undertaken as an integral part of individual development schemes. As such it is not anticipated that flood risk management measures connected to a development site will be funded through CIL.

Energy - Electricity and Gas

- 2.15 As set out in the IP, Western Power have not identified any further requirements in terms of upgrading the electricity network to support new development arising from the LDP. Similarly, no major infrastructure requirements have been identified in terms of gas supply in Monmouthshire.
- 2.16 Energy companies (Western Power and National Grid in Monmouthshire) have a duty to provide necessary improvements to the electricity and gas network. Accordingly, it is not anticipated that any improvements to the network for electricity/gas supply will be dependent on CIL funding.

Water Resources

Potable Water

2.17 Dwr Cymru Welsh Water (DCWW) is the statutory undertaker providing water supply and sewerage infrastructure for Monmouthshire and as such has a duty to fund and provide strategic infrastructure to serve allocated sites. Local connections are funded by developers. In terms of potable water, as noted in the IP, there is adequate capacity in the existing network and therefore at the strategic level there is no constraint on development. However, local network upgrades may be necessary. The requirement for these and associated costs will be determined by developers on a site-by-site basis (either directly or through S106 obligations). Accordingly, such provision will not be dependent on CIL funding.

Sewerage Treatment

2.18 Developments in both towns and rural areas of Monmouthshire will require upgrades to sewerage treatment works. Where these are not included in DCWW's current asset management plans the developer will need to pay towards the cost of the required upgrade (either directly or through S106 obligations). As such, improvements to sewerage treatment works will not be dependent on CIL funding.

Telecommunications

Mobile Operators

2.19 As with other utilities, telecommunication companies have a duty to fund and provide strategic infrastructure to serve allocated sites, whilst local connections are funded by developers. Accordingly, such provision will not be dependent on funding raised through CIL.

Broadband

- 2.20 A key issue in Monmouthshire relates to broadband speeds required for uploading and downloading information with some areas of the County, particularly rural areas, having relatively poor broadband availability. It is recognised that the provision of superfast broadband is essential to the County's economy, particularly in terms of enabling business development and it is important that this is delivered to enable the Council to drive forward digital advancement, enterprise and inclusion.
- 2.21 The provision of such services is generally self-financing and prioritised to those areas where there is either a sufficient customer base to pay for the upgrade or public sector grant is available. Broadband provision is typically provided by service providers with WG also playing a role in ensuring inclusive access across Wales. However, as stated in the IP, there is concern that broadband upgrades in Monmouthshire will not happen without public sector subsidy given the County's relatively small customer base. In view of this, consideration should be given to the use of CIL funding to enhance access to superfast broadband across the County and to allow key projects to progress e.g. Super-connected Cities.

Strategic Flood Defences

2.22 At the time of preparation of the 2013 IP, the Environment Agency indicated that there were no requirements for strategic flood risk mitigation measures in Monmouthshire. However, the Council is currently in the process of preparing a Flood Risk Management Plan for waters that are its responsibility and it is recognised that strategic flood defence infrastructure requirements could potentially be identified in the County. It is anticipated that such strategic infrastructure could be eligible for CIL funding.

Household Waste and Recycling

2.23 As noted in the IP, the Council has traditionally managed its own recycling and waste services through a range of facilities. Subsequent to the publication of the IP 2013, the Council has identified a requirement for a community amenity site upgrade in the County. It is anticipated that any such future improvements to the Council's waste infrastructure could be eligible for CIL funding.

Public Realm/Town Centre Improvements

- 2.24 The Council's Whole Place Plans set out a range of public realm improvements (as listed in Table 1). Such schemes include improvements to the pedestrian environment and streetscapes in the County's main towns. It is anticipated that such schemes will be eligible for CIL funding.
- 2.25 As an exception to this, a number of public realm schemes associated with the redevelopment of the Cattle Market in Abergavenny and with the new supermarket in Caldicot Town Centre have been omitted from Table 1 as they are reliant on funding from Section 106 agreements that have already been entered into in connection with existing planning permissions.

SOCIAL AND COMMUNITY INFRASTRUCTURE

Education

2.26 As stated in the IP, whilst there are unlikely to be requirements for new school places in the short and medium term, there are infrastructure requirements for new and improved schools as a result of demand for more Welsh Medium schools and a need to replace the existing building stock as it becomes less fit for purpose. It is important that new development contributes to this refurbishment program as it will help support the growth in terms of providing facilities fit for purpose.

- 2.27 The Council has been pursuing a long-term programme of work in recent years in order to bring its schools up to a suitable standard and to balance the need for school places. The programme will continue into the foreseeable future with significant development at the County's mainstream secondary schools and further work on the primary school estate.
- 2.28 This development programme aligns with the 21st Century Schools' programme being developed by the Welsh Government across the whole of Wales and, at the time of the 2013 IP, a £79.5m programme of work had been approved by them for 50% match funding.
- 2.29 The Council also has a programme for the refurbishment and redevelopment of a number of primary schools across the County, as set out in Table 1.
- 2.30 Given the limitations with pooling of more than 5 planning obligations to make provision for a specific infrastructure project or type, it is considered that CIL funding could be used alongside other funding sources (WG 21st Century Schools Programme, Council's Capital Programme) to fund such education provision in Monmouthshire.

Health Care

2.31 Primary and acute health care services in Monmouthshire are currently provided by the Aneurin Bevan Health Board (ABHB). As set out in the IP, although there are some requirements for new health care provision in the County, the health board is responsible for providing facilities across the area to meet the future requirements of residents. Accordingly, funding is not required from development as it is sourced from a various other streams (e.g. third party development, WG grant). Accordingly, it is not anticipated that such provision will be funded through CIL.

Emergency Services

2.32 Emergency service facilities are provided by the relevant ambulance, fire and police bodies. As set out in the IP, there are no current requirements for new police or fire and rescue facilities over the plan period. In terms of ambulance services, there is a need to redevelop the ambulance station in Monmouth although there are no firm commitments from providers to bring forward a new site. In view of alternative available funding mechanisms, there is no need for CIL funding to be used for the provision of emergency services facilities. Accordingly, it is not anticipated that such provision will be funded through CIL.

Crematoria and Burial Grounds

2.33 The 2013 IP did not identify any requirements for expanded or new crematoria/burial grounds in Monmouthshire. It is, however, considered that should the need arise for such facilities CIL funding could be used to contribute to their provision under the broad infrastructure category of community facilities.

Community Centres/Village Halls

2.34 Community centres and village halls are important facilities in the County's settlements. At present there is an identified requirement for new village/community halls at Raglan and Magor/Undy (as detailed in Table 1). It is considered that CIL funding could be used to contribute towards the provision of such facilities.

Sport and Leisure

- 2.35 The Council does not have a statutory requirement to provide sports and leisure facilities. As set out in the IP, on-site play provision is provided by developers on-site, whereas adult outdoor recreation space is generally provided off-site funded through S106 contributions. However, it is intended that such provision should be considered on a more strategic basis with schemes identified in advance in the IP and with recreation and community facilities considered in conjunction with other 'place-making' projects. A range of sport/leisure schemes are detailed in the draft list of CIL eligible infrastructure schemes (Table 1).
- 2.36 Given the strategic nature of such provision and the need to 'pool' any contributions, it is considered that CIL funding could be used to contribute towards the provision of new/ improved sport and recreation facilities to meet additional demand generated by proposed development.
- 2.37 The need to provide a contribution towards off-site sport/recreation facilities does not, however, remove the need for adequate open space to be provided on-site as an integral part of new development schemes. This element of direct on-site provision, including on-site play provision, should continue to be provided by the developer funded through S106 contributions where they meet the statutory tests set out in CIL Regulation 122.

GREEN INFRASTRUCTURE

- 2.38 The Monmouthshire GI SPG identifies the requirements for green infrastructure in the County. A number of potential GI projects are detailed in the draft list of CIL eligible infrastructure schemes and include:
 - New/enhanced accessible natural greenspace
 - Habitat creation and management
 - Development of walking routes and links

Given the strategic nature of green infrastructure it is considered that CIL funding could be used to contribute towards such provision.

2.39 As with off-site sport and leisure provision, the need for adequate GI on-site should continue to be provided by the developer as an integral part of new development schemes through S106 contributions.

Recommendations

2.40 This section has provided an update on the categories of infrastructure and their various funding sources, identifying those that will fall, wholly or partly, within the remit of CIL and those that will be funded by other sources.

Draft Regulation 123 List

2.41 It is subsequently recommended that the infrastructure categories identified below are eligible for CIL funding (wholly or partly) and included in the Draft Regulation 123 list which will be published alongside the Draft Charging Schedule.

Physical Infrastructure:

- Sustainable transport improvements (including sustainable transport, walking/cycling and strategic highway improvements)
- Public realm/ town centre enhancements
- Broadband (upgrade/provision)
- Strategic flood defences
- Recycling and waste facility enhancements

Social and Community Infrastructure:

- Education
- Community facilities
- Sport and recreation facilities

Green infrastructure:

- Strategic green infrastructure
- 2.42 The CIL Regulations do not prevent the Council spending CIL funding on categories of infrastructure that have not been identified at this stage provided they are subsequently added to the Reg. 123 List, following a consultation process. Similarly, the identification of

schemes proposed for the Draft Reg 123 List at this stage does not necessarily mean that they will be included in the first published Reg 123 List – they are dependent on public consultation and circumstances at the time of the Examination.

Exclusions from the Draft Regulation 123 List

- 2.43 It is recommended that the following types of infrastructure will be excluded from the Draft Reg 123 List and will be funded through S106 planning obligations where they meet the statutory tests set out in CIL Regulation 122:
 - Affordable housing
 - On-site play provision
 - Site specific biodiversity mitigation and enhancement
 - Site specific green infrastructure
 - Site specific infrastructure requirements necessary to overcome obstacles to the development of a site, including the requirements set out in LDP site allocation policies SAH1 to SAH6.

3 CIL Eligible Infrastructure Schemes

- 3.1 This section provides an updated indicative list of infrastructure schemes, which potentially could be delivered within the Regulation 123 List categories, that would support development proposed in the Monmouthshire LDP and which could be funded, wholly or partly, through CIL. Further detail is also provided on the costs and available funding associated with the schemes which assists in demonstrating an aggregate funding gap for infrastructure across the County to support the implementation of CIL. Infrastructure schemes that fall outside the remit of CIL are not included in this table but are detailed in the 2013 IP which should be referred to accordingly.
- 3.2 The infrastructure schemes identified are based on a variety of sources, including:
 - MCC Infrastructure Plan (2013)
 - Council and infrastructure provider service plans / strategies, including the Council's Whole Place Plans
 - Informal consultation with Council departments
- 3.3 For each infrastructure scheme, the draft list identifies the relevant infrastructure type, area/settlement, estimated timing/phasing, cost estimates, delivery/funding sources, available funding and funding gap where possible. CIL can be used to partly fund the schemes listed meaning that it can be used in combination with other funding sources to deliver relevant schemes.
- 3.4 The infrastructure requirements set out are based on the best available evidence and are as comprehensive as possible. However, it should not be read as an exhaustive list. There will inevitably be more changes to the infrastructure list as it is an evolving document it will be reviewed /revised regularly to ensure that it includes the most up to date information. There remains some weaknesses in the information provided where some detailed information on infrastructure costs and available funding has not been readily available. As such, identified costs and available funding are based on the best available information at the time of preparation. As the date of delivery of the infrastructure schemes progress it is expected that document will be refined with more robust cost and funding estimates.
- 3.5 As previously stated, whilst it is possible to categorise the infrastructure, it is not considered appropriate to suggest that some types of infrastructure are more important than others as all are required to make the successful communities that the Council seeks. However, the Council recognises that whilst it may wish to secure the delivery of all infrastructure items, prioritisation may be required

depending on the availability of public and private sector funding sources and service priorities at that time. These priorities are likely to change over time as and when funding sources are available.

Table 1: Draft Infrastructure Schemes Eligible for CIL Funding (November 2015)

Infrastructure Category	Area	Infrastructure Scheme	Timing/ Phasing	Estimated Cost	Delivery/ Funding Sources	Available Funding	Estimated Potential Funding Gap
PHYSICAL INFR	ASTRUCTURE			·			
Transport							
Public Transport	Abergavenny	Abergavenny rail station DDA footbridge	From 2016/2017	£1,750,000	Potentially WG Metro ⁴ , DfT AfA ⁵	None. Potentially all	£1,750,000
Public Transport	Abergavenny	Abergavenny rail station car parking extension	From 2016/2017	£1,550,000	None secured. Potentially WG Metro	None. Potentially up to £1.395m	£1,550,000
Public Consport	Abergavenny	Abergavenny rail station facilities improvements	From 2016/2017	£360,000	None secured. Potentially WG Metro	None. Potentially £324,000	£360,000
Public Densport	Abergavenny	Abergavenny bus station interchange	From 2016/2017	£540,000	None secured. Potentially WG Metro	None. Potentially up to £486,000	£540,000
Ruplic Transport	Abergavenny	Abergavenny bus station improvement	From 2017/2018	£500,000	Potentially WG Metro, MCC Estates	None. Potentially up to 90%	£500,000
Public Transport	Chepstow	Chepstow rail station DDA footbridge	From 2016/2017	£1,750,000	None secured. Potentially WG Metro, DfT AfA	None. Potentially all.	£1,750,000
Public Transport	Chepstow	Chepstow rail station car parking extension	From 2016/2017	£1,500,000	None secured. Potentially WG Metro	None. Potentially up to £1.35m	£1,500,000
Public Transport	Chepstow	Chepstow rail station facilities improvements	From 2016/2017	£550,000	None secured. Potentially WG Metro	None. Potentially up to £495,000	£550,000
Public Transport	Chepstow	Chepstow rail station bus interchange	From 2017/2018	£511,000	None secured. Potentially WG Metro	None. Potentially up to £460,000	£511,000

⁴ Welsh Government Metro Programme

⁵ Department for Transport Access for All funding

Infrastructure Category	Area	Infrastructure Scheme	Timing/ Phasing	Estimated Cost	Delivery/ Funding Sources	Available Funding	Estimated Potential Funding Gap
Public Transport	Chepstow	Chepstow rail station access improvements	From 2016/2017	£27,000	None secured. Potentially WG Metro, WG LTF ⁶	None. Potentially up to £24,300	£27,000
Public Transport	Chepstow	Chepstow park and share and coach stop	From 2017/2018	£200,000	Potentially WG LTF	None. Potentially up to 90%	£200,000
Public Transport	Monmouth	Monmouth coach stop	From 2016/2017	£100,000	Potentially WG Metro, TrawsCymru	None. Potentially up to 90%	£100,000
Public Transport	Monmouth	Monmouth bus station improvement	From 2017/2018	£100,000	Potentially WG Metro, TrawsCymru	None. Potentially up to 90%	£100,000
Public Transport	Severnside	Severn Tunnel Junction rail station car parking extension	2016	£50,000	None secured. Potentially WG Metro, GWR CCIF ⁷	None. Potentially all.	£50,000
Rypolic Gensport	Severnside	Severn Tunnel Junction rail station further car parking extension	From 2017/2018	£3,300,000	Potentially WG Metro	None. Potentially all.	£3,300,000
P vo blic T XX nsport	Severnside	Severn Tunnel Junction rail station facilities improvements	From 2016/2017	£45,000	None secured. Potentially WG Metro, GWR CCIF	None. Potentially up to £41,500	£45,000
Public Transport	Severnside	Severn Tunnel Junction rail station footbridge extension	From 2016/2017	£500,000	Potentially WG Metro, GWR CCIF	None. Potentially all	£500,000
Public Transport	Severnside	Severn Tunnel Junction rail station active travel access	From 2016/2017	£700,000	None secured. Potentially WG Metro, WG LTF, GWR CCIF	None. Potentially up to £630,000	£700,000
Public Transport	Severnside	Magor & Undy new rail station	From 2016/2017	£2,500,000	None secured. Potentially WG Metro, DfT new station fund	None. Potentially up to 90%.	£2,500,000
Public Transport	Severnside	Caldicot rail station improvements	From 2017/2018	£200,000	None secured. Potentially WG Metro.	None. Potentially up to 90%	£200,000
Public Transport	Chepstow/ Severnside	Chepstow/Caldicot – Newport bus corridor improvement	From 2016/2017	£500,000	Potentially WG Metro, BSSG ⁸	None. Potentially up to 90%	£500,000

⁶ Welsh Government Local Transport
 ⁷ Great Western Railway Customer and Communities Improvement Fund

Infrastructure Category	Area	Infrastructure Scheme	Timing/ Phasing	Estimated Cost	Delivery/ Funding Sources	Available Funding	Estimated Potential Funding Gap
Public Transport	County-wide	Bus stop and information improvements	From 2016/2017	£200,000	Potentially WG Metro	None. Potentially up to 90%	£200,000
Public Transport	County-wide	Rail-bus link services	From 2016/2017	£1,000,000	Potentially WG Metro, BSSG	None. Potentially up to 90%	£1,000,000
Public Transport	County-wide	TrawsCymru Extensions	From 2016/2017	£1,500,000	Potentially WG Traws Cymru programme	None. Potentially up to 100%	£1,500,000
Public Transport	County-wide	Local bus service enhancement	2016-2021	£6,000,000	BSSG, MCC	Approx. £600k p.a.	£3,000,000
Public Transport	County-wide	Flexible bus services (Grass Routes extension)	2016-2021	£1,000,000	BSSG, MCC	Approx. £100k p.a.	£500,000
Walking & Cygling	Abergavenny	Active Travel Bridge Abergavenny and Llanfoist	2015-2017	£888,000	WG LTF	£85,000 to date. Potentially up to £800,000	£803,000
တ္တာ ကြားlking & လူcling	Abergavenny	Abergavenny Active Travel Network	From 2016/2017	£500,000	Potentially WG LTF	None. Potentially up to 90%	£500,000
King & Cydling	Chepstow	Chepstow Active Travel Network	From 2016/2017	£500,000	Potentially WG LTF	None. Potentially up to 90%	£500,000
Walking & Cycling	Llanfoist	Upgrade of routes from Llanfoist school to provide health walks and education facility for all	Tbc	£8,000	MCC	None secured	£8,000
Walking & Cycling	Monmouth	Monmouth Active Travel Network	From 2016/2017	£1,250,000	Potentially WG LTF	None. Potentially up to 90%	£1,250,000
Walking & Cycling	Monmouth	Walking and cycling route improvements – Monmouth Link Connect	2011 onwards – scheme has started but still requires	£2,400,000	Sustrans, Big Lottery funding	None secure to date	£2,400,000

⁸ Welsh Government Bus Services Support Grant

Infrastructure Category	Area	Infrastructure Scheme	Timing/ Phasing	Estimated Cost	Delivery/ Funding Sources	Available Funding	Estimated Potential Funding Gap
			significant funding to complete				
Walking & Cycling	Monmouth	Refurbishment of Redbrook Railway bridge to accommodate Wye Valley Walk and Cycleway	Subject to detailed feasibility study	£700,000	MCC & GCC and potentially Sustrans/ developer funded	None secured	£700,000
Walking & Cycling	Monmouth	Wye Valley Walk. Engineering assessments have been completed on river erosion/ land slips	Tbc	£23,925 site investigations £5,500 design	MCC	None secured	£29,425
Walking &	Severnside	Caldicot Active Travel Network	From 2016/2017	£500,000	Potentially WG LTF	None. Potentially up to 90%	£500,000
₩alking & œling	Severnside	Magor & Undy to Rogiet footpath	From 2016/2017	£480,000	None secured. Potentially WG LTF, WG SRIC ⁹	None. Potentially up to £432,000	£480,000
Walking & Cycling	Severnside	Magor & Undy Active Travel Network	From 2016/2017	£250,000	Potentially WG LTF	None. Potentially up to 90%	£250,000
Walking & Cycling	Severnside	New cycle route along the B4245	Subject to detailed feasibility study	£100,000	MCC, Sustrans and potentially developer funded	None Secured	£100,000
Walking & Cycling	Severnside	Improvements to signage to and from Wales Coast Path from all Severnside towns	Tbc	£20,000	Тbс	None secured	£20,000
Walking & Cycling	Severnside	Reuse of MoD railway line to provide a new greenway linking Caldicot and Caerwent	Subject to detailed feasibility study	£500,000 subject to detailed	MCC, Sustrans and potentially developer funded	None secured	£500,000

⁹ Welsh Government Safe Routes in Communities Grant

Infrastructure Category	Area	Infrastructure Scheme	Timing/ Phasing	Estimated Cost	Delivery/ Funding Sources	Available Funding	Estimated Potential Funding Gap
				design and additional costs of A48(M) overbridge			
Walking & Cycling	Usk	Usk Active Travel Network	From 2016/2017	£1,250,000	Potentially WG LTF	None. Potentially up to 90%	£1,250,000
Walking & Cycling	County-wide	Various schemes relating to access improvements/ upgrades to walking and cycling routes and PRoW ¹⁰	2012-2021	£2,500,000+	Tbc	Tbc	£2,500,000+
Highway Inprovements O Highway	Abergavenny	Abergavenny traffic relief, environmental and road safety improvements	Тbс	Tbc	Potentially WG LTF, trunk road capital programme	Tbc	Tbc
Highway	Chepstow	Chepstow A48/A466 (High Beech)	Tbc	Tbc	Potentially WG LTF, trunk road capital programme	Тbс	Tbc
Kighway Improvements	Chepstow	Chepstow traffic relief, environmental and road safety improvements	Тbс	Tbc	Potentially WG LTF, trunk road capital programme	Тbс	Tbc
Highway Improvements	Monmouth	Monmouth Wye Bridge improvements	2015-2018	£1,300,000	WG LTF	£90,000 to date. Potentially up to £1,170,000	£1,210,000
Highway & Pedestrian Improvements	Penperlleni/ Llanellen	A4042 traffic relief and pedestrian improvements	Tbc	Tbc	Potentially WG LTF, trunk road capital programme	Тbс	Tbc
Highways	Severnside	Severn Tunnel Junction station new access road	From 2017/2018	£25,300,000	Potentially WG M4 enhancement scheme	None. Potentially all	£25,300,000

¹⁰ Details of additional walking & cycling schemes that could be included under this theme and which are yet to be costed are set out in Appendix B Additional Potential CIL Eligible Infrastructure Schemes.

Infrastructure Category	Area	Infrastructure Scheme	Timing/ Phasing	Estimated Cost	Delivery/ Funding Sources	Available Funding	Estimated Potential Funding Gap
Highway Improvements	Usk	Usk traffic relief, environmental and road safety improvements	Тbс	Tbc	Potentially WG LTF	Tbc	Тbс
Highway Improvements	County-wide	Road safety capital schemes	From 2016/2017	£300,000	Potentially WG RS ¹¹	None. Potentially up to 90%	£300,000
Highway Improvements	County-wide	20mph zones across Monmouthshire	From 2015/2016	Tbc	Тbс	Tbc	Tbc
Sustainable Transport	County-wide	Development and implementation of travel plans	From 2016/2017	£500,000	None	None	£500,000
Page 290					Transport Identified	Potential Funding Gap	£37,233,425 (excluding Severn Tunnel Junction Station new access road ¹²) £62,533,425 (including Severn Tunnel Junction Station new access road)
Public Realm/T	own Centres						
Public Realm	Abergavenny	Street furniture and planters	2015-2016	Subject to further feasibility and cost assessment	MCC in partnership with Team Abergavenny	Tbc	Tbc
Public Realm	Abergavenny	Signage through interlinking routes to railway, bus station and car parks	2015-2017	Subject to further feasibility and	MCC in partnership with Team Abergavenny	Tbc	Tbc

¹¹ Welsh Government Road Safety Grant

¹² This highway improvement could potentially be delivered through WG M4 Enhancement Scheme

Infrastructure Category	Area	Infrastructure Scheme	Timing/ Phasing	Estimated Cost	Delivery/ Funding Sources	Available Funding	Estimated Potential Funding Gap
				cost assessment			
Public Realm	Monmouth	Monnow Street improvement to pedestrian environment and streetscape	Tbc	Tbc	Tbc	Tbc	Tbc
Public Realm	Monmouth	Gateway Monmouth Project – environmental improvements to riverside environment/ hardscaping adjacent to Monnow Bridge & Gate	2017-2020	£2,500,000 (£50,000 secured from S106 funding)	Partners to be identified for community delivery	£50,000	£2,450,000
P Abblic Realm O C 2	Severnside: Caldicot	Vision Document and Development Plan for Caldicot Town Centre	2016-2020	Costs subject to outputs identified in the Visioning Report/Devel- opment Plan	Caldicot Town Team	Tbc	Tbc
Public Realm	Severnside: Caldicot	Caldicot Linkage Scheme – creating an attractive and accessible link between Asda and town centre	2016-2017	£250,000 (£200,000 secured from Section 106 funding)	MCC in partnership with Caldicot Town Team	£200,000	£50,000
Public Realm	Severnside: Caldicot	'Creative Bubble Project' – improving occupancy and presentation of vacant shops in the town centre	2016-2017	Costs subject to feasibility assessment	Caldicot Town Team	Tbc	Tbc
Public Realm	Severnside: Caldicot	'This is Caldicot' Project – improvements to town centre signage	2016-2017	Costs subject to feasibility assessment	Caldicot Town Team	Тbс	Tbc
Public Realm	Severnside: Caldicot	Development of digital trails linking town centre with	2015-2016	Tbc - funded by WG super	Caldicot Town Team	Tbc	Тbс

Infrastructure Category	Area	Infrastructure Scheme	Timing/ Phasing	Estimated Cost	Delivery/ Funding Sources	Available Funding	Estimated Potential Funding Gap
		tourism routes		connected cities and existing S106			
					Public Realm Identified	Potential Funding Gap	£2,500,000
Broadband							
Broadband	County-wide	Enhance access to superfast broadband across the County and to allow progression of key projects e.g. Super- connected Cities.	2013 onwards	Tbc	WG, BT and private providers and MCC?	Tbc	Tbc
ac	ł			1	Broadband Identified	Potential Funding Gap	Тbс
D Strategic Flood	Defence						
D Strategic Flood S Strategic Flood Defence	Severnside: Portskewett	Blackrock coastal protection blockwork, west and east of Blackrock Picnic Site	Tbc	Initial engineering feasibility study carried out in 2015 but needs further consideration of options and costs. Initial options vary from £0.1m to £1m+	MCC	None secured	£1,000,000

Infrastructure Category	Area	Infrastructure Scheme	Timing/ Phasing	Estimated Cost	Delivery/ Funding Sources	Available Funding	Estimated Potential Funding Gap
				Strate	gic Flood Defence Identified	Potential Funding Gap	£1,000,000
Recycling and V	Vaste						
Recycling and Waste	Monmouth	Monmouth Community Amenity site upgrade	Tbc	Indicative costs are £1.5- £2m if built and run by the Council.	Tbc	None secured	£2,000,000
				Rec	cycling and Waste Identified	Potential Funding Gap	£2,000,000
SOCIAL AND CO	MMUNITY INFRAS	TRUCTURE					
Education							
age Boucation	County-wide	Redevelopment/ refurbishment of existing schools to provide a Community Campus in Abergavenny, Chepstow and Monmouth	Тbс	Тbс	Awaiting confirmation from MCC Education	Tbc	Tbc
Education	Severnside – Caldicot	Redevelopment/ refurbishment of existing school to provide a Community Campus	2013-2016	Тbс	Awaiting confirmation from MCC Education	Tbc	Tbc
Education	Potentially Monmouthshire	New Welsh medium School required in the south east Wales area – joint provision with Torfaen, Newport and Blaenau Gwent.	Tbc	Tbc	Awaiting confirmation from MCC Education	Тbс	Тbс
Education	County-wide	Refurbishment/ redevelopment of the	Tbc		Awaiting confirmation from MCC Education	Тbс	Tbc

Infrastructure Category	Area	Infrastructure Scheme	Timing/ Phasing	Estimated Cost	Delivery/ Funding Sources	Available Funding	Estimated Potential Funding Gap
P		 following primary schools: Castle Park PS Caldicot Goytre Fawr PS Thornwell PS Phase II Chepstow Ysgol Gymraeg Y Ffin PS Caldicot Llanfair Kilgeddin Voluntary Aided PS Llanvihangel Crucourney PS 					
age					Education Identified	Potential Funding Gap	Tbc
ဖုတ္တmmunity Fac	ilities						
94 Community Facilities	Abergavenny	Abergavenny Community Centre, Park Street – Centre for Wellbeing, Creativity and Community Self-Reliance	2015-2017	£350,000	Abergavenny Community Trust	None secured	£350,000
Community Facilities	Chepstow	Conversion of Old Board School, Bridge Street into a Community Enterprise Hub	Tbc	£650,000	Chepstow and District Mencap Society	None secured	£650,000
Community Facilities	Raglan	New Village Hall	2016-2017	£950,000	Part Lottery funding (50%)	£475,000	£475,000
Community Facilities	Severnside: Magor/Undy	New Village Hall (3 Fields Site)	Tbc	£2,300,000	Community to source funding	None secured	£2,300,000
				Со	mmunity Facilities Identified	Potential Funding Gap	£3,775,000
Sport and Recre	ation						
Sport &	Abergavenny	New 3G pitch for north	2017/2018	£750,000	Part of national 3G	Potentially £250,000	£750,000

Infrastructure Category	Area	Infrastructure Scheme	Timing/ Phasing	Estimated Cost	Delivery/ Funding Sources	Available Funding	Estimated Potential Funding Gap
Recreation		Monmouthshire (location to be agreed but preferred site is Abergavenny)			strategy – possible external grant £250,000 from Collaboration Group		
Sport & Recreation	Abergavenny	Changing rooms for new 3G pitch	2017/2018	£350,000	Location to be agreed with 21 st Century Schools	None secured	£350,000
Sport & Recreation	Abergavenny	Install 3G surface on half of MUGA at Abergavenny leisure centre	2017/2018	£50,000	To be procured as part of same contract for similar provision at Monmouth Leisure Centre	None secured	£50,000
Sport & R eg reation <u>ດ</u> ດ	Abergavenny	Bailey Park - Multi Use Games Area on part of old tennis courts	Subject to funding being available	£100,000	Potential for Big Lottery funding as part of Abergavenny Green Spaces bid via Town Team/Town Council	None secured	£100,000
က Sort & Recreation	Abergavenny	Bailey Park - Extended play area for older youngsters on part of old tennis courts	Subject to funding being available	£50,000	Potential for Big Lottery funding as part of Abergavenny Green Spaces bid via Town Team/Town Council	None secured	£50,000
Sport & Recreation	Abergavenny	Bailey Park - Repair and replacement of perimeter railings and gates	2018/2019	£50,000	£10,000 contribution available from cattle market development	Potentially £10,000	£40,000
Sport & Recreation	Abergavenny	Bailey Park - New replacement pavilion	Subject to feasibility study	£500,000	Potential for Big Lottery funding as part of Abergavenny Green Spaces bid via Town Team/Town Council	None secured	£500,000
Sport & Recreation	Abergavenny	Bailey Park enhancements – new bins, benches, seating,	20015-2017	Subject to further	Team Abergavenny	Тbс	Tbc

Infrastructure Category	Area	Infrastructure Scheme	Timing/ Phasing	Estimated Cost	Delivery/ Funding Sources	Available Funding	Estimated Potential Funding Gap
		path resurfacing, interpretation boards		feasibility and cost assessment			
Sport & Recreation	Abergavenny	Linda Vista Gardens – various enhancements including signage, benches, gates, footpaths; renovation of machine store; refurbishment of toilet block	2015-2017	Subject to further feasibility and cost assessment	Team Abergavenny	Тbс	Tbc
Sport & Recreation O O	Chepstow	Install 3G surface on half of MUGA at Chepstow Leisure Centre	When funding is available	£50,000	To be procured as part of same contract for similar provision at Caldicot Leisure Centre	None secured	£50,000
Wrt & Forceation	Llanfoist	Provision of regional off-road cycling centre	2017/2018	£950,000	Potential grant funding of £250,000 from Welsh Cycling	Potentially £250,000	£950,000
Sport & Recreation	Monmouth	Enhancements to new swimming pool at Monmouth Leisure Centre	2018/2019	£5,168,000	To be delivered as part of provision of new school on site of current Monmouth Comprehensive School. £4m funding confirmed from WG	£4m	Tbc
Sport & Recreation	Monmouth	Install 3G surface on half of MUGA at Monmouth Leisure Centre	2018/2019	£50,000	To be procured as part of same contract for similar provision at Abergavenny Leisure Centre	None secured	£50,000
Sport & Recreation	Severnside: Caldicot	Construct new changing rooms to service the outdoor sports facilities on the	2018/2019 depends on outcome of	£350,000	Severnside 3G pitch is a regional facility for the whole of south	None secured	£350,000

Infrastructure Category	Area	Infrastructure Scheme	Timing/ Phasing	Estimated Cost	Delivery/ Funding Sources	Available Funding	Estimated Potential Funding Gap
		School/Leisure Centre site in Caldicot	the feasibility study and planning permission		Monmouthshire. The proposed new changing rooms need to be delivered linked to the delivery of the new Caldicot School project.		
Sport & Recreation	Severnside: Caldicot	Install 3G surface on half of MUGA at Caldicot Leisure Centre	2018/2019	£50,000	To be procured as part of same contract for similar provision at Chepstow Leisure Centre	None secured	£50,000
Sport & Rucreation CO CO	Severnside: Caldicot	Spine Footpath – upgrade play area to meet current standards	Subject to consultation on play needs in the area	£100,000	MCC funded	None secured	£100,000
N Sport & Recreation	Severnside: Caldicot	Secure plots in Caldicot and wider Severnside area to develop incredible edibles scheme	2015	Tbc	Caldicot Town Team	Tbc	Tbc
Sport & Recreation	County-wide	Leisure Centre facilities upgrade – Abergavenny, Caldicot, Chepstow and Monmouth leisure centres	Тbс	£300,000	MCC	None secured	£300,000
				Sp	ort and Recreation Identified	Potential Funding Gap	£3,690,000
GREEN INFRAST	TRUCTURE						
Green Infrastructure	Abergavenny	Castle Meadows – extend the existing managed greenspace to Ysbytty Fields to improve linkage to Llanfoist	2012-2021	Subject to detailed feasibility study	MCC and potentially developer funded	Тbс	Tbc

Infrastructure Category	Area	Infrastructure Scheme	Timing/ Phasing	Estimated Cost	Delivery/ Funding Sources	Available Funding	Estimated Potential Funding Gap
Green Infrastructure	Abergavenny	Castle Meadows – renewal of river bank protection near Llanfoist bridge with green engineered scheme	2012-2021	£60,000 (subject to detailed assessment)	MCC and potentially developer funded. Potential to link with NRW fish pass project at Llanfoist bridge	None secured	£60,000
Green Infrastructure	Abergavenny	Castle Meadows – enhancing access route from Castle Street including new walkway and rebuilding of retaining wall	2016-2021	£50,000 (subject to detailed assessment)	MCC and potentially developer funded	None secured	£50,000
D Geen Rastructure	Abergavenny	Castle Meadows – delivery of Interpretation Strategy	2016-2021	£50,000	MCC and Friends of Castle Meadows and potentially developer funded	None secured	£50,000
Green Infrastructure	Abergavenny	Castle Meadows – creation of sculpture, path repairs	2015-2017	Subject to further feasibility and cost assessment	Team Abergavenny	Тbс	Tbc
Green Infrastructure	Severnside: Caldicot	Caldicot Castle and Country Park: Reconfiguration of site access and car parking; Improving the play and activity offer;new product opportunities to extend the destination appeal of the castle and country park; optimise the environmental assets of the park	Subject to action plan	Reconfiguratio n of site access and car parking technical appraisal £20,000, implementatio n costs unknown; £750,000	Potential funding applications to the Heritage Lottery Fund and CADW	None secured	£770,000

Infrastructure Category	Area	Infrastructure Scheme	Timing/ Phasing	Estimated Cost	Delivery/ Funding Sources	Available Funding	Estimated Potential Funding Gap
Green Infrastructure	Severnside/ Chepstow	Wales Coast Path Interpretation	Tbc	Phase 2 excluding costs of sourcing artefacts £30- 40,000	Тbс	None secured	£40,000
Green Infrastructure	Whitebrook	Whitebrook Byway	Тbс	£70-80,000	мсс	None secured	£80,000
D Geen Frastructure	County-wide: Abergavenny, Chepstow, Monmouth, Severnside	Seek opportunities to address deficiencies in open space	Ongoing	Subject to detailed feasibility study	MCC and potentially developer funded	Tbc	Тbс
Green Infrastructure	County-wide: Abergavenny, Chepstow, Monmouth, Severnside	Development of Action Plan & interpretation of countryside access and wider GI issues showing opportunities for walking and enhanced environment by provision of interpretive materials around routes, improved biodiversity connectivity, opportunities linked to open space and amenity mitigation where required.	Subject to detailed action plan	£100,000 (£25,000 per settlement) plus £20,000 (£5,000 action plan per settlement)	MCC	None secured	£120,000
Green Infrastructure	County-wide: Abergavenny,	Delivery of Action Plan	Tbc	£80,000 (£20,000 per	MCC and developer funded	None secured	£80,000

Infrastructure Category	Area	Infrastructure Scheme	Timing/ Phasing	Estimated Cost	Delivery/ Funding Sources	Available Funding	Estimated Potential Funding Gap
	Chepstow, Monmouth, Severnside	projects encompassing GI benefits including biodiversity connectivity and enhancements, place making, and open space benefits and circular routes around towns and villages linking to health tourism and heritage.		settlement)			
ာ လွှဲeen ကြာrastructure ယ	County-wide	New/enhanced access to natural greenspace and various GI opportunities across the County ¹³	Tbc	Tbc	Tbc	Tbc	Tbc
300				Gre	en Infrastructure Identified	Potential Funding Gap	£1,250,000
					Total Identified	Potential Funding Gap	£51,448,425 (excluding Severn Tunnel Junction station new access road) £76,748,425 (including Severn Tunnel Junction station new access road)

¹³ Details of additional green infrastructure schemes that could be included under this theme and which are yet to be costed are set out in Appendix B Additional Potential CIL Eligible Infrastructure Schemes

4 Conclusion

4.1 The total identified estimated infrastructure funding gap is currently £52,973,425 (excluding the Severn Tunnel Junction station new access road¹⁴)/ £78,273,425 (including the Severn Tunnel Junction station new access road). This is a significant amount and clearly exceeds the amount of CIL revenue projected to be generated during the Plan period. The costs associated with certain schemes, including education and broadband, are yet to be determined meaning that this figure is likely to rise further. However, it is also recognised that as more detailed cost information and available funding sources are confirmed it may be that the total funding gap is reduced. As previously stated, the Infrastructure Plan is an evolving document and will be regularly reviewed/revised as more up-to-date cost information becomes available.

¹⁴ This highway improvement could potentially be delivered through WG M4 Enhancement Scheme

APPENDIX A

Overview of CIL Eligible Infrastructure

Infrastructure Category	CIL Eligible	Notes		
Physical Infrastructure	•			
Improved Public Transport		It is not expected that such infrastructure schemes will be entirely funded through CIL, however, it is considered that CIL could be		
Bus service and network	\checkmark	one of the funding mechanisms to deliver such schemes.		
Rail service and network	\checkmark			
Walking and Cycling	\checkmark			
Highway Improvements	~	It is not expected that such infrastructure schemes will be entirely funded through CIL, however, it is considered that CIL could be one of the funding mechanisms to deliver such schemes. S106 contributions will continue to be used where local transport infrastructure is necessary to remove site specific obstacles to planned development e.g. access improvements		
Utilities		Utility companies have a duty to provide/fund strategic		
Surface water and flood risk mitigation	X	infrastructure to serve new development and as such the funding of improvements to utilities will not be dependent on CIL funding.		
Energy – electricity and gas	X	The exception to this is the provision of broadband - given that its provision is heavily reliant on a sufficient customer base and it is of		
Water resources – potable water and sewerage treatment	X	strategic importance to the County's economy, it is considered		
Telecommunications – Mobile operators	X	appropriate to use CIL funding towards the provision of broadband.		
Telecommunications – Broadband	\checkmark			

Strategic Flood Defences	\checkmark	
Household Waste and Recycling	✓	
Public Realm/Town Centre Improvements	✓	
Social and Community Infrastructure		
Education	\checkmark	In view of the need to 'pool' contributions, it is considered that CIL funding could be used alongside other funding sources to fund education provision in Monmouthshire.
Health Care	X	As primary and acute health care is funded from various sources (e.g. third party development, WG grant) it is not anticipated that such infrastructure will be eligible for CIL funding.
Emergency Services	x	Emergency service facilities are provided by the relevant bodies and as such is it not anticipated that these facilities will be eligible for CIL funding.
Crematoria and Burial Grounds	\checkmark	
Community Centres/Village Halls	✓	
Sport and Leisure facilities	~	Given the strategic nature of sport/leisure facilities and the need to 'pool' any contributions, it is considered that CIL funding could be used to contribute towards such provision. However, on-site provision needed as an integral part of new development schemes (e.g. on-site play) will continue to be funded through S106 contributions.
Green Infrastructure		
Strategic Green Infrastructure	~	Given the strategic nature of much GI and the need to 'pool' any contributions, it is considered that CIL funding could be used to contribute towards such provision. However, the provision of adequate on-site GI should continue to be provided by the developer as an integral part of new development schemes.

APPENDIX B

Additional Potential CIL Eligible Walking/Cycling and Green Infrastructure Schemes

Infrastructure Category	Area	Infrastructure Scheme	Timing/ Phasing	Estimated Cost	Delivery/ Funding Sources	Available Funding	Estimated Potential Funding Gap
PHYSICAL INFR/	ASTRUCTURE						
Transport							
Walking & Cycling	Chepstow	Access improvements to the River Wye	Tbc	Tbc	MCC, developer funded	Tbc	Tbc
P QValking & ©ycling Q	Chepstow	Improvements to WVW Piercefield Furniture	Tbc	Tbc	мсс	Tbc	Tbc
304 Walking & Cycling	Abergavenny/ Llanfoist	Access improvements between Abergavenny/ Llanfoist and the BIWHS	Subject to feasibility study	Subject to feasibility study	MCC and potentially developer funded	Тbс	Tbc
Walking & Cycling	Monmouth	Walking and horse riding access improvements on the PRoW network	Subject to action plan	Subject to action plan	MCC and potentially developer funded	Tbc	Tbc
Walking & Cycling	Monmouth	Wyesham to Redbrook cycleway	Subject to detailed feasibility assessment	Subject to detailed feasibility assessment	Sustrans /developer funded	Tbc	Tbc
Walking & Cycling	Monmouth	Improvements to footpath furniture and signage from Wonastow Road to Kings Wood	Tbc	Тbс	MCC assessment required from CAMS	Tbc	Tbc

Infrastructure Category	Area	Infrastructure Scheme	Timing/ Phasing	Estimated Cost	Delivery/ Funding Sources	Available Funding	Estimated Potential Funding Gap
Walking & Cycling	Severnside	Access improvements to the PRoW network	Subject to detailed feasibility study	Subject to detailed feasibility study	MCC and potentially developer funded	Tbc	Тbс
Walking & Cycling	Severnside	Wales Coast Path improvements including links and circular paths and improvements to the Black Rock picnic site	Subject to action plan	Subject to action plan	Subject to action plan	Tbc	Тbс
Walking & -ອົycling ຊຸດ ອຸດ	Severnside	Potential for a route linking Sudbrook to Caldicot/Portskewett and Caldicot Greenway	Subject to detailed feasibility study	Subject to detailed feasibility study	MCC, Sustrans and potentially developer funded	Tbc	Tbc
Walking & Qycling	Usk	Usk to Mamhilad railway path – new shared use/ cycle route	Subject to detailed feasibility study	Subject to detailed feasibility study	MCC and potentially Sustrans	Tbc	Tbc
GREEN INFRAST	FRUCTURE						
Green Infrastructure	Abergavenny	Seek opportunities to open up access to currently inaccessible natural greenspaces	Subject to detailed feasibility study	Subject to detailed feasibility study	мсс	Tbc	Tbc
Green Infrastructure	Chepstow	New/enhanced accessible natural greenspace in the new development north of the motorway	Subject to detailed feasibility study	Subject to detailed feasibility study	MCC and potentially developer funded	Tbc	Тbс
Green infrastructure	Chepstow	New/enhanced accessible natural greenspace in the	Subject to detailed	Subject to detailed	MCC and potentially developer funded	Tbc	Tbc

Infrastructure Category	Area	Infrastructure Scheme	Timing/ Phasing	Estimated Cost	Delivery/ Funding Sources	Available Funding	Estimated Potential Funding Gap
		centre of Chepstow adjoining the River Wye	feasibility study	feasibility study			
Green Infrastructure	Monmouth	Provision of accessible natural greenspace to the north of the town/ provision of access to currently inaccessible natural greenspace	2014-2020	Subject to detailed feasibility study	MCC and potentially developer funded	Tbc	Тbс
Green Infrastructure	Severnside	Nedern Catchment Landscape Partnership Scheme	Subject to detailed feasibility study	Subject to detailed feasibility study	MCC, NRW	Тbс	Тbс
ည် Gereen Usfrastructure	Severnside: Magor	Provision of Tier 2 accessible natural greenspace to the east of Magor	Subject to detailed feasibility study	Subject to detailed feasibility study	MCC and potentially developer funded	Тbс	Tbc
Green Infrastructure	Severnside: Rogiet	Improvements to Rogiet Countryside Park	Subject to detailed feasibility study	Subject to detailed feasibility study	Not known	Tbc	Tbc
Green Infrastructure	Severnside	Gwent Shrill Carder Bee Habitat Project	Ongoing	Subject to detailed feasibility study	Gwent Wildlife Trust	Tbc	Тbс
Green Infrastructure	Severnside	Living Levels	Tbc	Tbc	RSPB, GWT, NRW	Tbc	Tbc
Green Infrastructure	Severnside: Sudbrook	Sudbrook habitat creation and management	Subject to detailed feasibility study	Subject to detailed feasibility study	MCC and potentially developer funded	Tbc	Tbc

Infrastructure Category	Area	Infrastructure Scheme	Timing/ Phasing	Estimated Cost	Delivery/ Funding Sources	Available Funding	Estimated Potential Funding Gap
Green Infrastructure	Tintern	Old Station Tintern, Abbey Tintern Furnace and Wire Works. A Management Plan is currently being developed for all three sites	Awaiting publication of plan	Awaiting publication of plan	Awaiting publication of plan	Tbc	Tbc
Green Infrastructure	Usk	Usk Island – improve access in association with the possible use of the adjacent redundant railway track and ex railway bridge over the River Usk which has been identified by Sustrans as a potential multi- purpose route	Subject to detailed feasibility study	Subject to detailed feasibility study	Tbc	Tbc	Tbc
ာ မြှေreen မြှfrastructure	Wye Valley AONB	Contribution to the delivery of actions within the AONB Management Plan	Subject to action plan	Subject to action plan	MCC, AONB Unit, landowners/managers	Tbc	Tbc
O Green Infrastructure	County-wide	Development of circular routes/links off the Offa's Dyke Path in and around key settlements/to key GI assets and community facilities	Subject to detailed feasibility study	Subject to detailed feasibility study	MCC, Sustrans and potentially developer funded	Tbc	Tbc
Green Infrastructure	County-wide	Development of circular routes/links off the Usk Valley Walk in and around key settlements/to key GI assets and community facilities	Subject to detailed feasibility study	Subject to detailed feasibility study	MCC, Sustrans and potentially developer funded	Tbc	Tbc
Green Infrastructure	County-wide	River restoration project including the Wye, Monnow, Trophy and Usk	Subject to detailed feasibility study	Subject to detailed feasibility study	MCC, AONB Unit, Canal and River Trust and potentially developer funded	Tbc	Tbc

Infrastructure Category	Area	Infrastructure Scheme	Timing/ Phasing	Estimated Cost	Delivery/ Funding Sources	Available Funding	Estimated Potential Funding Gap
Green Infrastructure	County-wide	Provision of new and/or enhancement to existing GI and access along river corridors (e.g. Redbrook bridge, Monmouthshire and Brecon Canal towpath improvements)	Subject to detailed feasibility study	Subject to detailed feasibility study	MCC, Canal and River Trust and potentially developer funded	Tbc	Tbc
Green Infrastructure	County-wide	Enhancements between water catchment areas	Subject to detailed feasibility study	Subject to detailed feasibility study	MCC, NRW and landowners/managers	Tbc	Tbc
Sereen Onfrastructure	County-wide	A and B Road Pollinator Project	Ongoing	Tbc	MCC, Wildlife Trust	Tbc	Tbc
308 Green Infrastructure	County-wide	Where appropriate, seek opportunities to enhance accessible natural greenspace provision, e.g. through provision of access to currently inaccessible natural greenspaces and/or improving management of existing sites to increase biodiversity value/'naturalness' (nb: County already generally well provided for in terms of accessible natural greenspace)	Subject to detailed feasibility study	Subject to detailed feasibility study	MCC, existing land owners/managers	Tbc	Tbc
Green Infrastructure	County-wide	GI provision/retrofitting in relation to existing or new road corridor (e.g. A40, M4)	Subject to detailed feasibility study	Subject to detailed feasibility study	MCC and Highways	Тbс	Tbc

Infrastructure Category	Area	Infrastructure Scheme	Timing/ Phasing	Estimated Cost	Delivery/ Funding Sources	Available Funding	Estimated Potential Funding Gap
Green Infrastructure	County-wide	Contribution towards the delivery of the PRoW Improvement Plan	Subject to Action Plan	Subject to Action Plan	MCC and potentially developer funded	Tbc	Tbc
Green Infrastructure	County-wide	Interpretation and Improved signage on and linking to three Castles Walk, Monnow Valley Walk, Usk Valley Walk	Tbc	Tbc	Tbc	Tbc	Tbc
Green Infrastructure	County-wide	Identification of least restrictive access routes in all major towns/villages and improvements to furniture from or near Doctors surgeries	Tbc	Tbc	Tbc	Tbc	Tbc

Page 309

This page is intentionally left blank



Future Generations Evaluation (includes Equalities and Sustainability Impact Assessments)

Name of the Officer completing the evaluation Martin Davies Phone no: 01633 644826 E-mail: martin.davies33@btinternet.com	Please give a brief description of the aims of the proposal The Local Development Plan (LDP), which was adopted on 27 February 2014, sets out the Council's vision and objectives for the development and use of land in Monmouthshire, together with the policies and proposals to implement them over the ten year period to 2021. Community Infrastructure Levy (CIL) is a levy that is is charged on new developments, to be used to support the funding of infrastructure that the community needs.
Dame of Service	The adoption of CIL, therefore, is a means of delivering the LDP. Date Future Generations Evaluation form completed
ପ୍ର Planning Policy ଦ	14/11/2015

1. Does your proposal deliver any of the well-being goals below? Please explain the impact (positive and negative) you expect, together with suggestions of how to mitigate negative impacts or better contribute to the goal.

Well Being Goal	How does the proposal contribute to this goal? (positive and negative)	What actions have been/will be taken to mitigate any negative impacts or better contribute to positive impacts?	
A prosperous WalesPositive: CIL funding can help contribute to the provision of infrastructure to support developme improve general prosperity and improve educati facilities.A prosperous WalesFositive: CIL funding can help contribute to the provision of infrastructure to support developme improve general prosperity and improve educati facilities.Positive: None. The CIL charge has been established following extensive viability testing to established following extensive viability testing to		Better contribute to positive impacts: Monitor the effectiveness of CIL spending on a regular basis and ensure it is subject to appropriate community consultation.	

Well Being Goal	How does the proposal contribute to this goal? (positive and negative)	What actions have been/will be taken to mitigate any negative impacts or better contribute to positive impacts?	
	ensure that the viability of development is not adversely affected.	Mitigate any negative impacts: Carry out regular review of land values and development costs to ensure viability of development not adversely affected.	
A resilient Wales Maintain and enhance biodiversity and ecosystems that support resilience and can adapt to change (e.g. climate change)	Positive: CIL funding can be used to finance schemes promoting Green Infrastructure, Biodiversity etc. Negative: None	Better contribute to positive impacts: Monitor the effectiveness of CIL spending on a regular basis and ensure it is subject to appropriate community consultation.	
Φ Δ Na healthier Wales People's physical and mental wellbeing is maximized and health impacts are understood	 Positive: CIL funding can be used to finance schemes promoting walking and cycling, thereby promoting healthy living. Negative: None 	Better contribute to positive impacts: Monitor the effectiveness of CIL spending on a regular basis and ensure it is subject to appropriate community consultation.	
A Wales of cohesive communities Communities are attractive, viable, safe and well connected	 Positive: CIL funding can be used to finance the infrastructure to promote sustainable communities, including community and social facilities, open space, public transport, walking and cycling connections etc. None: The CIL charge has been established following extensive viability testing to ensure that other LDP policies aimed at promoting community cohesiveness, particularly affordable housing are 	 Better contribute to positive impacts: Monitor the effectiveness of CIL spending on a regular basis and ensure it is subject to appropriate community consultation. Mitigate any negative impacts: Carry out regular review of land values and development costs to ensure viability of development (and hence ability to provide affordable housing) is not adversely affected. 	

Well Being Goal	How does the proposal contribute to this goal? (positive and negative)	What actions have been/will be taken to mitigate any negative impacts or better contribute to positive impacts?	
	not adversely affected,		
A globally responsible Wales Taking account of impact on global well-being when considering local social, economic and environmental wellbeing	 Positive: CIL supports the implementation of the LDP, the policies of which have been subject to a Sustainability Appraisal and Strategic Environmental Assessment to ensure that social, economic and environmental objectives are met, thereby contributing to sustainable development and global well-being. Negative: None 	Better contribute to positive impacts: Monitor the effectiveness of CIL spending on a regular basis and ensure that any LDP revision is subject to appropriate Sustainability Appraisal and Strategic Environmental Assessment testing.	
A Wales of vibrant culture and Friving Welsh language Ulture, heritage and Welsh language Pare promoted and protected. People Pare encouraged to do sport, art and Careation	Positive: CIL funding can be used to support community and sporting facilities. Negative: None	Better contribute to positive impacts: Monitor the effectiveness of CIL spending on a regular basis and ensure it is subject to appropriate community consultation.	
A more equal Wales People can fulfil their potential no matter what their background or circumstances	Positive: The LDP should bring positive benefits to all members of Monmouthshire's population through policies that seek to achieve the five main aims of the Welsh Spatial Plan, namely Building Sustainable Communities, Promoting a Sustainable Economy, Valuing our Environment, Achieving Sustainable Accessibility and Respecting Our Environment. All the policies of the plan have been subject to a Sustainability Appraisal that measures their performance against sustainability objectives, including such matters as providing equitable access to jobs, services and facilities, allowing all people to meet their housing	Better contribute to positive impacts and mitigation of negative impacts: Monitor the effectiveness of CIL spending on a regular basis and ensure it is subject to appropriate community consultation and equality and sustainability impact assessments.	

Well Being Goal	How does the proposal contribute to this goal? (positive and negative)	What actions have been/will be taken to mitigate any negative impacts or better contribute to positive impacts?
Page 314	 needs, protecting people from health risk and providing opportunities for healthy lifestyles, supporting all members of the community and promoting community cohesion. The adoption of CIL is a means of supporting and delivering the LDP. There are a number of exemptions to the CIL charge, including, for example, that is does not apply to affordable housing, development used for charitable purposes, self-build dwellings and residential annexes/extensions, so national legislation itself includes provision for measures that avoids a number of potential adverse impacts on groups with protected characteristics. Negative: Decisions on how to prioritise the spending of CIL receipts could potentially have implications for groups with protected characteristics but is the first step in establishing a CIL charging schedule. Spending decisions will need to be subject to separate EQIAs. 	

2. How has your proposal embedded and prioritised the sustainable governance principles in its development?

Sustainable Development	How does your proposal demonstrate you have met	
Principle	this principle?	principle?

Sustainable Development Principle		How does your proposal demonstrate you have met this principle?	What has been done to better to meet this principle?
Long-term	Balancing short term need with long term and planning for	The LDP covers the period 2011-21. CIL supports the implementation of the LDP. By its nature, therefore, it cannot look beyond the next five year period but the SA/SEA of the LDP would have ensured consideration of the impact on future generations.	Ensure that the LDP and its policies have been subject to SA/SEA.
Collaboration	Working together with other partners to deliver	The previous stage of the CIL process has been subject to a public consultation, targeted to those who are considered to have a specific interest in the topic but also including all town and community councils, notices in the press. Individuals and organisations currently on the LDP consultation data base have been given the opportunity to request to be notified of the CIL process should they wish.	Similar consultation will be carried out on the next stage of the process. Processes will be put in place to ensure community groups etc. will be consulted on how CIL money is spent.
315	Involving those with an interest and seeking their views	The previous stage of the CIL process has been subject to a public consultation, targeted to those who are considered to have a specific interest in the topic but that will also including all town and community councils, notices in the press. Individuals and organisations currently on the LDP consultation data base have been given the opportunity to request to be notified of the CIL process should they wish. The Development Industry, in particular, will be affected by the implementation of CIL and it has been consulted on the CIL charge and will be consulted on future stages, including the right to be heard at a public examination by an independent inspector.	Similar consultation will be carried out on the next stage of the process. Processes will be put in place to ensure community groups etc. will be consulted on how CIL money is spent.

	Development ciple	How does your proposal demon this principle	•	What has b	een done to better to meet this principle?
Prevention getting worse	Putting resources into preventing problems occurring or	N/A		N/A	
Integration	Positively impacting on people, economy and environment enefit all three	CIL supports the implementation of the subject to a Sustainability Assessmen impacts on Social, Economic and Env	t that balances the	been subject to a	mplementation of the LDP which has Sustainability Assessment that balances cial, Economic and Environmental
	• • •	ng to affect any people or groups of and any action you are taking below.		ted characteristi	ics? Please explain the impact, the
ග Protecte Characteri	ed pr	cribe any positive impacts your oposal has on the protected characteristic	Describe any neg your proposal protected cha	has on the	What has been/will be done to mitigate any negative impacts or better contribute to positive impacts?

	Describe any positive impacts your	Describe any negative impacts	What has been/will be done to
Protected	proposal has on the protected	your proposal has on the	mitigate any negative impacts or
Characteristics	characteristic	protected characteristic	better contribute to positive
			impacts?

Positive: The LDP should bring positive benefits to all members of Monmouthshire's population through policies that seek to achieve the five main aims of the Welsh Spatial Plan, namely Building Sustainable Communities, Promoting a Sustainable Economy, Valuing our Environment, Achieving Sustainable Accessibility and Respecting Our Environment. All the policies of the plan have been subject to a Sustainability Appraisal that measures their performance against sustainability objectives, including such matters as providing equitable access to jobs, services and facilities, allowing all people to meet their housing needs, protecting people from health risk and providing opportunities for healthy lifestyles, supporting all members of the community and promoting community cohesion. The adoption of CIL is a means of supporting and delivering the LDP. There are a number of exemptions to the CIL charge, including, for example, that is does not apply to affordable housing, development used for charitable purposes, self-build dwellings and residential annexes/extensions, so national legislation itself includes provision for measures that avoids a number of potential adverse impacts on groups with protected characteristics.

Negative: Decisions on how to prioritise the spending of CIL receipts could potentially have implications for groups with protected characteristics. The present stage of the process, however, does not seek to establish such priorities but is the first step in establishing a CIL charging schedule. Spending decisions will need to be subject to separate EQIAs.

Mitigation: Monitor the effectiveness of CIL spending on a regular basis and ensure it is subject to appropriate community consultation and equality and Gustainability impact assessments.

ω	
_	

τ

Age	See above	See above	See above	
Disability	See above	See above	See above	
Gender reassignment	See above	See above	See above	
Marriage or civil partnership	See above	See above	See above	
Race	See above	See above	See above	
Religion or Belief	See above	See above	See above	
Sex	See above	See above	See above	

Protected Characteristics	Describe any positive impacts your proposal has on the protected characteristic	Describe any negative impacts your proposal has on the protected characteristic	What has been/will be done to mitigate any negative impacts or better contribute to positive impacts?
Sexual Orientation	See above	See above	See above
Welsh Language	See above	See above	See above

4. Council has agreed the need to consider the impact its decisions has on important responsibilities of Corporate Parenting and safeguarding. Are your proposals going to affect either of these responsibilities? For more information please see the guidance http://hub/corporatedocs/Democratic%20Services/Safeguarding%20Guidance.docx and for more on Monmouthshire's Corporate Parenting Strategy see http://hub/corporatedocs/SitePages/Corporate%20Parenting%20Strategy.aspx

	Describe any positive impacts your proposal has on safeguarding and corporate parenting	Describe any negative impacts your proposal has on safeguarding and corporate parenting	What will you do/ have you done to mitigate any negative impacts or better contribute to positive impacts?
Safeguarding	N/A	N/A	
Corporate Parenting	N/A	N/A	

5. What evidence and data has informed the development of your proposal?

- Monmouthshire Local Development Plan 2011-2021
 This is the adopted development plan for Monmouthshire (excluding that part of the County within the Brecon Beacons National Park) which sets out the development framework for the County until 2021.
- Monmouthshire County Council CIL Viability Assessment Viability Evidence for Development of a Community Infrastructure Levy Charging Schedule (Three Dragons with Peter Brett Associates, July 2014)
 This is a comprehensive viability assessment which has provided the Council with evidence to inform the Preliminary Draft Charging Schedule.
 - Monmouthshire County Council CIL Viability Assessment Updated Viability Evidence for Development of a Community Infrastructure Levy Charging Schedule (Three Dragons, September 2015, Draft Report).
 - Monmouthshire County Council CIL Viability Assessment Addendum Update of Non-Residential Viability Assessment (Peter Brett, September 2015).
 - Monmouthshire Draft Infrastructure Plan (March 2013) This sets out the requirements, phasing and costs and funding of infrastructure necessary to support the delivery of the LDP. It lists the infrastructure necessary for delivering the LDP strategic sites (annex 1) together with potential 'place-making' and other infrastructure projects by settlement (annex 2).
 - Monmouthshire Infrastructure Plan Addendum November 2015
 This provides an updated indicative list of infrastructure schemes that fall within the Regulation 123 List categories, that are necessary to support

development proposed in the Monmouthshire LDP and which could be funded, wholly or partly, through CIL.

6. SUMMARY: As a result of completing this form, what are the main positive and negative impacts of your proposal, how have they informed/changed the development of the proposal so far and what will you be doing in future?

The positive impact of this proposal is that it raises finance to provide infrastructure to support the implementation of the Monmouthshire LDP and meet the social, economic and environmental objectives of the plan.

Potential negative impacts would only occur if viability of development was adversely affected by CIL and extensive viability testing, monitoring and review is undertaken to ensure that this does not happen.

Future stages of the implementation of CIL will be subject to appropriate consultation and decisions taken on how CIL is spent in particular will be subject to engagement with the local community.

7. Actions. As a result of completing this form are there any further actions you will be undertaking? Please detail them below, if applicable. N/A

What are you going to do	When are you going to do it?	Who is responsible	Progress
0 O			
321			

8. Monitoring: The impacts of this proposal will need to be monitored and reviewed. Please specify the date at which you will evaluate the impact, and where you will report the results of the review.

The impacts of this proposal will be evaluated on:	An annual basis following adoption of CIL. Reports will be made
	to Council, Welsh Government and be publicly available.

This page is intentionally left blank

DC/2013/00601

THE DEVELOPMENT OF THREE DETACHED DWELLINGS ON AN INFILL SITE WITHIN THE SETTLEMENT BOUNDARY OF UNDY

THE ELMS, CHURCH ROAD, UNDY, CALDICOT, NP26 3HH

RECOMMENDATION: APPROVE

Case Officer: Jo Draper Date Registered: 18.10.13

1.0 APPLICATION DETAILS

- 1.1 The application site is situated within the Undy development boundary. It is situated immediately adjacent to a scheduled ancient monument (Medieval Moated site) and within an Archaeologically Sensitive Area. Originally this application proposed four detached dwellings with associated garaging, and this scheme was revised to three detached dwellings. There would be a single access serving all three dwellings, all of which are 4 bedroomed properties and are individually designed with different frontages although there are common features such as fenestration, roof materials and chimneys. Both plot A and plot B have projecting gables to the front; plot A is higher with a narrower footprint than that of plot B. Plot C has a simple symmetrical frontage. Each dwelling would have three car parking spaces and a single detached garage is proposed for Plots A and C with a double garage for Plot B.
- 1.2 The site layout has been designed to maintain the existing building lines within that street frontage. Plot A is set back from the highway, broadly level with the front of the neighbouring terraced row and no 2 Pembroke Court. Plot A faces east with the gable facing the highway, further detailing has been given to this gable with a chimney, coursed stone walling and decorative timber fascia boards being proposed.
- 1.3 The external materials proposed are made up of a slate roof with integrated solar panels on the front elevation of all of the dwellings, the facing materials are a mixture of facing brick, rough limestone and render. The garages would be simple ridged roof designs with facing brick and a slate roof to match the proposed dwellings with painted timber garage doors. The supporting information states that "the houses have been designed to reflect the local character and fit comfortably into this suburban setting... the design ensures that there is minimal impact on neighbouring properties through the careful orientation of the houses to avoid overbearing and overlooking issues."
- 1.4 It is proposed also to create a public highway along the frontage including the section along the substation that will connect with the footpath that serves Pembroke Court.

2.0 RELEVANT PLANNING HISTORY

None

3.0 LOCAL DEVELOPMENT PLAN POLICIES

Strategic Policies

S1 Spatial Distribution of New Housing Provision S17 Place Making and Design

Development Management Policies

EP1: Amenity and Environmental Protection DES1: General Design Considerations Policy H1 Residential Development in Main Towns, Severnside Settlements and Rural Secondary Settlements MV1: Proposed Development and Highway Considerations

4.0 **REPRESENTATIONS**

4.1 <u>Consultations Replies</u>

With the exception of Glamorgan Gwent Archaeological Trust and Monmouthshire County Council Highways all consultation responses relate to the original planning application for four dwellings. The responses given to the original proposal are identified as such. All further responses submitted will be reported as late correspondence.

Magor & Undy Community Council: recommends deferral (this observation relates to the original proposal)

- Concerns expressed regarding access to the development, visibility splay is restricted by a large hedge to the left and the view of oncoming traffic from the bridge is reduced.
- Defer decision until Gwent Wildlife Trust and Natural Resources Wales have been consulted and biodiversity reports are made available.

MCC Biodiversity Officer:

An Extended Phase 1 report undertaken by Just Mammals Ecology (May, 2013) was submitted with this application. I am satisfied that the survey and assessment has been carried out in accordance with Phase 1 guidelines and by a suitably qualified ecologist. The report states that the development site consists of species poor, improved grassland with an area of dense bramble, elder and holly scrub located along the south eastern perimeter. The report concludes that the site is of negligible nature conservation value. In line with the recommendations detailed in section 9 of the Phase 1 report conditions are recommended accordingly.

MCC Highway Officer:

The proposed access road has been designed for suitable shared use which accommodates the safe passing of two way traffic. Visibility splays of 2m x 40m in each direction have been shown at the junction onto Church Road which is in accordance with the requirements as set out in Manual for Streets.

A new footway is proposed within the highway verge along the site frontage affording pedestrian links to the existing footway network in the immediate area.

A revised development proposal has been submitted which now consists of 3 detached dwelling units with external garages and driveway parking for each unit. The access road and proposed junction onto Church Road remains unchanged.

Having considered each individual unit and its associated parking we are satisfied that the revised proposal meets the criteria as set out in the supplementary planning guidance, Monmouthshire Parking Standards 2012 and Domestic Garages 2012. There are no highway grounds to sustain an objection to the proposal subject to relevant conditions being attached.

Glamorgan Gwent Archaeological Trust (GGAT): approve subject to condition requiring a full archaeological evaluation.

The proposed development will require significant archaeological mitigation that is likely to require a substantial investment of time and resources if the application was granted. There is no objection subject to a condition ensuring that a programme of archaeological investigation be implemented prior to construction work. It is envisaged that the programme of archaeological work would take the form of a full excavation of the project area, as well as post excavation processing, analysis and the full reporting of the results. All archaeological structures, features and finds, including any human remains that are discovered will be required to be fully investigated and recorded.

Cadw: Awaiting response to revised plan; any received in the interim will be reported as late correspondence

Dwr Cymru-Welsh Water: No objection subject to relevant conditions being imposed

4.2 <u>Neighbour Notification</u>

There have been 8 representations submitted, all in response to the original scheme for four dwellings, the main points of which are identified below, there have been no representations received in response to the revised scheme for three dwellings.

- Insufficient car parking resulting in cars parked on the road
- Visibility of access point is questioned
- Area contributes towards the lovely countryside view from home restricting view from neighbour's property
- Roman remains on site
- Church Road is subject to flooding
- Lack of community provision in the village
- Devaluation of neighbouring property
- Drainage issues
- Noise intrusion
- Impact upon privacy
- Full scale archaeological investigation is required

4.3 Local Member Representations

Objects to the residential development of the site (response to original scheme)

5.0 EVALUATION

This application is situated within the development boundary of Magor/Undy and therefore is acceptable in principle for residential development subject to detailed planning considerations. These are addressed below:

5.1 Visual Impact

5.1.1 The proposed scheme has been significantly changed during the course of this application to ensure the proposal works with the site constraints. The development is physically constrained by sewerage pipes which run to the front and rear of the site. The development has also been reduced in density to avoid having an overbearing

impact upon neighbouring properties and to retain a more open aspect having regard to any impact upon the scheduled ancient monument to the rear.

5.1.2 The proposed development reflects the density of neighbouring development, although this proposal has a considerable amount of open space to the front, side and rear of the site. The development sits comfortably within the site and coupled with the landscaping provides a layout that is visually acceptable in this setting. In terms of street frontage, while Plot A is positioned so that the gable faces the highway, this reflects the orientation of the neighbouring property at Pembroke Court. This, coupled with the landscaping and proposed detailing to the gable, results in this aspect of the development being visually acceptable.

5.1.3 There is no prevalent house type in the area. Indeed with the exception of the terraced row at The Elms adjacent to the site, the surrounding area is characterised by a mix of modern development that has been constructed over the last 30 years. The proposed house types do not look out of character in this setting and subject to control of external materials to secure a good quality facing brick, stone and slate the proposed design would be visually acceptable. Control regarding boundary materials is proposed through a relevant planning condition to maintain the open plan frontage of Plots B and C, whilst the boundary wall visible to Plot A would be an 800mm high brick wall which will be visually acceptable in this case, subject to approval of a good quality brick. The proposed garages are tucked behind and to the side of the dwellings and are visually acceptable within this setting.

5.1.4 Overall, the proposed development sits very comfortably within the site, and the design and form of the dwellings are appropriate for the character and setting of this area. The proposal would be visually acceptable in this case.

5.2 <u>Neighbour Impact</u>

The revised site layout has been designed to minimise the impact of the 5.2.1 proposal upon the neighbouring properties. The two dwellings that are potentially affected are 3 The Elms and 8 Pembroke Court. Plot A is the closest to the neighbouring terraced property of 3 The Elms with a distance of approximately 13m separating these buildings, the first floor windows that potentially overlook the rear amenity space of this property are bathroom windows and are obscure glazed. A condition retaining this form of glazing can be added to ensure there would be no adverse impact upon the neighbouring property. With regard to any potential overdominating impact on No 8 Pembroke Court that was previously an issue within the original scheme, the proposed dwelling has been moved further from the boundary, and the house type is such that it is narrower and lower with a more horizontal emphasis than the other two dwellings proposed in this scheme. This reduces the potential overbearing impact of the proposed development upon this neighbouring property. There are no other overlooking windows throughout the development. In the light of these revisions, there is not considered to be a significant adverse impact upon the neighbouring dwellings.

5.3 Impact upon the Scheduled Ancient Monument

5.3.1 The site is significantly constrained by archaeology and conditions are recommended that require a full archaeological investigation of the site prior to any development commencing with a considerable amount of work required in the form of post excavation processing, analysis and the full reporting of the results. Moreover, there is still an issue regarding whether this development affects the setting of the

Scheduled Ancient Monument. Cadw have been consulted regarding this proposal and their comments will be reported as Late Correspondence.

5.3.2 In this case the site sits to the south of the scheduled ancient monument and there are glimpsed views across from Church Road to the south-eastern side of the Scheduled Ancient Monument (SAM). However this aspect is dominated by the pumping station and residential development either side of the road frontage. This residential development continues to immediately adjoin the north-western boundary of the SAM. The main aspect of the SAM is from the east of the site which this development does not infringe upon as it is stepped back into the site (contrary to the existing development of Pembroke Court where No 8 encroaches close to the north boundary of the SAM). An open aspect is maintained across the rear of the application site, being gardens to plots B and C.

5.3.3 There is some impact upon the viewpoint from Church Road towards the SAM, but the significance of this impact depends upon the importance of this viewpoint. The characteristics of the SAM mean that it is dominated from either side by existing development, including residential and utility development with an electricity substation sitting in the foreground. Given that a significantly better viewpoint can be achieved from the east of the site (which the current application proposal would not have an impact upon) this proposal is not considered to have a significant impact upon the setting of this SAM.

5.4 Access and Parking

Full details have been submitted with this application showing visibility splays and parking arrangements. MCC Highways are satisfied that the proposal meets all the relevant requirements and have recommended approval subject to highway conditions.

5.5 Response to the Representations of the Community Council

All ecological studies have been available to view. The concern raised in relation to access has been addressed above. There is no requirement to consult Natural Resources Wales or the Gwent Wildlife Trust as the site is not within a flood zone and nor does it have an impact upon a European Protected Species.

5.6 Other Issues Raised

Devaluation of a neighbour's property is not a planning consideration. This application was not of a scale that required financial contributions towards community facilities affordable housing, and so on.

6.0 **RECOMMENDATION:** Approve

Conditions/Reasons

- 1. Time Condition five years in which to commence development.
- 2. Compliance with approved plans
- 3. Details of all external materials to be submitted prior to development commencing on site
- 4. No removal of hedgerows, trees or shrubs shall take place between 1st March and 31st August inclusive, unless a competent ecologist has undertaken a careful, detailed check of vegetation for active birds' nests immediately before the vegetation is cleared and provided written confirmation that no birds will be harmed and/or that there are

appropriate measures in place to protect nesting bird interest on site. Any such written confirmation should be submitted to the local planning authority.

- 5. Prior to the commencement of any works associated with the development hereby approved, a plan showing details of the provision of roosts and a means of access for bats into the new buildings and nesting provision for birds shall be submitted to the local authority for approval. The approved details shall be implemented before the new dwellings hereby approved are first occupied.
- 6. Visibility splays of 2m x 40m in both directions shall be provided. Nothing which may cause an obstruction to visibility shall be placed, erected or grown in the splay area.
- 7. No development shall commence until details of the footway along the site frontage have been submitted to and approved by the Local Planning Authority. The footway shall be provided prior to the dwellings being brought into use.
- 8. Foul water and surface water discharges shall be drained separately from the site
- No surface water shall be allowed to connect, either directly or indirectly to the public sewerage system unless otherwise approved in writing by the Local Planning Authority.
- 10. No development shall take place until the applicant, or their agents or successors in title have secured the implementation of a programme of archaeological work in accordance with a written scheme of investigation which has been submitted by the applicant and approved in writing by the local planning authority.
- 11. Permitted development rights removed for extensions and outbuildings for all three dwellings
- 12. The two windows shown on the first floor south aspect of Plot 1 as being obscure glazed shall remain as such in perpetuity unless written planning consent is obtained from the local planning authority to vary this design
- 13. Thee shall be no boundary wall forward of the front elevation of Plot B and C serving these individual plots unless approved in writing by the Local Planning Authority.

Informatives:

- 1. The applicant shall take appropriate measures to safeguard members of the public using the adjacent carriageway during the course of these works.
- 2. No surface water from the site shall drain onto the County Highway or into the County Highway drainage system.
- 3. Soakaways or septic tanks shall be sited a minimum of 5m from the highway boundary.
- 4. There shall be no interference with, or connection to the existing highway drainage.
- 5. All works in connection with the access and footway along the sites frontage shall be carried out at the applicant's expense and shall not commence without prior consultation with the Highway Authority.

DC/2015/01019

FULL PLANNING PERMISSION FOR THE PROPOSED ERECTION OF A SINGLE DWELLING

LAND ADJACENT TO THE MOUNT, COED Y PAEN, PONTYPOOL

RECOMMENDATION: REFUSE

Case Officer: Kate Bingham Date Registered: 10th September 2015

- 1.0 APPLICATION DETAILS
- 1.1 This application relates to a site that was the subject of two previous planning applications for a new detached dwelling. The first application was refused in 2004 and the subsequent appeal was dismissed in 2005, the Inspector concluding that the development would have a 'damaging effect' at the centre and focal point of the village where the public house and church are 'essential components'. A second application was refused in 2014 and a subsequent appeal also dismissed in 2015 with the Inspector concluding that the 'undeveloped nature of the site provided an attractive and significant contributory feature to the character and appearance of the centre of the village'
- 1.2 In light of the Inspector's decision this latest application proposes a dwelling with revised location and orientation. It is also proposed to retain more of the existing green space to provide a focal point for the village adjacent to the pub. The area will be precluded from built development and excluded from the curtilage of the proposed new dwelling.
- 1.3 The application has been presented to committee because the applicant is related to an Elected Member.

2.0 RELEVANT PLANNING HISTORY

M/9471 – Erection of detached dwelling and garage. Refused 2004. Appeal Dismissed 2005.

M/12487 – Change of Use to Residential Curtilage. Approved 2006.

DC/2014/00291 – New dwelling. Refused 2014. Appeal Dismissed 2015 – a copy of this decision is attached as an Appendix to this report.

3.0 LOCAL DEVELOPMENT PLAN POLICIES

Strategic Policies

- S1 Spatial Distribution of New Housing Provision.
- S13 Landscape, Green Infrastructure and the Natural Environment
- S17 Place Making and Design

Development Management Policies

DES1 – General Design Considerations EP1 – Amenity and Environmental Protection

H3 – Residential Development in Minor Villages

4.0 **REPRESENTATIONS**

4.1 <u>Consultations Replies</u>

4.1.1 Llangybi Fawr Community Council – Recommends refusal and request that application is presented to full planning committee.

This application does not meet the primary objection cited by the Planning inspector in her appeal decision for DC/2014/00291 in para 9 of her decision, that it forms an essential component in identifying the sense of place that clearly marks the heart of this small village. She went on to say "... I consider that the introduction of a dwelling onto the site would destroy one of the primary features of this part of the village and the setting of its historic and key buildings.

It is implied in the Design and Access statement that the residue of the site, outside the curtilage of the proposed dwelling would be sufficient to preserve the "essential component" at the centre of the village, as referred to by the appeal inspector, but, whether or not this is considered to be so, there is no guarantee that this could be preserved. It would remain in the ownership of the present applicant, (apart from the strip providing access to the proposed dwelling), and whilst he may not plan to apply for further development a subsequent owner might have different ideas. A proposal by the present applicant, put forward at the above mentioned appeal, to dedicate a different portion of the site to the village was rejected by the inspector as there was no guarantee that it could be delivered.

With regard to the details of this application, we are also still concerned about the prominent position of the dwelling despite the fact that it has been moved a little further from the road as compared to the previous application. We note that the inspector considered the proposed access on the previous application acceptable in the absence of an assessment by Highways. We would be content to accept a view on the present proposed access, as the plans show a visibility splay that ignores the presence of the high hedge currently bordering the site.

MCC Highways – With reference to the earlier application and the appeal decision, although highway comments were not provided, the Inspector determined that the proposed means of access and parking provision was acceptable.

It is noted however that the proposed means of access on the latest submission, Drawing No. 1202-10 is closer to the Carpenters Arms PH and on the outside bend in the road, it is felt that due to the low numbers of vehicles and the likelihood of conflict, particularly as vehicle speeds will be extremely slow when either accessing or egressing the PH car park or dwelling then the risk of collision is greatly reduced. The proposed access although on the outside of the bend provides for greater visibility to the left as vehicles emerging from the access can view straight down the road to the left. However visibility to the right when emerging from the access appears to be obscured by the existing boundary hedge, although it is noted that this is proposed to be removed to expose the area concerned as open space.

Therefore, although the preference of the highway authority is to retain the proposed access as originally proposed on DC/2014/00291, I would offer no objections to the current proposal subject to the following:

I would request the following informative -

It should be brought to the attention of the applicant that in the event of a new or altered vehicular access being formed, the requirements of Section 184 of the Highways Act 1980 must be acknowledged and satisfied. In this respect the applicant shall apply for permission pursuant to Section 184 of the Highways Act 1980 prior to commencement of access works via MCC Highways.

4.2.1 <u>Neighbour Notification</u>

Four representations received; three object on the following grounds:

- Safety of having a new access so close to a blind junction on a busy narrow lane.
- The village must not lose its only 'village green' which is the heart of the village.
- Site is central focus of village with pub and church.
- Hitherto the Local Planning Authority, Community Council and local residents have been consistent in their opposition to any building or development on this land and we trust that this opposition will continue.
- Proximity of private sewerage treatment plant to neighbouring back garden.
- Loss of natural light to neighbouring property.
- Proposed village green would be much reduced in size as a result of the development and would appear only as a grassy border to the new house.
- Who would own the boundary between the house and village green?

One representation supporting the application for the following reasons;

- Plans for modest attractive cottage are delightful
- Small house that would provide a more affordable dwelling for someone.
- We do not have a village green at present and would secure one for future generations as a result of this application.
- Small in fill developments should be welcomed to ensure that the village continues to thrive.
- The overgrown hedges around the application site have now become an eyesore
- Continued objections are self-destructive to the village of Coed y Paen.

4.2.2 Other Representations

None.

5 EVALUATION

5.1 <u>Principle of Development</u>

Coed y Paen is designated as a minor village under Policy S1 of the Monmouthshire Local Plan. Within minor villages, new residential development will be granted for minor infill of no more than 1 or 2 dwellings resulting from the filling of a small gap between existing dwellings or residential development subject to detailed planning considerations. It is considered that this plot is a small gap between existing dwellings (Garden Cottage and Trees) and the development is therefore acceptable in principle, but needs to be assessed against detailed planning considerations.

5.2 Visual Impact

Notwithstanding the decision to dismiss the latest appeal, Paragraph 9 of the Inspector's decision letter states that '*The proposed dwelling would be of traditional design and I agree with the Council that it would be in keeping with the surrounding development.*' Given that this application comprises a single dwelling of a similar scale, design and appearance (the same architect has produced the plans), then it is considered that the Inspector's conclusions as well as the previous view of the Council remains valid in that the design and scale of the proposed new dwelling is in keeping with the surroundings.

The location of the proposed dwelling has been reconsidered following the previous appeal including paragraph 10 which states that *'the harm arising from the new dwelling would be further emphasised by the site's elevated nature'*. The proposed house has been relocated from the centre of the land under the applicant's control to the north-west in order to set it further back from the road. The proposed eastern elevation will be approximately 11-12 metres from the road at a main vantage point on the corner by the Carpenters Arms. The proposed dwelling would have a ridge height of 6.35 metres which is relatively low for a modern two storey house and in keeping with other traditional buildings in the centre of the proposed new dwelling and the retained open space and existing trees between the proposed dwelling and the neighbouring dwelling to the south (Garden Cottage) would be retained which, together with other existing trees on the neighbouring property, will screen the proposed new dwelling would be viewed against the backdrop of The Mount and Garden Cottage.

An area of space running from the north-eastern corner to the south-eastern corner of the site (shown within a blue edge boundary on the plans) is proposed to be left undeveloped and open so that it can be used by the community with the existing fence, gates and hedge boundary being removed along the entire eastern boundary. This area is between the Carpenters Arms pub car park and the church. At the 2015 appeal, the Inspector also raised concerns over how the use of the open space could be controlled long term and doubted whether the use of a Unilateral Undertaking would meet the relevant tests of national policy. In this case, a condition might be added to any consent preventing any built development on the area that is to be left open. This would not however secure rights of access onto the land, although as existing the entire area is private and fenced off. Ultimately, any condition of this sort would not necessarily prevent the land from being developed under the terms of a fresh planning permission, should one be submitted in the future, or facilitate the land's use as public open space.

While this offer is welcomed, the area proposed as open space would be crossed by the proposed access to the dwelling. As a result the area would have a domestic feeling and even if the area was surfaced using a low impact paving system (that allows grass to grow between the mesh or cells) rather than a traditional hard surface, the domestic access and public green space are not considered to be compatible shared uses. On this basis, the character of the green space at the centre of the village will not be retained. Moreover, the proposed dwelling has been relocated to a part of the site that is relatively elevated and the proposed dwelling would maintain an intrusive effect in relation to the traditional elements of the public house and the church (and associated graveyard) which, together with the open character of the application site, were acknowledged by the Appeal Inspector as forming the core of the village... The Inspector identified that 'the site forms an essential component in identifying the sense of place that clearly makes the heart of this small village.' Thus, the previous reason for refusing the application which formed the basis for the subsequent dismissal of the

appeal is not considered to have been overcome and the application remains contrary to LDP Strategic Policies S13 and S17 and Development Management Policies H3, DES1 and EP1.

5.3 <u>Residential Amenity</u>

A single window serving a landing is the only one proposed on the south-east elevation of the new dwelling meaning that there will be no overlooking of Garden Cottage or The Mount. There are no other neighbouring dwellings within close proximity to the application site.

5.4 Access and Parking

Access to the site is proposed on the north-eastern edge of the site, slightly to the north of the existing access. Two parking spaces are proposed within the curtilage of the dwelling together with a turning area to allow vehicles to enter and leave the site in a forward gear. There are no highway objections to the access as adequate visibility can be provided, provided the beech hedge is removed to the right as one would emerge from the site onto the highway (the hedge is proposed to be removed to open this land up for use as open space). In addition, the Appeal Inspector concluded that there would be sufficient forward visibility in both directions and that the proposal 'would provide a satisfactory means of access and parking and would be acceptable', although it is noted that the currently proposed access has shifted slightly further to the north of the site. It is considered that the proposed development will not adversely affect highway safety.

6.0 **RECOMMENDATION: REFUSE**

Reason for Refusal:

The site is a prominent open space in the centre of the village of Coed-y-Paen and its development for a new dwelling house would have an adverse impact on the rural character of the area, contrary to the Monmouthshire Local Development Plan Strategic Policies S13 (criterion i) and S17 and Development Management Policies H3, DES1 (criteria (b), (c), (e), (g) & (I)) and EP1.

This page is intentionally left blank

The Planning Inspectorate Yr Arolygiaeth Gynllunio

Adeilad y Goron Parc Cathays Caerdydd CF10 3NQ	Crown Buildings Cathays Park Cardiff CF10 3NQ	Ffon/tel: Ffacs/fax: e-bost/e-mail:	029 2082 3889 029 2082 5150 paul.newland@pins.gsi.gov.uk	
Planning Officer Monmouthshire Co	ounty Council	Eich Cyf / Your Ref	DC/2014/00291	
Development Control New Market Hall		Ein Cyf / Our Ref	APP/E6840/A/14/2225629	
Priory Street Monmouth		Dyddiad / Date	16 February 2015	

— Dear Sir/Madam

NP25 3XA

Town and Country Planning Act 1990 Appeal by Mr William Jones Site at The Mount, Coedypaen, Pontypool, NP4 0SY

Amgaeaf benderfyniad yr Arolygydd ar yr apêl uchod. I enclose the Inspector's decision on the above appeal.

Pan fyddwch wedi darllen llythyr y penderfyniad yn llawn, neilltuwch yr amser i lenwi ein holiadur Adborth wedi'r Penderfyniad. Mae'r holiadur ar gael ar-lein yn: Once you have read the decision letter fully, please take the time to complete our Post Decision Feedback questionnaire. The questionnaire is available online at:

https://www.surveymonkey.com/s/PostDecisionQ

Yn Gywir

Yours faithfully

Paul Newland

Paul Newland

Cofrestrfa - Registry



Page 335

pp.

Page 336



Penderfyniad ar yr Apêl

Gwrandawiad a gynhaliwyd ar 13/01/15 Ymweliad â safle a wnaed ar 13/01/15

gan Vicki Hirst BA(Hons) PG Dip TP MA MRTPI

Arolygydd a benodir gan Weinidogion Cymru Dyddiad: 16 Chwefror 2015

Appeal Decision

Hearing held on 13/01/15 Site visit made on 13/01/15

by Vicki Hirst BA(Hons) PG Dip TP MA MRTPI

an Inspector appointed by the Welsh Ministers Date: 16 February 2015

Appeal Ref: APP/E6840/A/14/2225629 Site address: The Mount, Coedypaen, Pontypool, NP4 0SY

The Welsh Ministers have transferred the authority to decide this appeal to me as the appointed Inspector.

- The appeal is made under section 78 of the Town and Country Planning Act 1990 against a refusal to grant planning permission.
- The appeal is made by Mr William Jones against the decision of Monmouthshire County Council.
- The application Ref DC/2014/00291, dated 28 February 2014, was refused by notice dated 3 July 2014.
- The development proposed is the erection of a dwelling on land that previously formed part of the residential curtilage to The Mount.

Decision

The appeal is dismissed.

Procedural Matters

- 2. A unilateral undertaking under the provisions of s106 of the Act was submitted in advance of the hearing by the appellant and provides obligations to dedicate a parcel of land to the north of the appeal site as a village green in accordance with S15(8) of the Commons Act 2006. The undertaking includes obligations to submit an application in conformity with the Commons Registration of Town and Village Greens (Interim Arrangements) Wales Regulations 2007 and an application to declare entitlement to a right of common under Regulation 44 of the Commons (England) Regulations 2008 within certain time frames and to respond expeditiously to any further information required by the County Council to enable it to dedicate the proposed Village Green. At the hearing the originally submitted undertaking was withdrawn as it was not expressly made under the provisions of S106 of the Act. A revised undertaking was presented at the hearing to address this shortcoming and I have had regard to it in making my decision.
- 3. It was confirmed at the hearing that the Council's Local Development Plan had been adopted since the application documentation had been prepared and that the relevant plan against which this appeal should be determined is the Monmouthshire County Council Adopted Local Development Plan 2011-2021 (LDP) that was adopted on 27th February 2014. The parties also agreed that the most up to date relevant national

www.planningportal.gov.uk/planninginspectorate

policy is Planning Policy Wales, Edition 7, July 2014 (PPW) and Technical Advice Note 12, Design, July 2014 and I have taken these into account in my determination.

 A set of fully scaled drawings were provided at the hearing and the main parties confirmed that these comprised the plans that were the subject of the Council's determination.

Main Issue

5. The main issue is the effect of the proposed development on the character and appearance of the area.

Reasons

Character and Appearance

- 6. The appeal site is situated within a central position in the minor village¹ of Coedypaen on an area of land between a newly constructed dwelling to the south west (Garden Cottage), a public house and associated car park to the north (the Carpenters Arms) and the village church to the east. The site occupies a corner plot with the junction of the two rural lanes that traverse through the village situated at its south eastern corner. The site is bordered by a mature beech hedge on much of its western side, a post and rail fence and hedge on its eastern and southern boundaries and a post and rail fence along its northern boundary. The land has a gradual fall in levels from north to south and is elevated above the adjacent highways. An area of land to the north of the site is the subject of the unilateral undertaking referred to above.
- 7. Much representation has been made with regard to the use of the site as public open space over the years. It is evident from the submissions that have been made and from evidence given at the hearing that the land has been used for village events, including barbeques, children's play space and general use for ball games and recreation. However the evidence shows and all parties at the hearing were in agreement that this use has been on an informal basis and that despite attempts to designate the land as a village green, the land has never established a formal status as dedicated public open space, common land or village green.
- 8. Both main parties agreed at the hearing that the site conforms to the definition of an infill site within a minor village as set out in the adopted LDP and as a result the principle of development is acceptable subject to detailed planning considerations.
- 9. The proposed dwelling would be of traditional design and I agree with the Council that it would be in keeping with surrounding development. Nonetheless, the introduction of a building onto the site would fundamentally alter its essential characteristics and the contribution this space makes to the village setting. The relationship of the historic church with its associated graveyard and mature vegetation, the village public house and the open vista of the appeal site combine to identify the core of the village. Whilst this central part of the village is relatively small and views of it are predominantly restricted to its immediate surrounds, the site forms an essential component in identifying the sense of place that clearly marks the heart of this small village. Whilst the design and detailing would be respectful to the traditional form and appearance of the older buildings within the village I consider that the introduction of a dwelling onto the site would destroy one of the primary features of this part of the

www.planningportal.gov.uk/planninginspectorate

¹ As defined in Policy S1, Monmouthshire County Council Adopted Local Development Plan, 2011-2021

village and the setting of its historic and key buildings. The appellant contends that the hedge around the perimeter of the site and marking the boundary to the highway results in the sense of openness being lost and visually segregates the site from the surroundings. I find that the hedge contributes to the rural nature of the village scene and whilst clearly marking the boundary of the appeal site its undeveloped nature behind provides an attractive and significant contributory feature to the character and appearance of the centre of the village.

- 10. The harm arising from the new dwelling would be further emphasised by the site's elevated nature. Whilst the appellant confirmed at the hearing that the dwelling would be set down into the site and the ridge height would be lower than the adjacent property Garden Cottage, it would still be a dominating and imposing building. The eastern side elevation with its gabled end would introduce a tall vertical element facing the highway and village church and on a higher level and which I find overwhelming and unacceptable.
- 11. Reference has been made to an appeal dismissed in 2005 which related to an outline planning application for the erection of a dwelling and garage on a larger site that incorporated the appeal site (reference APP/E6840/A/04/1162155/T). Given that the current site is smaller, that a further dwelling has been built on part of the site, that the previous application was in outline only and the development plan has changed I see little merit in comparing the two decisions. My conclusions are based on the specific circumstances of this case. For the reasons given above, I conclude that the proposed dwelling would have a harmful effect on the character and appearance of the area and would not be in accord with the relevant criteria within the adopted LDP policies S13, S17, H3, DES1 and EP1.

Other Matters

- 12. I have taken into account the obligations that have been put forward in the appellant's unilateral undertaking and which the appellant contends will provide permanent open space for the village which is not currently available and which would comprise a significant difference to the 2005 proposal that included all the land within the curtilage of the proposed dwelling. The Council expressed the view at the hearing that whilst the unilateral undertaking was welcomed it was debatable whether the obligations met the relevant tests of national policy.
- 13. Whilst I can appreciate the desire of the local community to have an area of public open space within the village I also note the majority of views that the offered land is not of sufficient size to provide any useful contribution. I find that in the absence of the loss of any formal provision of open space that there is no justification to require public open space of any size as part of the current proposal as it is not reasonably required in relation to the development or necessary to make it acceptable.
- 14. On this basis I do not consider that the obligations meet national policy as set out in Circular 13/97 and the three statutory tests set out in Regulation 122 of the Community Infrastructure Levy (CIL) Regulations 2010. I also find that the obligations contain no surety that the village green would ever be delivered as the requirement for the dedication falls to the County Council in determining an application under the Commons Act 2006. There is no guarantee that this would gain consent. I therefore accord the unilateral undertaking little weight in reaching my decision and do not consider that it would outweigh the harm arising from the development that I have identified.

www.planningportal.gov.uk/planninginspectorate

- 15. A number of representations have been made by third parties in respect of highway safety. The Council has not provided its Highways Officer's views on the proposal. Nonetheless I was able to view the position of the proposed parking and new access point on my site visit and the relationship of the access with the church which has no dedicated off street parking. I found that whilst the new access would be in close proximity to a bend in the road and the entrance to the Carpenters Arms that due to its emergence on the outside of the bend that there would be sufficient forward visibility in both directions. I am also satisfied that due to the rural nature of the lane within the village and the proximity to a nearby junction that traffic speeds would be relatively low. Whilst there will inevitably be parking on the street when church services are taking place, in view of the small increase in vehicular movements that would arise from a single dwelling and the provision of parking and turning for the proposed dwelling within the site, on the basis of the evidence before me I consider that the proposal would provide a satisfactory means of access and parking and would be acceptable.
- 16. During my site visit I was able to assess the potential effect of the scheme on the living conditions of neighbouring residents, particularly with regard to the overlooking, overshadowing and overbearing effect to Garden Cottage and Spindle Cottage. In relation to Garden Cottage I am satisfied that due to the presence of the mature beech hedge any overlooking would be restricted to a single first floor window serving a landing area on the western elevation and which could be required to be fitted with obscured glass under a condition. I am satisfied that the orientation of the proposed dwelling to the north east of Garden Cottage would not result in an unacceptable loss of light to its occupants and due to the presence of the hedge and the relationship between the dwellings that it would not result in any significant overbearing effect. In respect of Spindle Cottage, I note that this is situated on the opposite side of the road from the proposed dwelling and at a lower level. I consider that the distance between the properties would be such that there would be no unacceptable loss of privacy or light and no unacceptable overbearing effect to the occupants of this property.

Conclusions

17. I have taken into account all other matters raised but none outweigh the harm that I have identified. For this reason I conclude that the appeal should be dismissed.

Vicki Hirst

INSPECTOR

APPEARANCES

FOR THE APPELLANT:

Mr M Roberts	Barton Willmore	
Mr C Parry	Barton Willmore	
Mr L Bowkett	Lyndon Bowkett Designs	
Mr W Jones	Appellant	

FOR THE LOCAL PLANNING AUTHORITY:

Ms K Bingham Planning Officer, Monmouthshire County Council

INTERESTED PERSONS:

Mr G Rogers	Llangybi Fawr Community Council
Mr G Davies	Local Resident – Green Acres

DOCUMENTS SUBMITED AT THE HEARING

- 1. Council's notification letter of appeal arrangements, 12 January 2015
- 2. Signed Copy of S106 Unilateral Undertaking submitted by the appellant
- 3. Set of Scaled Plans Nos 1202-01A, 1202-02, 1202-03, 1202-04

The Planning Inspectorate Yr Arolygiaeth Gynllunio

An Executive Agency in the Welsh Government and the Department for Communities & Local Government

Our Complaints Procedures

Complaints

We try hard to ensure that everyone who uses the appeal system is satisfied with the service they receive from us. Planning appeals often raise strong feelings both for and against and it is inevitable that there will be at least one party who will be disappointed with the outcome of an appeal. This often leads to a complaint, either about the decision itself or the way in which the appeal was handled.

Sometimes complaints arise due to misunderstandings about how the appeal system works. When this happens, we will try to explain things as clearly as possible. Sometimes the appellant, the council or a local resident may have difficulty accepting a decision simply because they disagree with it. Although we cannot re-open an appeal to re-consider its merits or add to what the Inspector has said, we will answer any queries about the decision as fully as we can.

Sometimes a complaint is not one we can deal with (for example, complaints about how the council dealt with another similar application), in which case we will explain why, and suggest who may be able to deal with the complaint instead.

How we investigate complaints

Inspectors have no further direct involvement in the case once their decision is issued and it is the job of our Complaints Officer to investigate complaints about decisions or an Inspector's conduct. We appreciate that many of our customers will not be experts on the planning system and for some, it will be their one and only experience of it. We also realise that your opinions are important and may be strongly held.

All complaints are investigated thoroughly and impartially, and we will reply in clear, straightforward language, avoiding jargon and complicated legal terms. We aim to give you a full reply within four weeks wherever possible.

When investigating a complaint, we may need to ask the Inspector for his or her comments. This helps us to gain as full a picture as possible so that we are better able to decide whether an error has been made. If this is likely to delay our full reply, we will quickly let you know.

What we will do if we have made a mistake

Although we aim to give the best service possible, we know that there will unfortunately be times when things go wrong. If a mistake has been made we will write to you explaining what has happened and offer our apologies. The Inspector concerned will be told that the complaint has been upheld.

We also look to see if lessons can be learned from the mistake, such as whether our procedures can be improved upon. Training may also be given so that similar errors can be avoided in future.

In certain appeals (for example, planning or enforcement appeals) minor slips and errors may be corrected under the terms of the Planning & Compulsory Purchase Act 2004, but we cannot amend or change in any way the substance of an Inspector's decision.



BUDDSODDWR MEWN POBL INVESTOR IN PEOPLE

1984 Martin

Page 342

Taking it further

If you are not satisfied with the way we have dealt with your complaint, you can contact the Public Services Ombudsman for Wales, who can investigate complaints of maladministration against Welsh public bodies. However, the Public Services Ombudsman for Wales cannot change the decision.

Frequently asked questions

"Can the decision be reviewed if a mistake has happened?" – Although we can rectify minor slips in certain cases (such as planning and enforcement appeals), we cannot reconsider the evidence the Inspector took into account or the reasoning in the decision. This can only be done following a successful High Court challenge. The enclosed High Court leaflet explains more about this.

"If you cannot change a decision, what is the point of complaining?" – We are keen to learn from our mistakes and try to make sure they do not happen again. Complaints are therefore one way of helping us improve the appeals system.

"Why did an appeal succeed when local residents were all against it?" – Local views are important but they are likely to be more persuasive if based on planning reasons, rather than a basic like or dislike of the proposal. Inspectors have to make up their own minds whether these views justify refusing planning permission.

"How can Inspectors know about local feeling or issues if they don't live in the area?" – Using Inspectors who do not live locally ensures that they have no personal interest in any local issues or any ties with the council or its policies. However, Inspectors will be aware of local views from the representations people have submitted.

"I wrote to you with my views, why didn't the Inspector mention this?" – Inspectors must give reasons for their decision and take into account all views submitted, but it is not necessary to list every bit of evidence.

"Why did my appeal fail when similar appeals nearby succeeded?" – Although two cases may be similar, there will always be some aspect of a proposal which is unique. Each case must be decided on its own particular merits.

"I've just lost my appeal, is there anything else I can do to get my permission?" – Perhaps you could change some aspect of your proposal to increase its acceptability. For example, if the Inspector thought your extension would look out of place, could it be re-designed to be more in keeping with its surroundings? If so, you can submit a revised application to the council. Talking to their planning officer about this might help you explore your options.

"What can I do if someone is ignoring a planning condition?" – We cannot intervene as it is the council's responsibility to ensure conditions are complied with. They can investigate and have discretionary powers to take action if a condition is being ignored.

Further information

Every year, we publish a Business and Corporate Plan which sets out our plans for the following years, how much work we expect to deal with, and how we plan to meet the targets which Ministers set for us. At the end of each financial year, we publish our Annual Report and Accounts, which reports on our performance against these targets and how we have spent the funds the Government gives us for our work. You can view these and obtain further information by visiting our website (see 'Contacting us'). You can also get booklets which give details about the appeal process by phoning our enquiries number.

Contacting us

The Planning Inspectorate Room 1-004 Cathays Park Cardiff CF10 3NQ

Phone: 0292 082 3866 E-mail: <u>Wales@pins.gsi.gov.uk</u>

Website

www.planningportal.gov.uk

Public Services Ombudsman for Wales 1 Ffordd yr Hen Gae Pencoed CF35 5LJ

Tel 0300 790 0203 (local call rate) Fax 01656 641199 Website: <u>www.ombudsman-wales.org.uk</u> E-mail: <u>ask@ombudsman-wales.org.uk</u> (General enquiries only)

The Planning Inspectorate Yr Arolygiaeth Gynllunio

An Executive Agency in the Welsh Government and the Department for Communities & Local Government

Challenging the Decision in the High Court

Challenging the decision

Appeal decisions are legal documents and, with the exception of very minor slips, we cannot amend or change them once they have been issued. Decisions are therefore final unless successfully challenged, on legal points only, in the High Court. If a challenge is successful, the appeal will be returned to us to be considered again.

Grounds for challenging the decision

A decision cannot be challenged merely because someone disagrees with the Inspector's judgement. For a challenge to be successful, you would have to show that the Inspector misinterpreted the law or, for instance, that the inquiry, hearing, site visit or other appeal procedures were not carried out properly, leading to, say, unfair treatment. If a mistake has been made and the Court considers that this affected the decision and outcome of the appeal, it will return the case to us for re-consideration.

Different appeal types

High Court challenges proceed under different legislation depending on the type of appeal and the period allowed for making a challenge varies accordingly. Some important differences are explained below:

Challenges to planning appeal decisions (including Tree Preservation Order appeals)

These are normally applications under Section 288 of the Town & Country Planning Act 1990 to quash decisions into appeals for planning permission (including enforcement appeals allowed under ground (a)), deemed application decisions or lawful development certificate appeal decisions. For listed building or conservation area consent appeal decisions, challenges are made under Section 63 of the Planning (Listed Buildings and Conservation Areas) Act 1990. **Challenges must be received by the Administrative Court within 42 days (6 weeks) of the date of the decision - this period cannot be extended.**

Challenges to enforcement appeal decisions

Enforcement appeal decisions under all grounds [see our booklet 'Making Your Enforcement Appeal'] can be challenged under Section 289 of the Town & Country Planning Act 1990. Listed building or conservation area consent enforcement appeal decisions can be challenged under Section 65 of the Planning (Listed Buildings and Conservation Areas) Act 1990. To challenge an enforcement decision under Section 289 or Section 65, you must first get the permission of the Court. However, if the Court does not consider that there is an arguable case, it can refuse permission. Applications for permission to make a challenge must be received by the Administrative Court within 28 days of the date of the decision, unless the Court extends this period.

Important Note - This note is intended for guidance only. Because High Court challenges can involve complicated legal proceedings, you may wish to consider taking legal advice from a qualified person such as a solicitor if you intend to proceed or are unsure about any of the guidance in this leaflet. Further information is available from the Administrative Court (see overleaf).



Hazard, Gaynor A.

From:	Newland, Paul <paul.newland@pins.gsi.gov.uk></paul.newland@pins.gsi.gov.uk>	
Sent:	16 February 2015 14:43	
То:	Planning Appeals	
Subject:	Planning Inspectorate: Ref 2225629: The Mount, Coedypaen, NP4 0SY	
Attachments:	Decision Enclosed 2225629 16_02_2015.pdf; 2225629.pdf; Complaints and High Court Challenges Leaflet_2014.pdf	

Following the recent issue of this appeal decision we would welcome your feedback on our administrative process and the Inspector's decision. Replies to the following questions will help us improve our service to all our customers. We may contact you after you have submitted the survey if your opinion of the Inspector's decision, or our administrative process has severely failed to meet the high standards we set ourselves.

Thank you for your assistance.

Ar ôl cyhoeddi'r penderfyniad ar yr apêl hon yn ddiweddar, byddem yn croesawu eich adborth ar ein proses weinyddol a phenderfyniad yr Arolygydd. Bydd ymatebion i'r cwestiynau canlynol yn ein helpu i wella ein gwasanaeth i'n holl gwsmeriaid. Mae'n bosibl y byddwn yn cysylltu â chi ar ôl i chi gyflwyno'r arolwg os yw'ch barn ar benderfyniad yr Arolygydd, neu ar ein proses weinyddol wedi methu'n ddifrifol i fodloni'r safonau uchel rydym wedi'u gosod i ni eu hunain.

Diolch yn fawr am eich cymorth.

Correspondents should note that all communications to or from the Planning Inspectorate may be automatically logged, monitored and/or recorded for lawful purposes.

This email and any files transmitted with it are confidential and intended solely for the use of the individual or entity to whom they are addressed. If you have received this email in error please notify the system manager.

This footnote also confirms that this email message has been scanned by Websense Email Security Gateway for the presence of computer viruses.

www.websense.com

The original of this email was scanned for viruses by the Government Secure Intranet virus scanning service supplied by Vodafone in partnership with Symantec. (CCTM Certificate Number 2009/09/0052.) This email has been certified virus free.

Communications via the GSi may be automatically logged, monitored and/or recorded for legal purposes.

This page is intentionally left blank

DC/2015/01174

CONSTRUCTION OF 12 RETIREMENT APARTMENTS (C3 USE), 5 SUPPORTED LIVING APARTMENTS (C2 USE) AND ASSOCIATED WORKS.

LAND TO THE EAST OF OLD HEREFORD ROAD, ABERGAVENNY

RECOMMENDATION: APPROVE

Case Officer: Kate Bingham Date Registered: 08/10/2015

1.0 APPLICATION DETAILS

- 1.1 This application has been submitted on behalf of Monmouthshire Housing Association (MHA) for the redevelopment of disused garden land located between the rear of existing dwellings on Old Barn Way and Old Hereford Road. It is proposed to construct 12 retirement apartments and 5 supported living apartments. All accommodation would be maintained and run by MHA as affordable housing.
- 1.2 Block one is proposed on the southern part of the site and would be a three storey apartment block designed to house 12 retirement apartments comprising three onebedroom units and nine two-bedroom units. All feature a kitchen, bathroom and lounge/dining space. Block two proposed to the north would be a two storey apartment block designed to house 5 supported living apartments made up of 5 onebedroom units, all including a kitchen, bathroom and lounge/dining area. It is also proposed to provide a communal area on the ground floor together with a spare single bedroom for carers and disabled shower room/WC. The supported living accommodation is to house people with learning disabilities who require a degree of support to live independently.
- 1.3 Access to the proposed development would be from Old Hereford Road via a new junction arrangement. The access point would be central along the boundary of the site focussing all vehicular movement within one location onto the existing highway. The access will extend eastwards serving both blocks. A traffic calming area is located close to the site entrance which is intended to demarcate the site and slow traffic speeds. Pedestrian access would be provided either side of the proposed access and would connect the proposed new dwelling units with the existing footpath along Old Hereford Road. Seventeen car parking spaces are proposed together with a turning area within the site.
- 1.4 The site is within the development boundary of Abergavenny and is not constrained by any flooding, ecological or conservation designations.

2.0 RELEVANT PLANNING HISTORY

None.

3.0 LOCAL DEVELOPMENT PLAN POLICIES

Strategic Policies

- S1 Spatial Distribution of New Housing Provision
- S4 Affordable Housing
- S5 Community and Recreational Facilities

- S12 Efficient resource Use and Flood Risk
- S13 Landscape, Green Infrastructure and the Natural Environment
- S16 Transport
- S17 Place Making and Design

Development Management Policies

H1 – Residential Development within Main Towns

DES1 – General Design Considerations

EP1 – Amenity and Environmental Protection

NE1 – Nature Conservation and Development

GI1 – Green Infrastructure Provision

MV1 – Development and Highway Considerations

4.0 **REPRESENTATIONS**

4.1 Consultations Replies

- 4.1.1 Abergavenny Town Council recommends approval. Recommend installing solar panels at development stage.
- 4.1.2 MCC Highways No objections.

The application was the subject of pre application meetings where the highway concerns were tabled and proposals amended in accordance with the recommendations.

The parking is compliant with the required standards for the type of dwellings proposed and should be conditioned as such should conversion to a different standard of occupation be considered in the future. The visibility and access have been proposed and amended to satisfy highway requirements. We would not be considering this site for future adoption and it is proposed to be retained as a private development.

4.1.3 MCC Biodiversity Officer – No objection subject to conditions (see end of report). An ecological assessment has been undertaken at the site which is considered to be of a sufficient standard: Pure Ecology, Old Hereford Road, Abergavenny, Monmouthshire, Ecological Appraisal and Code for Sustainable Homes Report dated September 2015.

Habitats

The development will result in loss of habitats considered to be of 'site value' including poor semi-improved grassland, scrub, trees and tall ruderal habitats.

Reptiles

A reptile survey of sufficient standard has been undertaken at the site and mitigation established alongside the Park Crescent development. Measures to clear the site shall be secured via a pre-condition for a Reptile Translocation and Management Plan to build upon the outline provided in the submitted ecological appraisal.

Nesting Birds

Habitats on site could be used by nesting birds from the period between March and September. A standard planning condition is recommended to ensure that these habitats are checked before clearance to ensure none are destroyed. As these habitats will be lost in the course of the development, provision for nesting birds are recommended by the submitted report which would be in accordance with LDP policy NE1 and MCC's duty under the Natural Environment and Rural Communities Act

2006 to have regard for Biodiversity. A planning condition is recommended to support this.

Bats

New benefits for bats have been recommended in the CSH element of the ecology assessment. Enhancements for nesting birds are recommended by the submitted report which would be in accordance with LDP policy NE1 and MCC's duty under the Natural Environment and Rural Communities Act 2006 to have regard for Biodiversity. A planning condition is recommended to support this.

There are opportunities to provide habitats that will be beneficial to biodiversity and the residents of the new housing at the site in accordance with the submitted Code for Sustainable Homes.

4.1.4 SEWBREC Search Results – Various species of bat recorded foraging/commuting within the vicinity of the site.

4.2 <u>Neighbour Notification</u>

Three representations received (one on behalf of five separate properties). Object on the following grounds;

- Adverse effect on the residential amenity of existing houses on Old Barn Way by overlooking and the proximity of the proposed buildings.
- Three of the allotments were used until notice was served and so the applicant's statement that there is no demand for the allotments is not accurate. Others were owned by the Local Authority and were not maintained.
- Inappropriate location for accommodation for elderly and disabled people road is busy with traffic and steep for pedestrians.
- Mobility scooters could cause a danger mixing with school children using the pavement.
- Reinstatement of the footpath to the rear of the dwellings on Old Barn Way will reduce their security.
- Insufficient parking provision.
- Vulnerability of existing pensioners living so close to supported accommodation.
- Heart breaking to see the allotments go to waste.

Other issues raised;

- Lack of openness, honesty and transparency from the applicant.
- 4.3 Other Representations

None.

4.4 Local Member Representations

No comments received.

5.0 EVALUATION

5.1 <u>Principle of Development</u>

- 5.1.1 The site is within the development boundary of Abergavenny within which new residential accommodation is acceptable in principle and there is a proven local need for the type of accommodation proposed.
- 5.1.2 Local residents have raised the issue of the application site being allotments. To be considered a 'statutory allotment', the land must have been acquired by the Council for allotment purposes under the power provided under The Allotment Act 1908. In fact the land forms part of a much larger area which was acquired by the Borough of Abergavenny in 1946 and subsequently developed as a housing estate. The land was not therefore acquired for statutory allotments but for housing purposes. The land was later let out under licence to individual property owners in the adjoining houses to extend their garden (amenity) areas. As such, Policies S5 (Community and Recreation Facilities) and CRF3 (Safeguarding Existing Recreational Facilities and Public Open Space) are not relevant in this case.

5.2. Visual Amenity and Landscaping/Green Infrastructure

- 5.2.1 Residential vernacular within the vicinity of the site features two contrasting styles. To the south of the site are a series of mid/late 20th century flats sat alongside similar era bungalows. The flats are predominantly buff brick and are three storey with flat roofs. The bungalows have low pitched roofs and are finished in buff or red brick. To the east of the site on Old Barn Way most properties are early/mid 20th century semi-detached two storey houses. These are largely finished in a pallet of render (various colours and textures) and/or brick (mainly red). Roofs are predominantly mansard or hipped with terracotta or grey coloured roof tiles.
- 5.2.2 On the development site, block one is proposed to be three storey with a pitched roof and will follow the building line set by the existing three storey block of flats to the south. Block two would be two storey and seeks to be visually responsive to the dwellings on Old Barn Way to the east of the site. Both buildings would be finished predominantly with render plus red brick features and concrete roof tiles.
- 5.2.3 The site slopes upwards from west to east and south to north resulting in the ground floor of block two being approximately 3m lower than the ground level of the properties on Old Barn Way. In turn the ground level of block one would be approximately 1.82m lower than that of block two (although its main roof ridge line would be 1.8m higher than block two's). This will help the new buildings assimilate into the existing street scene.
- 5.2.4 The site is screened from the road by an existing hedgerow which has been assessed as having low value and it is therefore proposed to replace this with a new native species hedgerow. Owing to the need for the applicant to receive planning consent prior to receiving funding it is advised that if Members are minded to approve the proposal, the full details of landscaping can be secured via condition.
- 5.2.5 The site as existing is privately owned open space and due to the relatively small scale of the site there are few opportunities for improving green infrastructure in the area. However, a landscaping scheme should ensure that the existing wildlife connectivity provided by the site boundaries are retained or replaced. The reinstatement of the footpath to serve the rear of the dwellings is welcomed in terms of improving pedestrian links.
- 5.2.6 Subject to satisfactory landscaping, especially along the boundary with Old Hereford Road, it is considered that the proposed new apartments will be acceptable in terms of design and scale and will not harm the visual amenity of the area.

5.3 <u>Residential Amenity</u>

- 5.3.1 The two proposed blocks have been designed so that there are no habitable room windows in the east elevations within 21 metres of the boundary that would directly overlook the existing dwellings and gardens on Old Barn Way. Although the elevations still include windows to provide light and architectural interest, these mainly serve landing areas, kitchens and other non-habitable rooms.
- 5.3.2 Given the difference in ground levels referred to in paragraph 5.2.3 above and the siting of the majority of the buildings on the western part of the site, it is not considered that the proposed new blocks will be overly dominant in terms of appearing overbearing when viewed from the existing properties on Old Barn Way. It is not considered that the proposed development will result in a serious loss of residential amenity to neighbouring occupiers.
- 5.3.3 There are no overlooking issues anticipated between the proposed new development and the existing flats to the south of the site as these have a blank northern elevation.

5.4 Access and Parking

- 5.4.1 The proposed access has adequate visibility to ensure highway safety. Parking has been provided at a ratio of one space per dwelling which is meets adopted parking standards. A condition is proposed to ensure that the tenure of the five assisted care units remain as proposed to ensure that the units are not put to another type of use that would be likely to generate more demand for parking.
- 5.4.2 The turning area is to be laid with a permeable surface in line with sustainable development guidelines.

5.5 <u>Biodiversity Considerations</u>

- 5.5.1 The development will inevitably result in loss of habitats considered to be of 'site value' including poor semi-improved grassland, scrub, trees and tall ruderal habitats.
- 5.5.2 A reptile survey of sufficient standard has been undertaken at the site and mitigation for slow worms established alongside another MHA development at Park Crescent development which was recently approved under consent ref DC/2014/01237. Measures to clear the site of slow worms would be secured via a pre-commencement planning condition for a Reptile Translocation and Management Plan to build upon the outline provided in the submitted ecological appraisal. It is proposed to move the slow worm population on the application site to Swan Meadow. A financial contribution towards managing the Swan Meadow site in the longer term has already been secured via the previously approved Park Crescent application.
- 5.5.3 Other habitats on site could be used by nesting birds from the period between March and September. A standard planning condition is recommended to ensure that these habitats are checked before clearance to ensure none are destroyed and provision for nesting birds recommended by the submitted ecological report which should be a condition of any consent that the council are mined to approve. A planning condition is also recommended to support new benefits for bats outlined in the Code for Sustainable Homes Assessment submitted in support of the application.

5.5.3 In light of the above, it is considered that subject to conditions suggested, the proposed development is in accordance with LDP policy NE1 and MCC's duty under the Natural Environment and Rural Communities Act 2006 to have regard for Biodiversity will be met.

5.6 Other Issues Raised

A resident has raised concerns about the security of the residents of Old Barn Way. The footpath that is to be reinstated is accessible as existing although not maintained and it will not be accessible from within the application site when reinstated. As such it is not considered that there will be any increase in use of the footpath by non-residents of Old Barn Way as a result of the development. In terms of the use of Block 2 as supported living accommodation and the security of elderly residents, it should be noted that the future tenants have learning disabilities and are not necessarily a danger to the public and Government policy encourages care in the community of this nature where risks to public safety are low.

6.0 **RECOMMENDATION: APPROVE**

Conditions:

1	This development shall be begun within 5 years from the date of this permission.
2	The development shall be carried out in accordance with the list of approved plans set out in the table below.
3	The accommodation labelled as Block 1 on the plans hereby approved shall be occupied by persons aged 55 and over only.
4	Notwithstanding the provisions of the Town and Country Planning (use classes) Order 1987, the accommodation labelled Block 2 on the plans hereby approved shall be used for purposes under Use Class C2 only.
5	No development shall take place until there has been submitted to and approved in writing by the Local Planning Authority a scheme of landscaping, which shall include indications of all existing trees and hedgerows on the land, and details of any to be retained, together with measures for their protection in the course of the development.
6	All planting, seeding or turfing comprised in the approved details of landscaping shall be carried out in the first planting and seeding season following the occupation of the buildings or the completion of the development, whichever is the sooner, and any trees or plants which within a period of 5 years from the completion of the development die, are removed or become seriously damaged or diseased shall be replaced in the next planting season with others of similar size and species.
7	No development or site/vegetation clearance shall take place until a reptile translocation and management plan has been prepared by a competent ecologist (including a methodology for the capture and translocation of reptiles with details of the receptor site survey, preparation, management and monitoring) to build upon the principles of Pure Ecology, Old Hereford Road, Abergavenny, Monmouthshire, Ecological Appraisal and Code for Sustainable Homes Report dated September 2015. The Reptile Translocation and Management Plan shall submitted for the approval of the Local Planning Authority. The approved measures shall be implemented in full.

8	No removal of hedgerows, trees or shrubs that may be used by breeding birds shall take place between 1st March and 31st August inclusive, unless a competent ecologist has undertaken a careful, detailed check of vegetation for active birds' nests immediately before the vegetation is cleared and provided written confirmation that no birds will be harmed and/or that there are appropriate measures in place to protect nesting bird interest on site. Any such written confirmation should be submitted to the local planning authority.
9	Prior to the commencement of works a scheme detailing the provision of integrated bat roosting and bird nesting provision within the scheme as outlined in the submitted Pure Ecology, Old Hereford Road, Abergavenny, Monmouthshire, Ecological Appraisal and Code for Sustainable Homes Report dated September 2015 shall be submitted to the LPA for written approval. The agreed scheme shall be implemented in full.

Informatives:

Reptiles – Please note that all reptiles are protected by the Wildlife and Countryside Act 1981 (as amended). It is illegal to intentionally kill or injure Adder, Common lizard, Grass snake or Slow-worm. If reptiles are found at any time during clearance or construction, all works should cease and an appropriately experienced ecologist must be contacted This page is intentionally left blank

Agenda Item 7a



Penderfyniad ar yr Apêl	Appeal Decision
Ymweliad â safle a wnaed ar 12/11/15	Site visit made on 12/11/15
gan Melissa Hall BA(Hons) BTP MSc MRTPI	by Melissa Hall BA(Hons) BTP MSc MRTPI
Arolygydd a benodir gan Weinidogion Cymru	an Inspector appointed by the Welsh Ministers
Dyddiad: 06/01/2016	Date: 06/01/2016

Appeal Ref: APP/E6840/A/15/3081138 Site address: Steel Barn, Cwmdowlais Farm, Llanbadoc, Usk, Monmouthshire NP15 1TP

The Welsh Ministers have transferred the authority to decide this appeal to me as the appointed Inspector.

- The appeal is made under section 78 of the Town and Country Planning Act 1990 against a refusal to grant planning permission.
- The appeal is made by Mr L Jones against the decision of Monmouthshire County Council.
- The application Ref DC/2015/00190, dated 13 February 2015, was refused by notice dated 8 April 2015.
- The development proposed is the conversion of existing Dutch barn into holiday let units, garage and gym.

Decision

1. The appeal is dismissed.

Main Issue

2. The main issue is the effect of the proposed conversion upon the character and appearance of the surrounding area in the context of policies imposing a strict control over development in the countryside.

Reasons

- 3. The Dutch barn is a substantial, largely open sided, metal clad structure, which is grouped with four former agricultural stone barns which have been converted to residential use. It has a part metal, part timber frame. In my opinion, its condition could be described as fair.
- 4. It is served off a long, private access drive from Usk Road, some 2 miles outside Usk town centre. Its setting is characterised predominantly by fields in agricultural use, a verdant landscape and sporadic built form.
- 5. The Council has considered the proposal against Policy T2 of the adopted Monmouthshire Local Development Plan 2014 (LDP), which relates to visitor accommodation outside settlements. It states that the provision of permanent serviced or self-catering visitor accommodation will only be permitted if it consists of the re-use and adaptation of existing buildings and the conversion of buildings for such uses complies with the criteria set out in LDP Policy H4.

- 6. Amongst other things, Criterion e) of Policy H4 states that buildings of modern construction and materials such as concrete block work, portal frame buildings clad in metal sheeting or buildings of substandard quality will not be considered favourably for conversion.
- 7. However, LDP Policy T2 also lists exceptions in relation to the provision of visitor accommodation where they involve *inter alia* the conversion of buildings of modern construction and materials provided the buildings are appropriate for residential use, not of substandard quality and / or incongruous appearance and have been used for their intended purpose for a significant period of time.
- 8. I note the appellant's contention that the original barn (not including the lean-to additions) is not of modern construction. To this end, he states that corrugated iron dates from 1829 and the plaque on the barn details the supplier, Crump Alvin Works Gloucester, which ceased trading in 1916. I have also been provided with an extract from an OS Plan, on which the appellant has annotated 'Revision of 1918 with additions in 1949'. This appears to show a building in the same position as that the subject of the appeal, albeit of a narrower, rectangular footprint.
- 9. Whilst part of the building may not therefore be of modern construction, the appellant confirms that the lean-to elements were added in the 1970's. In my view, these elements account for a large proportion of the overall building and cannot be discounted in assessing whether the building represents the conversion of a building of modern construction.
- I accept that the building is not a contemporary agricultural or factory building. However, I do not agree with the appellant that, on the basis of the interpretation of the wording of Criterion b) of Policy T2, 'modern' is limited solely to buildings less than 10 years old. Thus, the barn is not exempt from requiring scrutiny.
- 11. The Council's Supplementary Planning Guidance '*Conversion of Agricultural Buildings Design Guide*' April 2015 (SPG) is helpful in this regard. In my view, it is clear that it is intended to relate primarily to the overarching aim of retaining and preserving traditional agricultural and rural buildings, thereby safeguarding the character and appearance of the countryside. It describes the characteristics of historic farm buildings as inter alia generally made of stone, brick or timber-framing and normally having a slate, stone or pantile roof.
- 12. In this context, and whilst the original barn may date from the early 1900's, the subsequent 1970's additions of steel frame construction, corrugated sheet roof covering and partial concrete block infill, represents a substantial element of modern construction and materials. To this end, it conflicts with the requirements of Criterion e) of LDP Policy H4.
- 13. Be that as it may, I have had regard to the exception provided in Policy T2 for buildings of modern construction, insofar as whether the barn is appropriate for residential use as holiday lets, not of substandard quality and / or incongruous appearance.
- 14. I am of the opinion that consideration of the extent of the works required to facilitate the proposal is necessary in order to assess whether the building is appropriate for residential use. I am not convinced by what I saw at my site visit that the existing structural framework is substantial enough to be capable of conversion to holiday lets, a garage and a gym without major reconstruction and alteration. I have not been provided with a structural survey that confirms otherwise.

http://planninginspectorate.gov.wales/

- 15. I note that the appellant refers to the barn lending itself readily to conversion with no extensive works required and that it is to principally remain in the same form. Reference is made to existing window openings being used; however, the majority of the barn is open sided with elements finished in corrugated sheet with no openings. The corrugated sheeting to the end elevation would be removed as part of the proposal. The lean-to elements would be replaced and reduced in footprint, pitch and height. There is no evidence before me detailing the extent of the external envelope that would be retained. Thus, from my understanding of the submitted drawings, it is primarily the main roof and what remains of its supporting structure that is to be retained.
- 16. The proposal would involve the construction of a new timber frame within the existing footprint, set back to allow the existing structure to remain exposed. The walls would be clad using a composite panel and the metal corrugated sheeting to the lean-to would be replaced with new to match the existing.
- 17. In this context, the works required to facilitate the conversion are extensive. That is, a roof and a wall made of corrugated steel sheet, together with a steel frame, do not constitute a substantial form of construction requiring only minor intervention to accommodate the residential use.
- 18. Hence, for the reasons I have described, the proposal would have a significant and unacceptable effect on the character and appearance of the building and its surroundings, and would conflict with LDP Policies H4 and T2 and with the SPG.
- 19. Turning to the matter of whether the proposal would have a dominating effect on the existing converted barns. Although substantially open to three sides, the large and imposing scale of the Dutch barn can be readily appreciated. The relationship with the existing converted barns, which are in residential use, would not change as a result of the proposal.
- 20. In this context, I do not consider that the proposed conversion of the Dutch barn, or the physical works required to facilitate such a conversion, would have any greater impact on the relationship with the existing dwellings. Thus I do not find that it would have a dominating effect on the group. Whilst I do not find conflict with LDP Policies EP1 or DES1 in this regard, it does not overcome the harm that I have otherwise identified.
- 21. My attention has been drawn to LDP Policy RE3 which relates to agricultural diversification. There is no compelling evidence before me that the proposal is required to make a positive contribution to an existing agricultural enterprise and its diversification.
- 22. In respect of LDP Policy RE6, which relates to the provision of recreation, tourism and leisure facilities in the open countryside, I do not find that it adds anything more to the policies already considered relevant to matters at issue in this appeal.
- 23. The appellant contends that the proposal would be environmentally and financially sound. My attention has also been drawn to Technical Advice Note 6 '*Planning for Sustainable Rural Communities*' which advises that conversions for holiday use can contribute to the rural economy and may reduce pressure to use other houses in the area for holiday use. Although I do not dispute that there may be benefits associated with the proposal, these do not outweigh the harm in the balance of acceptability.

Conclusion

http://planninginspectorate.gov.wales/

24. For the reasons outlined above, and having regard to all matters raised, I conclude that the appeal should be dismissed.

Melissa Hall

INSPECTOR

Agenda Item 7b



Penderfyniad ar yr Apêl

Gwrandawiad a gynhaliwyd ar 20/10/15 Ymweliad â safle a wnaed ar 20/10/15

gan Nicola Gulley MA MRTPI

Arolygydd a benodir gan Weinidogion Cymru Dyddiad: 08/12/15

Appeal Decision

Hearing held on 20/10/15 Site visit made on 20/10/15

by Nicola Gulley MA MRTPI

an Inspector appointed by the Welsh Ministers Date: 08/12/15

Appeal Ref: APP/E6840/A/15/3097749 Site address: Cwm Newydd, Rockfield, Monmouth, Monmouthshire, NP25 5QE

The Welsh Ministers have transferred the authority to decide this appeal to me as the appointed Inspector.

- The appeal is made under section 78 of the Town and Country Planning Act 1990 against a refusal to grant planning permission.
- The appeal is made by D E Jones and Son against the decision of Monmouthshire County Council.
- The application Ref DC/2014/01451, dated 28 November 2014, was refused by notice dated 22 May 2015
- The development proposed is erection of a rural enterprise dwelling.

Decision

1. The appeal is dismissed.

Preliminary Matters

2. I note that the site address on the planning application differs from that on the appeal form. The appellant confirmed at the Hearing that the site address is that contained on the appeal form and I will determine the appeal on this basis.

Main Issue

3. The main issue in this matter is whether the rural enterprise justifies the residential accommodation proposed, having regard to the aims of national and local planning policies and guidance which seek to restrict new development in the countryside.

Reasons

- 4. Local policy in respect of development in the open countryside is contained in Policy LC1 of the Adopted Monmouthshire Local Development Plan (LDP) (2014), Planning Policy Wales (PPW) Edition 7 (2014) and supported by guidance contained in Technical Advice Note 6 (TAN 6): Planning for Sustainable Rural Communities (2010).
- 5. TAN 6 sets out an exception for the development of a second dwelling on established farms that are financially secure and where: there are legally binding arrangements in place to demonstrate that management of the farm business has been transferred (or will be with consent) to a person younger than the original worker; or where there is an existing functional need for an additional 0.5 or more of a full time worker. In the case of succession, TAN 6 requires that proposals demonstrate that the successor

worker is critical to the continued success of the business and that the need cannot be met in any other reasonable way. In addition, where one or more of the exceptions have been met, TAN 6 allows for proposals to be considered favourably provided: the enterprise has been established for at least three years, profitable for at least one of them and both the enterprise and the business need for the job, is financially sound and has a clear prospect of remaining so; that the functional need could not be met by another dwelling or the conversion of an existing building on the land holding; and other normal planning requirements are satisfied.

- 6. The rural enterprise in this case is Cwm Newydd, a sheep and arable farm of approximately 110 hectares run in partnership by the appellants, Mr and Mrs David Jones and their son Mr Michael Jones. The farm holding includes a farmhouse with detached double garage, currently occupied by Mr and Mrs David Jones, and two substantial modern steel framed agricultural buildings.
- 7. Both parties agree that: a secure and legally binding agreement transferring management responsibility for the enterprise from Mr David Jones to Mr Michael Jones is in place; that the identified successor worker, Mr Michael Jones, is critical to the continued success of the enterprise; and that the exception criteria set out in TAN 6 has been met. A copy of the management transfer agreement was presented during the Hearing and because of this, and the other evidence presented, I agree that the proposal meets the requirements of TAN 6. During the Hearing the Council accepted that the proposal met the financial and other normal planning tests set out in TAN 6. On the basis of the written and oral evidence presented and my observations at the site visit, I agree that the enterprise is financially sound and that the access arrangements, siting and design of the proposed enterprise dwelling would be acceptable.
- 8. The Council does not however, consider that sufficient evidence has been presented by the appellant in respect of the other dwelling test, particularly with regard to the potential for the existing farmhouse to meet the needs of the successor worker, and as a consequence does not consider that the requirements of TAN 6 have been met. In turn, the appellants contend that sufficient evidence has been presented to demonstrate that: dwellings for sale within 1 mile of the enterprise are unaffordable; there are no agricultural buildings on the holding suitable for conversion; and the farmhouse is not an asset of the enterprise but privately owned by Mr and Mrs David Jones and is unsuitable for sub-division or extension.
- 9. With regard to the availability of dwellings for sale within the locality, I note that the cost of these properties ranges from between £650,000 and £1,650,000. In light of this and the financial evidence presented by the appellants, I accept that the purchase of a property, even at the lower end of this price range, could not be funded by the enterprise without having an adverse affect on its future financial stability. In terms of the potential for the conversion of an agricultural building to a dwelling, on the basis of the evidence presented, I am satisfied that there is no suitable structure within the Farm complex. In respect of the existing Farmhouse, TAN 6 requires that where there is an existing dwelling, proposals must demonstrate why that dwelling cannot be used to meet the needs of the enterprise for a resident worker. Whilst, I note that the existing Farmhouse is not owned by the rural enterprise, it is nevertheless within the boundary of the holding, occupied by two of the appellants and includes office accommodation for the enterprise. In my opinion, the Farmhouse is functionally part of the rural enterprise and therefore could be occupied, partially or entirely, by the successor worker. I appreciate there are concerns about the size of

the farmhouse and its ability to accommodate the appellants' and their dependants however, based on the Council's evidence at the Hearing and my observations at the site visit it would appear that there is potential for the existing dwelling to be subdivided and, if necessary, further extended to provide accommodation commensurate with the functional need. In addition, whilst I note that there are some issues which would need to be addressed if the dwelling were to be altered, including the position of high voltage cables, the location of a highway drain and the change in levels on site, no evidence has been presented to demonstrate that these issues are insurmountable or that the cost of the work would be of a level that it would adversely affect the future financial stability of the enterprise. As a consequence I do not consider that the proposal has demonstrated that no alternative accommodation is available to meet the needs of the successor worker and as such is contrary to LDP Policy LC1 and national planning policy.

10. Moreover, whilst I acknowledge the willingness of the appellants to accept conditions tying the existing dwelling to the farm holding and restricting the occupancy of the existing and proposed dwellings, I do not consider that these alone would justify the construction of a new development in this location.

Other material considerations

- 11. The appellant has provided details of a scheme in another local authority area which it is suggested is similar to the proposed development. Based on the limited information that has been submitted, it appears that this scheme relates to the unauthorised development of a permanent dwelling on a farm holding and a subsequent application for the construction of a rural enterprise dwelling on the same holding. Whilst there are some similarities, I do not consider that this development directly parallel the circumstances of this appeal. I have in any case, determined the appeal before me on its own merits.
- 12. In reaching my decision I have had regard to all other matters raised in favour of the scheme including the support of the local community for the proposal. However, none of these factors are sufficient to alter my overall conclusions. Whilst I consider that the proposal would meet the provisions for the transfer of management and the financial and other normal planning tests, this does not outweigh my concerns that the other dwelling test has not been met and that the proposal would result in unacceptable development in the countryside.
- 13. For these reasons, I conclude that the appeal should be dismissed.

Nicola Gulley

INSPECTOR

APPEARANCES

FOR THE APPELLANT:	
David Jones	Appellant
Beryl Jones	Appellant
Michael Jones	Appellant
Ieuan Williams Bsc, MA, AIEMA, MBIAC	Appellant's Agent
Liz Heron BSc, B.Arch, RIBA	Architect, Heron Associates

Richard Heron C.Eng, M.I.Struct.E Heron Associates

FOR THE LOCAL PLANNING AUTHORITY:

Jo Draper	Monmouthshire County Council		
Richard Anstis	Agricultural Consultant acting for the Council		

INTERESTED PERSONS:

Sarah Jones	Wife of Appellant		
Stephen .J. Bennett	Local Resident		
Roy Nicholas	Clerk and Proper Officer, Llangattock Vibon Avel Community Council		
Councillor Ruth Edwards	Local Councillor and Chair of Planning Committee		

DOCUMENTS SUBMITTED AT THE HEARING

- 1 Council's letter of notification
- 2 Proposed floor plans, drawing reference 2778/14/04, November 2014
- 3 Management Transfer Agreement
- 4 Photographs of Cwm Newydd showing approximate length of a side extension
- 5 Ordnance Survey Plan showing Cwm Newydd, Rockfields, Monmouthshire

Appeals - List Report

Report Parameters:New Appeals 18th Dec 2015 to 21st Jan 2016

Report Requested By:			
Report Date:	22-Jan-2016 at 12:52		
Sort Sequence:			
Total Properties Found:	1		

		Associated Planning Objects				
Locat Ref	Appeal Site Address	Checked	Updated On	Object	Linked	Unique Reference
DC 20 15/00263	Wharncliffe	Ν	20-Jan-2016			
Ø	10 Abergavenny Road					
ω	Usk					
ဂ	NP15 1SB					

This page is intentionally left blank